## FINAL DRAFT

# ARROYO GRANDE CREEK HABITAT CONSERVATION PLAN (HCP) AND ENVIRONMENTAL ASSESSMENT/INITIAL STUDY (EA/IS) FOR THE PROTECTION OF STEELHEAD AND CALIFORNIA RED-LEGGED FROGS

February 2004 Revised



## STETSON ENGINEERS INC.

San Rafael and West Covina, California Mesa, Arizona

## HANSON ENVIRONMENTAL, INC.

Walnut Creek, California

## IBIS ENVIRONMENTAL SERVICES

San Rafael, California

### **EXECUTIVE SUMMARY**

San Luis Obispo County Flood Control and Water Conservation District Zone 3 (District) operates and maintains Lopez Reservoir, in the Arroyo Grande Creek watershed, for municipal and agricultural water supplies. The Arroyo Grande Creek watershed downstream of Lopez Dam also provides habitat for a variety of fish and wildlife species including southern anadromous steelhead (*Oncorhynchus mykiss*) inhabiting the South-Central California Coast Evolutionary Significant Unit (ESA) and California red-legged frogs (*Rana aurora draytonii*). Both steelhead and red-legged frogs are threatened species under the Federal Endangered Species Act. Operation of the reservoir and associated releases into Arroyo Grande Creek, in addition to other operations and maintenance activities performed by the District associated with the project, affect the quality and availability of habitat for steelhead and red-legged frogs, and may result in direct or indirect incidental take of these protected species.

To comply with the Endangered Species Act, and provide incidental take authorization for steelhead and red-legged frogs resulting from District operations and maintenance activities affecting Arroyo Grande Creek, there is a need for incidental take authorization for covered activities while providing enhanced habitat conditions and protection for both red-legged frogs and southern steelhead.

Section 10(a)(1)(B) of the Endangered Species Act permits a non-federal entity to obtain incidental take authorization for protected species as a result of covered activities through development of a Habitat Conservation Plan (HCP). The District has developed the following HCP, describing commitments and assurances associated with implementation of measures to avoid, minimize, and mitigate impacts of District activities on steelhead and redlegged frogs within Arroyo Grande Creek downstream of Lopez Dam, and to obtain an incidental take permit under the Federal Endangered Species Act for authorized and covered activities. The HCP would also serve as the basis for compliance with the California Endangered Species Act (California Fish and Game Code 2080.1) in the event that either covered species is subsequently listed by the state.

The purpose of the HCP is to authorize the District for incidental take from current and anticipated operations of the Lopez project, while providing protection for steelhead and California red-legged frogs. The HCP documents the technical and scientific basis for the proposed conservation actions, based on the best scientific and commercial data available for Arroyo Grande Creek. Operations, maintenance, habitat improvements, and protective measures identified as part of this HCP will be the sole responsibility of the District.

The HCP boundaries include Arroyo Grande Creek downstream from Lopez Dam to the flood control channel (Fair Oaks Boulevard), a distance of approximately 10 miles. The HCP boundaries extend laterally from the Arroyo Grande Creek channel to encompass riparian land along the creek supporting ecological processes associated with habitat for steelhead and red-legged frogs. The designated HCP boundaries encompass land and facilities owned by the District, as well as lands owned by others. Habitat enhancement or conservation measures within the designated HCP boundaries on lands not owned or managed by the District are not, however, precluded from consideration under this HCP. With the concurrence of willing landowners, the District will secure environmental

easements and access on private lands to develop non-flow habitat improvement projects along the creek corridor.

The District requests authorization for incidental take of steelhead and red-legged frogs within the HCP boundaries associated with the following covered activities:

- Reservoir storage;
- Uncontrolled spills and managed instream flow releases;
- Municipal water treatment and supply, including backwash water disposal and water sampling activities;
- Water releases for irrigated agriculture;
- Rainfall and stream gaging;
- Dam and stream channel by the District in Arroyo Grande Creek; Lopez Dam and Reservoir operations;
- Arroyo Grande stream gage removal and replacement and other habitat enhancement actions implemented as part of this HCP;
- Instream flow releases exceeding flows established by this HCP; and
- Channel and facility maintenance by the District in Arroyo Grande Creek.

The proposed duration of this HCP, and the associated incidental take permit, is 20 years, from 2005 through 2025. The actual initiation date for the HCP will be based on final approval of the plan and authorization of the associated incidental take permit.

Objectives of the HCP are to (1) reduce mortality and enhance habitat for steelhead and red-legged frogs within Arroyo Grande Creek; and (2) promote recovery of steelhead and red-legged frogs. The HCP proposes a conservation strategy, which will:

- Minimize and avoid adverse impacts that would jeopardize the species;
- Provide habitat enhancements to compensate for unavoidable losses; and
- Implement actions to protect covered species and promote their recovery.

#### Specific objectives of the HCP are:

- Follow instream flow schedule in Arroyo Grande Creek, using managed releases from Lopez Reservoir to (1) enhance instream habitat for steelhead;
   (2) reduce or avoid adverse impacts from dewatering steelhead habitat; and
   (3) reduce or avoid adverse impacts of instream flows on red-legged frog habitat;
- Implement habitat improvement and actions to reduce or avoid impacts and enhance habitat conditions to benefit steelhead and/or red-legged frogs;
- Avoid, minimize, and mitigate adverse impacts on covered species, from facility operations and maintenance activities under the direct authority of the District:

- Releases from Lopez Reservoir to Arroyo Grande Creek, varying with interand intra-annual hydrologic conditions, to protect and enhance habitat for various lifestages of steelhead;
- Provide for improvements in steelhead migration;
- Provide opportunities for habitat enhancement for covered species;
- Provide assurances to the District consistent with the USFWS "No Surprises Rule"; and
- Provide incidental take authorization for the District impacts to covered species included as part of this HCP.

To accomplish the goals and objectives outlined above, the HCP evaluated alternative conservation strategies. A proposed (preferred) alternative was selected and is comprised of:

- Releases from Lopez Dam to improve habitat quality and availability for various lifestages of steelhead, including:
  - O Spawning and egg incubation flows between January 1 April 30: release 6 cubic feet per second (cfs) if December 31 reservoir storage is greater than 30,000 AF. If reservoir storage is less than 30,000 AF, but greater than 25,000 AF, release 3 cfs or the average inflow over the previous 14 days, whichever is less. If reservoir storage is less than 25,000 AF, the Technical Committee would be consulted to establish instream flow releases:
  - O Steelhead passage and attraction flows between February 1 through April 30: consecutive five (5) day release of 20 cfs each month if reservoir storage is greater than 30,000 AF. If possible, passage flow releases would coincide with increased streamflow from runoff within the watershed. To the extent that naturally occurring streamflow at Lopez Dam (e.g., reservoir spill) meets the 20 cfs passage criteria, no additional releases would be required from Lopez Reservoir to meet requirements of an individual passage event. Releases from Lopez Reservoir may be required to supplement naturally occurring flows, both in magnitude and duration, to achieve the passage criteria;
  - O Juvenile steelhead rearing flows between May 1 to June 30 and September 1 to December 31: release 3 cfs if April 30 reservoir storage is greater than 30,000 AF. If reservoir storage is less than 30,000 AF, but greater than 25,000 AF, release 3 cfs or a flow equal to average inflow over the previous 14 days, whichever is less. If reservoir storage is less than 25,000 AF, the Technical Committee would be consulted to establish instream flow releases;
  - o Juvenile steelhead rearing flows between July 1 to August 31: release reservoir inflow or 3 cfs, whichever is greater.
- Manage reductions in reservoir releases below 100 cfs in accordance with an established ramping rate schedule;
- Manage increases in reservoir releases, to the extent practical, at a ramping rate not to exceed 10 cfs per hour to protect red-legged frogs;

- Remove the existing Arroyo Grande stream gage, which has been identified as a significant passage impediment, to facilitate steelhead migration;
- Fund the Arroyo Grande HCP Conservation Account with a total contribution over the 20-year duration of the HCP of \$1,000,000. Allocations to the Conservation Account would be \$50,000 per year. Habitat improvement projects funded by the Conservation Account would be recommended by the HCP Technical Committee, representing the USFWS, NOAA Fisheries, California Department of Fish and Game (CDFG), and the District. Funding for habitat enhancement actions provided through the HCP Conservation Account may be augmented with grant funds from state, federal, private, or other sources. Non-flow habitat enhancement projects funded through the Conservation Account may include:
  - o Steelhead spawning gravel augmentation and/or gravel cleaning;
  - o Improvements in fish passage at the low-flow road crossing located within the flood control reach and culverts at the Cecchetti Road crossing;
  - o In-channel habitat improvement projects to improve summer rearing habitat and cover for juvenile steelhead, and steelhead spawning areas;
  - Solicit and secure environmental easements and right-of-way agreements from willing private landowners along the Arroyo Grande Creek to improve channel bank stability and reduce erosion, and for riparian vegetation planting;
  - o Design and construct in-channel backwater areas and/or off-channel ponds to provide shelter, rearing, and breeding habitat for red-legged frogs.
- Develop and implement Best Management Practices (BMPs) for stream maintenance and vegetation control; and
- Develop and implement a public education/awareness program.

Monitoring performance of project elements implemented under this HCP, and overall performance of the HCP in enhancing habitat for steelhead and red-legged frogs, is an integral part of the program. As part of this HCP, the District will commit \$50,000 per year, or equivalent in-kind services, over the 20-year duration of the HCP, for monitoring and performance evaluation in Arroyo Grande Creek. The financial commitment to the monitoring account will support (1) water quality/temperature and hydrologic monitoring in Arroyo Grande Creek; (2) monitoring of species abundance, geographic distribution, habitat use, habitat condition, and sources of mortality to steelhead and red-legged frogs; (3) monitoring of incidental take for covered species; (4) monitoring and performance evaluations for habitat enhancement actions implemented under this HCP; and (5) compilation of monitoring results from other watersheds in the region useful for evaluating the status and trends of covered species. Monitoring performed as part of the HCP will also support an adaptive management decision-making process and provide scientific information for use by the Interagency Technical Committee in identifying priority actions for implementation as part of the HCP, in addition to modifying and refining actions based on the monitoring results and evaluation of performance of the HCP program.

Analysis of the proposed (preferred) alternative shows that these actions would improve the quality and availability of habitat within Arroyo Grande Creek for steelhead and red-legged frogs. These activities would also reduce incidental take to steelhead and red-

legged frogs from operation and maintenance of the Lopez project, and releases to Arroyo Grande Creek. The proposed alternative would, however, contribute to other adverse environmental consequences including reductions in reservoir storage and water surface elevation within Lake Lopez that would (1) impact water supply availability; (2) impact recreation within the lake, including boating, water skiing, and angling; (3) potentially impact spawning success and habitat availability for warm water fish species inhabiting the reservoir. Implementation of the HCP would not result in an increase in water supply availability for municipal or other use (i.e., would not contribute to growth inducement within the region), but would reduce reservoir storage and water supply availability in some years. Construction activity associated with fish passage facility improvements (e.g., removal of the existing stream gage) and installation of non-flow habitat enhancement projects would also result in temporary, localized, increases in turbidity and suspended sediment concentrations. The proposed (preferred) alternative would also increase water rates charged by the District to fund activities identified in the HCP.

Habitat enhancement and protective measures identified within the HCP are within the direct control and authority of the District. The effectiveness and biological benefits resulting from these actions, however, may be influenced or modified by non-District actions that affect habitat conditions for steelhead and red-legged frogs within and along the Arroyo Grande Creek corridor. Activities such as riparian water diversions, changes in land use, accelerated channel erosion, limitations and constraints on access by the District for performing non-flow habitat enhancement actions, and other natural and human-induced changes may all affect the biological success of the proposed HCP program, but are outside the control and authority of the District.

Despite the identified and potential adverse environmental consequences and constraints, it was concluded that the preferred alternative is feasible and can be implemented by the District. It was further concluded that the preferred alternative would provide environmental benefits, enhanced protection, and improvements in habitat quality and availability within Arroyo Grande Creek for steelhead and red-legged frogs. Covered activities by the District, however, would result in potential incidental take of steelhead and/or red-legged frogs, identified in this HCP and addressed through incidental take authorization by USFWS and NOAA Fisheries in compliance with Sections 9 and 10 of the Endangered Species Act.

## TABLE OF CONTENTS

SECTION	PAGE
Executive Summary	ES-1
1.0 Introduction	
1.1 Overview/Background	
1.2 Plan Area - Delineation of HCP Boundaries	
1.3 Prioritization of HCP Actions	
1.4 Species and Activities Covered by Permit	
1.5 Duration of the HCP	
1.6 Organization of the HCP	1-8
2.0 Purpose and Need for Action	2-1
3.0 Description of Affected Environment/Environmental Baseline/Biological Resources	
3.1 Existing Land Use	
3.2 San Luis Obispo Flood Control and Water Conservation District Water Supply	
Storage and Delivery Facilities, Operation and Maintenance	
3.2.1 Storage and Delivery Facilities	
3.2.2 Operations for Flood Control and Water Supply	
3.2.2.1 Flood Control	
3.2.2.2 Municipal Water Supply	
3.2.2.3 Water Releases for Irrigated Agriculture	
3.2.3 Maintenance	
3.3 Surface Water Hydrology	
3.3.1 Historical Streamflow	
3.3.2 Pre-Dam and Post-Dam Hydrology	
3.3.3 Lopez Reservoir Data	
3.3.3.1 Storage	
3.3.3.3 Downstream Release	
3.3.3.4 Spills	
1	
3.3.3.5 Reservoir Evaporation and Precipitation	
3.3.4 Unregulated Flow at Arroyo Grande	
3.3.5 Comparison of Unregulated and Historical Flows for Various Hydrologic	3-17
Conditions	3-20
3.3.5.1 Hydrologic Year Type Classification	
3.3.5.2 Flow Comparison for Wet, Above Average, Below Average and Dry	3-20
Conditions	3-22
3.3.6 Reservoir Operation Model.	

3.3.6.1 Reservoir Inflow	. 3-30
3.3.6.2 Future Urban Water Needs	
3.3.6.3 Instream Flow Releases for Aquatic Habitat	. 3-32
3.3.6.4 Reservoir Net Loss	
3.3.6.5 Spill and Outlet Release	. 3-32
3.3.6.6 Tributary Inflow Below Lopez Dam	. 3-33
3.3.7 Baseline Modeling Condition	
3.3.7.1 Hydrologic Database	. 3-34
3.3.7.2 Physical Constraints	. 3-35
3.3.7.3 Agricultural Uses/Downstream Release	. 3-35
3.3.7.4 Municipal Diversion	. 3-35
3.3.7.5 Fishery Flow Requirements	. 3-35
3.3.7.6 Release Priority and Conjunctive Use	. 3-35
3.3.8 Flow Recession and Ramping Rates	. 3-36
3.4 Air Temperature and Water Quality Monitoring	. 3-37
3.4.1 Air Temperature	. 3-37
3.4.2 Water Temperature	. 3-37
3.4.3 Reservoir Temperature and Dissolved Oxygen	. 3-40
3.4.4 Diel Dissolved Oxygen and Water Quality Monitoring	. 3-40
3.4.5 Other Water Quality Constituents	. 3-42
3.5 Arroyo Grande Creek Streamflow and Habitat Conditions	. 3-43
3.6 Vegetation, Channel Form, and General Land Use	. 3-53
3.6.1 Survey Methods	
3.6.1.1 Review of Existing Information	. 3-54
3.6.1.2 Field Reconnaissance Survey	. 3-54
3.6.1.3 Habitat Mapping	. 3-58
3.6.2 Survey Results	. 3-58
3.6.2.1 Habitat Descriptions by Reach	
Reach 1 (R-1)	
Reach 2 (R-2)	
Reach 3 (R-3)	. 3-60
Reach 4 (R-4)	
Reach 5 (R-5)	
Reach 6 (R-6)	
Reach 7 (R-7)	
Reach 8 (R-8)	
Reach 9 (R-9)	
Reach 10 (R-10)	
3.6.2.2 Rare Plants	
3.7 Wildlife	
3.8 Fish	
3.9 Life History of Steelhead and Red-Legged Frog	
3.9.1 Steelhead (Oncorhynchus mykiss)	
3.9.1.1 Steelhead Ecology	
Migration	. 3-69

Spawning	3-75
Rearing Habitat	3-76
Overwintering Habitat	3-77
3.9.2 California Red-Legged Frog (Rana aurora draytonii)	3-78
3.9.2.1 Status and Distribution	3-78
3.9.2.2 Habitat Requirements and Life History	3-79
3.9.2.3 Foraging Ecology	
3.9.2.4 Dispersal, Use of Upland Habitats, and Activity Patterns	3-80
3.9.2.5 Mortality	
3.9.2.6 California Red-Legged Frog Occurrence and Reproduction in Coastal	
Creeks	3-81
3.9.2.7 Existing Environment by Reach	3-83
Reach 1	
Reach 2	3-83
Reach 3	3-84
Reaches 4 thru 7	
Reach 8	
Reach 9	
Reach 10.	
3.9.2.8 Known Red-Legged Frog Occurrence in Arroyo Grande Creek	
3.9.2.9 Habitat Potential Along Arroyo Grande Creek	
3.9.2.10 Effects of Flow Changes and Flow Regimes on California Red-Legged Fr	
Survival	
Flow Changes	
Flow Regimes - Pre-Dam and Post-Dam	
3.10 Cultural Resources	
3.10.1 Record and Literature Search.	
3.10.2 Native American Heritage Commission Consultation	
3.10.3 Survey Methods and Results	
3.10.4 Ethnographic and Prehistoric Background	
517011 Zumogrupme und 110mstorie Zuenground	5 70
4.0 Alternatives, Including Proposed Action	4-1
4.1 Alternative 1: Proposed (Preferred) Action	
4.1.1 Instream Flow Schedule for Steelhead	
4.1.2 Passage Improvements at Arroyo Grande Gage	
4.1.3 Conservation Account	
4.1.4 Best Management Practices (BMP) for Stream Maintenance and Vegetation	
Control	4-11
4.1.5 Public Education/Awareness	
4.1.6 Priorities and Schedule of Implementation	
4.2 Alternative 2 - Instream Flow	
4.3 Alternative 3 - Non-Flow Physical Actions	
4.3.1 Channel Modification in Upper Reach	
4.3.2 Spawning Gravel Enhancement	
4.3.3 Juvenile Rearing Habitat Enhancement	
7.5.5 Juvenie Rearing Habitat Emianeement	→-1/

4.3.4 Passage Facilities	4-18
4.3.5 Priorities and Implementation Schedule	4-18
4.4 Alternative 4 - Steelhead Hatchery	4-19
4.5 Alternative 5 - Passage Upstream of Lopez Dam	4-19
4.5.1 Fish Ladder	4-20
4.5.2 Trap and Truck	4-20
4.5.3 Priorities and Schedule for Implementation	4-20
4.6 Alternative 6 - Participate in Regional 10(a)(1)(B) Permit	4-21
4.7 Alternative 7 - No Action Alternative	4-22
5.0 Effectiveness and Feasibility, Environmental Consequences, and Incidental Take	
Assessment for HCP Alternatives	
5.1 Alternative 1 - Proposed (preferred) Action	
5.1.1 Effectiveness and Feasibility	
5.1.2 Environmental Consequences	
5.1.3 Incidental Take Assessment	
5.2 Alternative 2 - Instream Flow	
5.3 Alternative 3 - Non-Flow Physical Actions	
5.4 Alternative 4 - Steelhead Hatchery	
5.5 Alternative 5 - Passage Upstream of Lopez Dam	
5.6 Alternative 6 - Participate in Regional 10(a)(1)(B) Permit	
5.7 Alternative 7 - No Action Alternative	5-20
6.0 Habitat Conservation Plan/Measures to Avoid, Minimize and Mitigate for Impacts	
6.1 Implementation of the Five Point Policy	
6.2 Biological Goals and Objectives	
6.3 Adaptive Management and the Technical Committee	
6.3.1 Adaptive Management	
6.3.2 Technical Committee	
6.3.2.1 General Responsibility/Composition	
6.3.2.2 Dispute Resolution	
6.3.2.3 Specific Tasks/Review Process	
6.4 Monitoring and Reports	
6.4.1 Monitoring and Acquisition of Scientific Information	
6.4.2 California Red-Legged Frog Monitoring Program and Adaptive Management	
6.4.3 Reports	
6.5 Permit Duration	
6.6 Public Participation	6-7
7.0. Funding	
7.0 Funding	7 1
7.1 Monitoring Account	7-1
7.2 Conservation Account	7-1 7-1
<ul><li>7.2 Conservation Account</li><li>7.3 Changed Circumstances Account</li></ul>	7-1 7-1 7-2
7.2 Conservation Account	7-1 7-1 7-2

7.6 Insurance Coverage	7-3
7.7 Administration of Accounts by San Luis Obispo County	
• • • •	
8.0 Plan Implementation, Unforeseen Circumstances	8-1
8.1 Plan Implementation - Incidental Take Permit Authorization	
8.2 Unforeseen & Changed Circumstances - Assurances (No Surprises)	8-2
8.2.1 Introduction and Summary	8-2
8.2.2 Non-Triggering Events	8-3
8.2.2.1 Normal Variability	8-3
8.2.3 Changed Circumstances	8-4
8.2.3.1 Triggering Events	8-4
8.2.3.2 Failure to Comply with Operational Procedures or Best Manageme	ent
Practices	8-4
8.2.3.3 Regional Events	8-4
8.2.3.4 Natural Events	8-5
8.2.3.5 Disease/Parasites	
8.2.3.6 Introduced Species/Increased Competition	8-5
8.2.3.7 Sharp and Unexpected Declines or Increases in Populations	
8.2.3.8 Responses	8- <i>6</i>
8.2.4 Unforeseen Circumstances	8-8
8.2.4.1 Definition.	8-8
8.2.4.2 Response	8-8
9.0 Report Preparation and Agency Consultation	9-1
10.0 References.	10-1
APPENDICES	
Appendix A: Arroyo Grande Creek Water Quality and Air and Water Tem	perature
Monitoring	
Appendix B: Implementing Agreement	
Appendix C: County of San Luis Obispo Draft Initial Study Summary -	
Hnytronmental Checklist	

# LIST OF TABLES

Table 3-1	Streamflow Data for Arroyo Grande Creek Basin
Table 3-2	Estimated Inflow to Lopez Reservoir
Table 3-3	Arroyo Grande Creek at Arroyo Grande Historical and Unregulated Monthly Flows
Table 3-4	Hydrologic Year Type Classification for Arroyo Grande Creek Basin
Table 3-5	Hydrologic Year Type Classification for Arroyo Grande Creek Basin
Table 3-6	Existing and Projected Water Demand
Table 3-7	Average 1968-1979 monthly flows for Tar Spring and Arroyo Grande Creeks
Table 3-8	Average 1968-1978 monthly flows for Los Berros and Arroyo Grande Creeks
Table 3-9	Flow Recession Rates
Table 3-10	Summary of Habitat Survey Information, By Reach, for Arroyo Grande Creek
Table 3-11	Summary of Habitat Quality Ratings for Juvenile Steelhead, By Reach, Within Arroyo Grande Creek
Table 3-12	Special Status plants known to occur or with potential to occur in the vicinity of Arroyo Grande Creek HCP Project Area
Table 3-13	Juvenile Steelhead Densities Observed within Arroyo Grande Creek during Electrofishing Surveys Conducted in 1996
Table 3-14	Summary of Archaeological Database Search for Arroyo Grande Creek
Table 4-1	Ramping Rate Schedule
Table 4-2	Ramping Rate Schedule
Table 5-1	Summary of Potential Impacts and Incidental Take to Steelhead and Red-Legged Frogs Associated with Covered Activities

# **LIST OF FIGURES**

Figure 1-1	Arroyo Grande Creek and Lopez Lake
Figure 3-1	Municipal water supply facilities, Arroyo Grande Creek location
Figure 3-2	Stream gauging stations (operating and discontinued) within the Arroyo Grande Creek watershed
Figure 3-3	Historical flow hydrograph at Arroyo Grande Gage (USGS Gage #11141500)
Figure 3-4	Pre-Dam flow variability at Arroyo Grande Gage
Figure 3-5	Post-Dam flow variability at Arroyo Grande Gage
Figure 3-6	Daily maximum flows for pre- and post-dam periods at Arroyo Grande Gage
Figure 3-7	Daily median flows for pre- and post-dam periods at Arroyo Grande Gage
Figure 3-8	Daily minimum flows for pre- and post-dam periods at Arroyo Grande Gage
Figure 3-9	Historical Lopez Reservoir storage (1969 through 1997)
Figure 3-10	Historical diversion from Lopez Reservoir for municipal use
Figure 3-11	Historical downstream release from Lopez Reservoir
Figure 3-12	Monthly average historical and unregulated flows at Arroyo Grande Creek
Figure 3-13	Lopez Reservoir inflow duration curve and flow ranges for defining hydrologic year types
Figure 3-14	Historical and unregulated monthly average flows at Arroyo Grande gage for wet years
Figure 3-15	Historical and unregulated monthly average flows at Arroyo Grande gage for above average years
Figure 3-16	Historical and unregulated monthly average flows at Arroyo Grande gage for below average years

Figure 3-17	Historical and unregulated monthly average flows at Arroyo Grande gage for dry years
Figure 3-18	Air and water temperature monitoring locations within Arroyo Creek
Figure 3-19	Water quality monitoring locations within Arroyo Grande Creek
Figure 3-20	Results of streamflow measurements within Arroyo Grande Creek during September 1996
Figure 3-21	Results of transect measurements comparing channel width during experimental streamflow releases from Lopez Dam, September-October 1999
Figure 3-22	Results of transect measurements comparing average channel depth (feet) during experimental streamflow releases from Lopez Dam, September-October 1999
Figure 3-23	Results of streamflow measurements within Arroyo Grande Creek during October 1999
Figure 3-24	Stream reaches used in summaries of Arroyo Grande Creek fish habitat survey information
Figure 3-25	Wildlife/Vegetation survey reaches
Figure 3-26	Results of the California Natural Diversity Database search for reported species occurrence within 5 and 10 miles of Arroyo Grande Creek
Figure 3-27	Summary of major habitat types, by reach, observed within Arroyo Grande Creek
Figure 3-28	Seasonal distribution of adult steelhead passage opportunities (assuming a flow of 20 cfs or more) under pre- and post-dam hydrologic conditions
Figure 3-29	Duration of adult steelhead passage opportunities (assuming a flow of 20 cfs or more) under pre- and post-dam conditions
Figure 3-30	Percentage of passage opportunities, by month, for adult steelhead passage (assuming a flow of 20 cfs or more) under pre-and post-dam hydrologic conditions
Figure 4-1	Plan view of steelhead habitat enhancement (non-flow) actions designed to improve summer pool habitat and winter spawning glides within Arroyo Grande Creek

Figure 4-2 Cross-section view of steelhead habitat enhancement (non-flow) actions designed to improve summer pool habitat and winter spawning glides within Arroyo Grande Creek Figure 4-3 Priority reach for obtaining environmental easements and habitat enhancement actions for steelhead and red-legged frogs Figure 5-1 Results of reservoir operation model simulation of proposed alternative and baseline conditions Figure 5-2 Comparison of average monthly flow in Arroyo Grande Creek under the proposed alternative and historical flows Figure 5-3 Flow duration exceedence analysis comparing the proposed alternative and historical baseline flows in Arroyo Grande Creek Results of reservoir operation model simulation of the instream flow Alternative 2 Figure 5-4 and baseline conditions

#### 1.0 Introduction

The San Luis Obispo County Flood Control and Water Conservation District Zone 3 (District) operates Lopez Reservoir, in the Arroyo Grande Creek watershed (Figure 1-1), for municipal and agricultural water supplies. Lopez Reservoir provides recreational opportunities including boating, water-skiing, and recreational fishing. The Arroyo Grande Creek watershed provides habitat for fish and wildlife species including anadromous steelhead (*Oncorhynchus mykiss*) and California red-legged frogs (*Rana aurora draytonii*). Both are listed for protection under the Federal Endangered Species Act. Lopez Dam is an impassable barrier to steelhead migration. Steelhead habitat is restricted to the reach of Arroyo Grande Creek from Lopez Dam to the Pacific Ocean (Figure 1-1), a distance of about 13 miles.

Lopez Project operations include:

- Seasonally varying water releases to Arroyo Grande Creek for agricultural water supply;
- Operation of a municipal water treatment plant, including filter backwash water disposal and water sampling activities;
- Operation of the Arroyo Grande Creek stream gaging station; and
- Maintenance activities at Lopez Dam, debris removal and maintenance of channel road crossings, and sediment removal.

These activities under the authority and control of the District affect availability and quality of steelhead and red-legged frog habitat, and may result in direct or indirect incidental take of these protected species. In addition to construction, operation, and maintenance activities by the District, several other factors affect habitat quality and availability in Arroyo Grande Creek.

Section 10(a)(1)(B) of the Endangered Species Act of 1973 authorizes the U.S. Fish and Wildlife Service (USFWS) and National Marine Fisheries Service (NOAA Fisheries) to issue permits for the take of listed species incidental to otherwise lawful activities. An incidental take permit application must be supported by a habitat conservation plan that identifies conservation measures that the permittee agrees to implement for the species to minimize and mitigate the impacts of the permitted incidental take.

The District developed the following Habitat Conservation Plan (HCP) to comply with Section 10(a)(2)(A) of the Endangered Species Act and the Code of Federal Regulations [50 CFR 17.22(b)(1), 17.32(b)(1) and 222.22]. The HCP describes commitments and assurances associated with implementation of measures designed to avoid, minimize, and mitigate impacts of District activities on steelhead and red-legged frogs in Arroyo Grande Creek downstream of Lopez Dam, in order to obtain an incidental take permit under the Federal Endangered Species Act for authorized and covered activities. Operations, maintenance activities, habitat improvements, and protective measures identified for implementation as part of this HCP will be the sole responsibility of the District.

Figure 1-1

This HCP documents the technical and scientific basis for proposed management actions, based on the best scientific and commercial data available for Arroyo Grande Creek. Information from these scientific and technical analyses was used to characterize existing habitat conditions in Arroyo Grande Creek and identify factors affecting habitat quality and availability. The resulting information was then used to identify and evaluate project alternatives. Available information was compiled with the assistance of NOAA Fisheries, USFWS, California Department of Fish and Game (CDFG), and District staff.

In accordance with the guidelines for Habitat Conservation Plans (USFWS and NMFS 1996, and subsequent amendments and revisions), this document has been developed as a joint HCP and Environmental Assessment/Initial Study (EA/IS). The joint HCP and EA/IS, based on the environmental checklist analysis presented in Appendix C, provides the environmental documentation necessary for compliance with the California Environmental Quality Act (CEQA), and National Environmental Policy Act (NEPA). The document complies with provisions of the California and Federal Endangered Species Acts and environmental documentation requirements of NEPA and CEQA. In compliance with the requirements of NEPA and CEQA, Appendix C provides a CEQA environmental checklist and lists the NEPA environmental consequences for the proposed (preferred) alternative. The environmental checklist discusses land use and planning; population, employment, and housing; geology, soils, and seismicity; hydrology and water quality, including agricultural return flows an storm drain returns; biological resources; cultural and historical resources; traffic and transportation; visual quality and esthetics; air quality; noise and vibration; utilities and infrastructure; public services; energy; hazardous materials; recreation; socioeconomic effects; and mandatory findings of significance. The preferred alternative in the HCP is consistent with flood plains and sites in the National Trails and National Inventory of Rivers (Presidential directive, August 2, 1979), the Advisory Council on Historic Preservation (36 CFR800), National Marine Fisheries Service Habitat Conservation Policies, the Environmental and Health Impact on Low-Income and Minority Populations, the American Indian Religious Freedom Act, and the California and Federal Endangered Species Acts. The preferred alternative would have no adverse effects under National Marine Sanctuaries or Coastal Zone Management Plans. The HCP appendix addresses Indian Trust Assets, Environmental Justice, and socioeconomic impact of the proposed (preferred) alternative project. The District is the State Lead Agency for CEQA compliance. The U.S. Fish and Wildlife Service and National Marine Fisheries Service are the Federal Co-Lead Agencies for NEPA compliance.

#### 1.1 OVERVIEW/BACKGROUND

The Arroyo Grande Creek watershed is on the Central California Coast in an arid region with highly variable rainfall, precipitation and stormwater runoff. Anadromous steelhead occur in Arroyo Grande Creek. The watershed also supports permanent agricultural crops (e.g., citrus orchards and wine grapes) and seasonal row crops. The permanent populations of nearby Central Coast communities, including Arroyo Grande, Pismo Beach, Avila Beach, Grover Beach and Oceano, have increased substantially over the past decades, and the area has become a tourist destination. The District completed construction of Lopez Dam in May 1968, to provide a reliable water supply for agricultural and municipal needs. Lopez Reservoir stores stormwater runoff during the winter and early spring, and provides managed releases throughout the year to

meet downstream demand, as well as diversions from the reservoir through a three-mile pipeline to a water treatment plant which provides treated water to the municipalities listed above. Lopez Reservoir operations affect the seasonal timing and magnitude of streamflows in Arroyo Grande Creek and thereby affect habitat quality and availability for steelhead. Modifications to reservoir operations to improve instream flow or habitat conditions for steelhead could adversely affect habitat quality and availability for red-legged frogs that also inhabit the watershed.

Concerns about adverse effects of Lopez Reservoir operations on steelhead resulted in a water right complaint against the District by the California Sportfishing Protection Alliance (CalSPA) in 1994. The water right complaint claims District operation and maintenance of the Lopez Project adversely impacts aquatic habitat in Arroyo Grande Creek. For example, reduced releases from Lopez Reservoir in winter 1996 dewatered part of Arroyo Grande Creek. And, in the winter of 1998-1999, two adult steelhead were found stranded in a dry portion of the creek. To address these fishery issues, the District commissioned investigations of steelhead and redlegged frogs and their habitat in the lower reaches of Arroyo Grande Creek (Alley 1996, 1997). The District initially agreed to maintain an interim minimum release from Lopez Reservoir of 7.7 cfs (5 mgd). Subsequently, after completion of a series of stream studies and discussions with CDFG and NOAA Fisheries, the release rate was adjusted to 6.2 cfs (4 mgd) to protect the steelhead habitat and to support the scientific data collection for this HCP.

During 1999-2000, several studies were performed on the District's behalf to provide information for the HCP. Habitat surveys were conducted as part of an experimental streamflow study to evaluate changes in habitat conditions as a function of streamflow during the juvenile steelhead summer rearing period. Water and air temperatures were monitored along Arroyo Grande Creek downstream of Lopez Reservoir. Water quality surveys documented diel (within a day: daytime vs. night) variation in water quality parameters such as dissolved oxygen concentrations, and concentrations of various chemical constituents. Hydrologic data from the Arroyo Grande gaging station was used to determine streamflow before and after construction of Lopez Dam. Seasonal and interannual (between years) changes in Lopez Reservoir storage, reservoir inflow, and reservoir evaporation losses were determined. A computer simulation model was developed, using a monthly time-step, to evaluate changes in Lopez Reservoir storage under alternative reservoir release schedules to provide steelhead habitat, while meeting downstream agricultural and municipal water supply commitments. Habitat surveys characterized vegetation along the stream corridor and habitat conditions for red-legged frogs.

During 2001-2002, additional field studies were undertaken to evaluate reservoir storage capacity and the potential to adversely affect red-legged frogs or other protected species as a result of fluctuations in the elevation of Lopez Reservoir as a consequence of actions implemented in this HCP. Results of the wildlife and habitat surveys conducted around the periphery of Lopez Reservoir were used to assess and evaluate the potential effects of changes in reservoir storage operations on species and their habitat.

Bathymetric surveys were conducted as part of these investigations to determine changes in reservoir storage capacity that may have resulted from siltation and sediment deposition. Results of the reservoir survey documented a reduction in storage capacity that was subsequently used in the HCP hydrologic modeling to refine estimates of the effects of instream flow releases on reservoir storage and water supply availability. Results of these investigations were used to further analyze and evaluate alternative operational strategies and environmental consequences as part of the development of this HCP.

Information from these investigations, and from previous studies, is the best scientific and commercial data available for use in developing this HCP. Investigation, design and evaluation of factors affecting habitat quality and availability for steelhead and red-legged frogs in Arroyo Grande Creek were facilitated by a Technical Committee (TC) with representation and technical assistance from USFWS, NOAA Fisheries, CDFG, and the District.

Based on information from these surveys and analyses, the District evaluated alternative strategies for habitat protection and enhancement as part of this HCP. Accordingly, the District developed a conservation strategy that includes the following commitments:

- Modifications to operations and maintenance of Lopez Dam involving an instream flow schedule for steelhead and red-legged frogs;
- Removal of the Arroyo Grande streamflow gage that has been identified as a significant passage impediment to steelhead migration; and
- Funding for habitat protection and improvements, such as removal of fish passage impediments; improvements to instream habitat structures for steelhead spawning and juvenile rearing; development of habitat for red-legged frogs; and protection and improvement of wetland and riparian areas along the stream corridor.

In connection with this HCP, the District requests authorization for incidental take of steelhead and red-legged frogs (Section 5) under the Federal Endangered Species Act, and (in the event these species are listed) under the California Endangered Species Act (California Fish and Game Code 2080.1), resulting from activities covered under this HCP. This HCP addresses issues raised by the CalSPA complaint and environmental review requirements of the Lopez Project water rights permit amendment process.

The District is committed to an adaptive management process for identifying and evaluating potential management actions as part of this HCP (Section 6). Management actions will be considered in context with other activities influencing steelhead and red-legged frog populations and their habitat in the Arroyo Grande Creek watershed. As a result of 1) uncertainties associated with future management actions, 2) identification of actions that provide adaptive or synergistic benefit with other habitat enhancement programs, and 3) the availability of State and federal funding allocations to augment the financial commitments in this HCP, the proposed adaptive management process is appropriate for implementing the habitat enhancement elements of this HCP. The HCP provides the necessary framework, and commitment to funding required to identify, implement, and monitor performance of these habitat enhancement actions. State and federal resource agencies will continue to play an active role in working with the District to help ensure that the HCP meets these objectives.

#### 1.2 PLAN AREA - DELINEATION OF HCP BOUNDARIES

The HCP boundaries include Arroyo Grande Creek downstream from Lopez Dam to the flood control channel (Figure 1-1). The HCP boundaries extend laterally from the Arroyo Grande Creek channel to encompass riparian land along the creek (Section 3.6) supporting ecological processes associated with habitat for steelhead and red-legged frogs. The designated HCP boundaries include land and facilities under the ownership and responsibility of the District.

Habitat enhancement or conservation measures within the designated HCP boundaries on lands not owned or managed by the District are not, however, precluded from consideration under this HCP provided that access is granted by the landowners. With the concurrence of landowners, such measures will be considered if the Interagency Technical Committee established by the HCP, believes habitat protection or enhancement in these areas is consistent with avoiding, minimizing, or mitigating adverse impacts identified for habitat improvements funded under the HCP.

#### 1.3 PRIORITIZATION OF HCP ACTIONS

Priorities for management actions under this HCP are as follows. First, modify the instream flow schedule for Arroyo Grande Creek using managed releases from Lopez Reservoir to:

- Enhance instream habitat for various lifestages of steelhead and red-legged frogs;
- Reduce or avoid adverse impacts from stranding or dewatering steelhead habitat;
   and
- Reduce or avoid adverse impacts of instream flow releases on red-legged frog habitat.

Second, implement habitat improvement or other actions to reduce or avoid impacts and enhance environmental conditions to benefit steelhead and/or red-legged frogs, as associated with land and facilities owned and operated by the District within the Arroyo Grande Creek designated HCP boundaries. Third, implement habitat improvements or other actions to reduce or avoid impacts and enhance environmental conditions to benefit steelhead and/or red-legged frogs, as associated with land or facilities within the designated HCP boundaries, which are not owned or managed by the District, with concurrence and approval of willing private landowners and other responsible parties. The HCP includes a proposed education and outreach element to provide information to local landowners and other interested parties on opportunities for enhancing and protecting habitat for sensitive species within the Arroyo Grande Creek watershed. A variety of habitat enhancement measures can be considered under this HCP, but first priority will be given to projects directly benefiting the covered species, and addressing impacts of operations or maintenance activities on Arroyo Grande Creek and the adjacent watershed under the direct authority of the District.

Decisions about future actions funded under this HCP will be evaluated under the Adaptive Management Program (Section 6.2). Consideration will be given to maximizing benefits for covered species within the designated HCP boundaries. Although the HCP commits the District to fund the identified conservation actions, consideration will also be given to opportunities for funding augmentation through State, federal, or other fishery restoration programs.

#### 1.4 Species and Activities Covered by Permit

A wide variety of native fish, wildlife, and plant species inhabit the Arroyo Grande Creek watershed, but species covered by the incidental take permit associated with this HCP are limited to anadromous southern steelhead (*Oncorhynchus mykiss*), and California red-legged frog (*Rana aurora draytonii*). Steelhead and California red-legged frog are listed as threatened species

under the Federal Endangered Species Act. The District requests authorization for incidental take of these two species within the HCP boundaries associated with:

- Reservoir storage;
- Uncontrolled spills and managed instream flow releases;
- Municipal water treatment and supply, including backwash water disposal and water sampling activities;
- Water releases for irrigated agriculture;
- Rainfall and stream gaging;
- Dam and stream channel maintenance by the District in Arroyo Grande Creek.;
- Lopez Dam and Reservoir operations;
- Arroyo Grande stream gage removal and replacement and other habitat enhancement actions implemented as part of this HCP;
- Instream flow releases exceeding flows established by this HCP; and
- Channel and facility maintenance by the District in Arroyo Grande Creek.

Neither steelhead nor California red-legged frogs are currently listed for protection under the California Endangered Species Act. However, these species are identified as species of special concern and may be listed in the future. For this HCP, both steelhead and California red-legged frogs have been identified as covered species, and the District has requested incidental take authorization under the California Endangered Species Act. Incidental take authorization requested under this HCP, and the associated implementation agreement, would provide authorization by appropriate state and federal agencies for incidental take for currently listed steelhead and red-legged frog. The HCP would also provide the conservation framework for authorizing incidental take of future listed species under each agency's respective authority under California or Federal Endangered Species Acts.

#### 1.5 DURATION OF THE HCP

The proposed duration of this HCP and the associated incidental take permit is 20 years from HCP approval which is expected to start in 2005 and last through 2025. The actual initiation of the HCP will be based on final approvals of the plan and authorization of the incidental take permit.

#### 1.6 ORGANIZATION OF THE HCP

The HCP is based on the best scientific and commercial data currently available, in accordance with guidelines in the Endangered Species Habitat Conservation Planning Handbook (USFWS and NMFS 1996). The guidelines allow preparation of a joint HCP and Environmental Assessment/Initial Study to facilitate review and approval of proposed projects. The following document has been prepared as a joint HCP and Environmental Assessment/Initial Study to comply with provisions of NEPA and CEQA.

The purpose and need for the HCP are discussed in Section 2. The HCP describes the affected environment and environmental baseline conditions including existing land-use, Lopez Reservoir storage and operations, and District water delivery facilities. It includes a description of the environmental setting, and selected fish and wildlife resources within the HCP boundaries (Section 3). Alternatives considered in developing the HCP are discussed in Section 4. Section 4 also describes the proposed project and activities covered by the permit. Section 5 discusses environmental consequences and presents a take assessment of Lopez Reservoir and Arroyo Grande Creek operations and maintenance. Conservation strategies and measures in the HCP to avoid, minimize, and mitigate for impacts, adaptive management, monitoring and reporting are discussed in Section 6. Section 7 discusses funding for the HCP. Section 8 describes the implementation plan; including incidental take permit authorization and a process for addressing changed and unforeseen circumstances. Individuals participating or consulted during preparation of this document are presented in Section 9. Literature cited in the HCP is documented in Section 10.

Appendices to the HCP include the results of temperature and water quality monitoring (Appendix A) and the draft Implementation Agreement for the HCP (Appendix B). Appendix C presents the environmental checklist and findings of the Environmental Assessment/Initial Study in compliance with NEPA and CEQA requirements.





FIGURE 1-1 ARROYO GRANDE CREEK AND LOPEZ LAKE

Note: Scale is subject to inaccuracies through distortion in production.

#### 2.0 PURPOSE AND NEED FOR ACTION

Operations of Lopez Reservoir and resulting changes in instream flows downstream in Arroyo Grande Creek have contributed to both beneficial and detrimental effects on instream habitat for steelhead and red-legged frogs. Dam and reservoir operations may result in direct losses of juvenile or adult steelhead from stranding or dewatering redds (incubating steelhead eggs) by flow reductions, and may also affect availability and quality of instream habitat. In addition, facilities owned or managed by the District, such as the Arroyo Grande stream gage, are impediments to steelhead migration.

Lopez Dam was completed in May 1968. Historical flow records from the Arroyo Grande gage for 1940 through 1996 (Section 3) show that, before completion of Lopez Dam (1940-1967), streamflow would sometimes cease. After completion of Lopez Dam (1969-1996), streamflow was generally maintained above 1 cubic foot per second (cfs).

During below average and dry years, streamflow at Arroyo Grande is reduced by reservoir operation and diversion in winter and spring, but augmented by releases from reservoir storage in summer. The flow alteration is most prominent in dry years. During dry years, streamflow at Arroyo Grande would diminish to near zero between June and August if Lopez Dam had not been constructed. With the Lopez Project in place, flow augmentation by releases from reservoir storage allows summer flow to be maintained at a higher and more stable rate than if the dam was not present. On average, total flow augmentation is about 500 acre-feet in a below average year and about 800 acre-feet in a dry year.

Reservoir operations affect spawning gravel recruitment to the lower reaches of Arroyo Grande Creek, and flow regulation affects channel conditions and geomorphic processes influencing habitat diversity and characteristics including sediment deposition and erosion, extent of pools and riffles, and other instream habitat features. Changes in instream flows and other operations and maintenance practices may also affect availability and quality of habitat for California red-legged frogs. Red-legged frogs have been observed within Arroyo Grande Creek downstream of Lopez Reservoir by Alley (1996) within the vicinity of the gravel pit pool, the spillway pool, and downstream of the Ceccheti Road crossing. Essex Environmental conducted surveys in the vicinity of Rodriguez Bridge during January 1998 where a red-legged frog was observed. SAIC conducted surveys in 1999, as part of the Lopez Dam seismic remediation program, in the area downstream of the reservoir, including the spillway pool, outlet works pool and channel, and the abandoned trout farm ponds, however, no red-legged frogs were observed during these surveys. SAIC reported observing two red-legged frogs in October 2000 within the Arroyo Grande Creek channel immediately downstream of the Dam outlet structure while conducting snorkel surveys for juvenile steelhead trout.

Fishery monitoring has shown that adult and juvenile steelhead inhabit the creek. Juvenile steelhead have been observed and/or collected within Arroyo Grande Creek during fishery surveys conducted by Alley (1997), CDFandG (2000), and Hanson Environmental, Inc. (unpublished data). Adult steelhead are also known to have occurred within Arroyo Grande Creek where they were vulnerable to stranding as a result of fluctuations in instream flow levels.

To comply with the Endangered Species Act, and provide incidental take authorization for protected species for impacts resulting from District operations and maintenance activities

affecting Arroyo Grande Creek, there is a need for additional protection of steelhead and California red-legged frogs and incidental take authorization for covered activities.

The purpose of the HCP is to authorize the District for incidental take from current and anticipated operations of the Lopez project, while providing protection for steelhead and California red-legged frogs. Specific objectives of the HCP include:

- Provide releases from Lopez Reservoir to Arroyo Grande Creek, varying with inter- and intra-annual (seasonal and between year) hydrologic conditions, to protect and enhance habitat for various lifestages of steelhead and red-legged frogs;
- Avoid, minimize, and mitigate adverse impacts on covered species, from facility operations and maintenance;
- Provide for improvements in steelhead migration;
- Provide opportunities for habitat protection, maintenance, and enhancement for covered species;
- Provide assurances to the District consistent with the USFWS "No Surprises Rule"; and
- Provide incidental take authorization for the District for impacts to covered species included as part of this HCP.

# 1.0 DESCRIPTION OF AFFECTED ENVIRONMENT/ENVIRONMENTAL BASELINE/BIOLOGICAL RESOURCES

Arroyo Grande Creek is located in the southern portion of San Luis Obispo County (Figure 1-1). Arroyo Grande Creek flows from the coastal range into Lopez Reservoir. Upstream of Lopez Reservoir, the Arroyo Grande Creek watershed is predominantly undeveloped land. In addition to Arroyo Grande Creek, Lopez Reservoir is also fed by several other creeks (e.g., Wittenberg, Vasquez, Little Falls, and Huff's Hole creeks). Land use downstream of Lopez Reservoir is primarily agriculture, rural residences, parks and recreational facilities, and urban development. Arroyo Grande Creek from Lopez Dam downstream to approximately Fair Oaks Boulevard, a distance of 10 miles, has a naturally incised channel. Riparian vegetation along the creek channel varies intermittently from a dense canopy and riparian buffer zone to open areas with little or no riparian canopy. The lower reach of Arroyo Grande Creek, downstream of Fair Oaks Boulevard to the Arroyo Grande creek lagoon, a distance of approximately three miles, has been channelized for flood control protection which is now under the jurisdiction of the Department of Water Resources (DWR). The flood control reach of Arroyo Grande Creek, which is not the responsibility of the District, is not included within the area covered under this HCP

Lopez Dam is an earth-fill dam, constructed in 1967-1968, with a spill crest elevation of 522.6 feet (1986 datum). Lopez Reservoir serves as the primary municipal water supply source for the communities of Arroyo Grande, Grover Beach, Oceano, Pismo Beach, Avila Beach, Avila Service Area, and County Service Area 12. Water from Lopez Reservoir is released directly into Arroyo Grande Creek, as well as bypassed through a pipeline to a terminal reservoir and water treatment plant. Release from the dam through the outlet structure into Arroyo Grande Creek (non-spill events) generally occurs at a rate of 100 cfs or less. By agreement, an average of 2,330 AF of water has been released from the reservoir into Arroyo Grande Creek each year, between April and October, to meet downstream demands for agricultural irrigation supplies.

#### 1.1 EXISTING LAND USE

Terrain near Arroyo Grande Creek varies from hilly to level, ranging in elevation from 522.6 feet at Lopez Dam to sea level where the creek enters the ocean at Pismo Dunes State Preserve. After construction of Lopez Dam, Arroyo Grande Creek has become a semi-perennial creek with riparian woodland corridors dominated by willows and freshwater marsh. Vegetation includes live oak woodland, valley oak savannah, oak forest, coastal sage shrub (primarily coyote bush), and non-native grassland. Patches of cottonwood trees and dense tangles of vine and poison oak line undeveloped sections of Arroyo Grande Creek.

Cultivated fields and open farmland are on either side of Arroyo Grande Creek from Lopez Dam to Huasna Road. Lopez Drive comes close to the creek at Biddle Park, the Filtration Plant and the point where Lopez Drive intersects Huasna Road. From Huasna Road to Strother Park in the town of Arroyo Grande, Arroyo Grande Creek continues through cultivated fields and enters developed residential neighborhoods as it nears Strother Park. Downstream of Strother Park, Arroyo Grande Creek travels through residential neighborhoods and the downtown business section of Arroyo Grande. At the intersection of Highway 101 and Arroyo Grande Creek, the creek passes through cultivated fields and residential neighborhoods until it reaches a channelized section (bounded by levees) beginning about 2.6 miles from the ocean.

Except for the final 2 miles through Pismo Dunes State Preserve, the channelized portion of the creek passes through agriculture land and varies in width from 50-80 feet, with levees approximately 10-12 feet high.

# 1.2 SAN LUIS OBISPO FLOOD CONTROL AND WATER CONSERVATION DISTRICT WATER SUPPLY STORAGE AND DELIVERY FACILITIES, OPERATION AND MAINTENANCE

Activities covered under this HCP involve all activities associated with operation and maintenance of the Lopez Project, including:

- Reservoir storage;
- Uncontrolled spills and managed instream flow releases;
- Municipal water treatment and supply, including backwash water disposal and water sampling activities;
- Water releases for irrigated agriculture;
- Rainfall and stream gaging;
- Dam and stream channel maintenance by the District in Arroyo Grande Creek;
- Lopez Dam and Reservoir operations;
- Arroyo Grande stream gage removal and replacement and other habitat enhancement actions implemented as part of this HCP;
- Instream flow releases exceeding flows established by this HCP; and
- Channel and facility maintenance by the District in Arroyo Grande Creek.

#### 1.2.1 Storage and Delivery Facilities

Lopez Reservoir has 22 miles of shoreline, a full pool surface area of 974 acres, a maximum depth of about 120 feet and a storage capacity of about 49,400 acre-feet (AF) based on results of the 2001 reservoir survey (Stetson, unpublished data). The Lopez Dam outlet structure has seven gates at 15-foot depth intervals, allowing water to be taken from the reservoir at elevations between 415 and 505 feet. The main spillway at Lopez Dam is sized to pass the probable maximum flood. Downstream, the Terminal Reservoir and water treatment plant (used for municipal water supply: Figure 3-1) are above the 100-year floodplain.

Water for Lopez Project municipal use is carried in a 17,000-foot, 20-inch diameter gravity pipeline running along Lopez Drive from Lopez Dam to the Terminal Reservoir adjacent to the Lopez water treatment plant three miles downstream. The line is encased in concrete for 204 feet where it crosses under Arroyo Grande Creek, at an elevation of about 345 feet.

Figure 3-1 (see attachment on WEB site)	

Downstream, the pipeline empties into the Terminal Reservoir and water treatment plant (used for municipal water supply, see Figure 3-1), located above the 100-year flood plain at an elevation of 330 feet. An 18-inch diameter pipe branches off the main 20-inch line at Lopez Drive, at an elevation of about 295 feet. This 18-inch line follows Lopez Drive to the water treatment plant, and can be used to bypass the Terminal Reservoir and deliver water directly to the water treatment plant.

The Terminal Reservoir provides about 34 days of retention time at a maximum water treatment plant flow rate of 6 mgd, although some degradation of water quality is observed within the Terminal Reservoir. This complies with California Health and Safety code requirements for 30 days non-body contact retention time before water from a body contact recreation reservoir (such as Lopez Reservoir) enters a municipal water treatment plant. The Terminal Reservoir has a capacity of about 844 acre-feet, a surface area of about 37 acres, and a maximum depth of about 30 feet. The runoff from 316 acres of the 424-acre Terminal Reservoir watershed is diverted away from the reservoir by an 8 to 10-foot wide diversion channel, but runoff from a 24-acre undeveloped hillside flows into the reservoir. The main water inflows to the Terminal Reservoir are from the inlet line from Lopez Dam. Orcutt Road divides the Terminal Reservoir into two sections connected by culverts under the road. A reach of the Coastal Branch of the State Water Project was constructed along Orcutt Road and adjacent to the northern perimeter of the Terminal Reservoir.

The Terminal Reservoir outlet works have four outlet gates at 6-foot intervals below the full reservoir level. The outlet works are located about 1,500 feet south of the reservoir inlet. Excess runoff into the Terminal Reservoir is passed downstream by a spillway that directs flow into Arroyo Grande Creek.

#### 1.2.2 Operations for Flood Control and Water Supply

#### Flood Control

Lopez Dam is not operated for flood control, and there is no storage reservation for flood control purposes, although the reservoir does provide some incidental flood control benefits. However, the DWR maintained downstream-channelized reach of Arroyo Grande is managed for flood control. This requires levee construction, repair and maintenance, periodic dredging and vegetation removal.

#### **Municipal Water Supply**

The Lopez water treatment plant uses full conventional treatment and free chlorine/chloramine disinfection. The plant is staffed seven days a week. Treated water is discharged to a 2.25-million gallon underground concrete clearwell reservoir, and then fed by gravity into a distribution system with 6- to 33-inch diameter transmission mains delivering water at pressures of 65-130 psi.

#### Water Releases for Irrigated Agriculture

Water is released from Lopez Reservoir into Arroyo Grande Creek to recharge groundwater supplies used for local agricultural irrigation. These releases for agricultural irrigation ground water recharge typically occur between April and October. The rate and volume of releases varies depending on winter rainfall and downstream irrigation demands. Releases from Lopez Reservoir have averaged 2,330 acre-feet annually to recharge groundwater for downstream agricultural use. The rate of releases from Lopez Reservoir into Arroyo Grande Creek to meet agricultural demands varies from approximately 1 to 11 cfs.

#### 1.2.3 Maintenance

As part of the water supply facilities and their operations, the District performs maintenance on the Lopez Dam outlet works and control valves, is responsible for Dam safety inspections that may require short-term modification to reservoir operations and streamflow releases, performs maintenance activities within the Arroyo Grande stream channel, and performs maintenance activity at stream crossings such as debris removal. The frequency and types of maintenance activity vary in response to the conditions occurring within Arroyo Grande Creek and the need for maintenance or repair to maintain reliable operations of the stream channel and associated facilities. These maintenance activities, however, may result in modifications to habitat conditions along the creek, such as short-term reductions in streamflow during outlet work inspections and repair, vegetation removal and control, removal of large woody debris that may obstruct stream crossing that have the potential to adversely affect steelhead and red-legged frogs. These maintenance activities are included as covered activities within this HCP and would be performed in accordance with Best Management Practices (BMPs) to minimize or avoid adverse impacts to steelhead and red-legged frogs, and their habitat.

#### 1.3 SURFACE WATER HYDROLOGY

The hydrologic basis for the Arroyo Grande Creek HCP involves:

- Historical streamflow in Arroyo Grande Creek;
- Pre- and post-dam hydrology;
- Lopez Reservoir data;
- Reservoir inflow;
- Unregulated Arroyo Grande Creek flow;
- Comparison of unregulated and historical flows:
- Classification of hydrologic water year types;
- Comparison of flows for various hydrologic year types; and
- The Lopez Reservoir operation model.

#### 1.3.1 Historical Streamflow

The USGS and the District have operated several streamflow gages in the Arroyo Grande Creek basin (Figure 3-2). Most of the gages were discontinued and only two gages are currently

Figure 3-2 (see attachment on WEB site)		

active. The USGS publishes average daily flows at these gages at the end of each water year (September 30). Table 3-1 summarizes streamflow records in the Arroyo Grande Creek basin, from gage locations shown in Figure 3-2. The Arroyo Grande gage (#11141500: Figure 3-2) has the longest period of record (1940-present) and is particularly important because it covers the periods before and after completion of Lopez Dam.

Gage	Period of Record	USGS Station ID Number
Arroyo Grande above Phoenix Creek	1968-1992 (Discontinued)	11141150
Wittenberg Creek near Arroyo Grande	1968-1975 (Discontinued)	11141160
Lopez Creek near Arroyo Grande	1968-present	11141280
Arroyo Grande near Arroyo Grande	1959-1966 (Discontinued)	11141300
Tar Spring Creek near Arroyo Grande	1968-1979 (Discontinued)	11141400
Arroyo Grande at Arroyo Grande	1940-present <sup>1)</sup>	11141500
Los Berros Creek near Nipomo	1968-1978 (Discontinued)	11141600

Table 1-1 STREAMFLOW DATA FOR ARROYO GRANDE CREEK BASIN

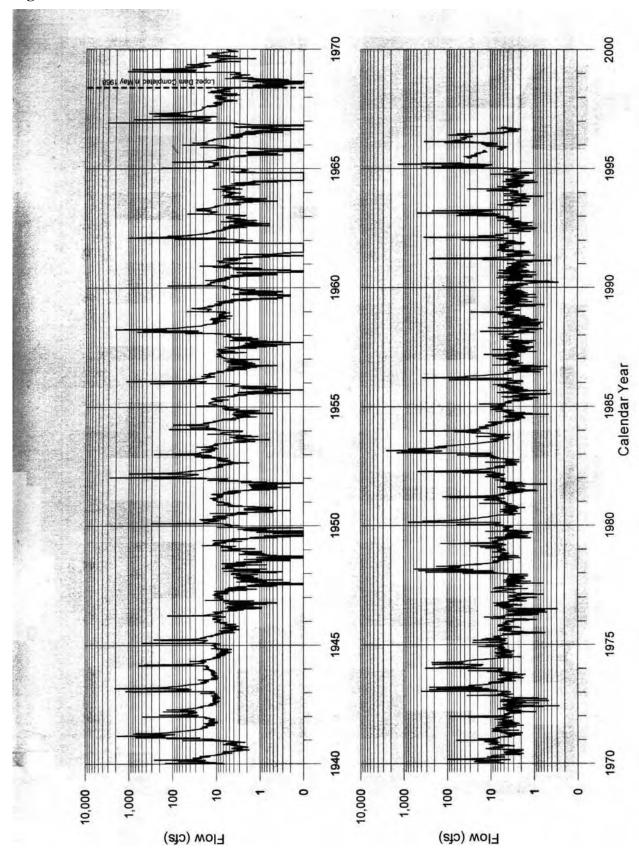
#### 1.3.2 Pre-Dam and Post-Dam Hydrology

Lopez Dam was completed in May 1968. Figure 3-3 shows historical flow at the Arroyo Grande gage for 1940 through 1996. The data show that, before completion of Lopez Dam (1940-1967), streamflow would sometimes cease. After completion of Lopez Dam (1969-1996), streamflow was generally maintained above one cubic foot per second (cfs). Figures 3-4 and 3-5 show flow variability for pre- and post-dam periods. Flow variability is characterized by the spread of maximum, median, and minimum flows for the water year (October 1 through September 30). Minimum streamflow from mid-July to mid-November was often near zero in the pre-dam period, whereas minimum streamflow fluctuated between 0.3 and 3.0 cfs in the post-dam period.

Figures 3-6 through 3-8 show daily maximum, median, and minimum flows for the water year for both pre- and post-dam periods. Maximum and minimum values are the upper and lower limits of the flow variation. The median is the mid-point of the flow distribution. The median is used instead of the mean (average) value because the mean value can be skewed by extreme events. In contrast, the median expresses the central value of the flow distribution undistorted by the magnitude of extreme events. Figure 3-6 shows no significant difference in daily maximum flow during pre- and post-dam periods. Figure 3-7 shows that, after completion of Lopez Dam, median flows are lower between December and June and higher between July and October than in the pre-dam period. This typically occurs downstream from reservoirs, because winter high flows are stored for release in the summer. Figure 3-8 shows that, after completion of Lopez Dam, minimum flows were maintained at a higher and more stable level in summer and fall (June through November) whereas minimum flows prior to the Lopez Project were often zero.

<sup>1)</sup> San Luis Obispo County took over flow measurement and maintenance in 1986.

Figure 3-3



Historical Flow Hydrograph at Arroyo Grande Gage (USGS Gage #11141500) Figure 3-3

Figure 3-4

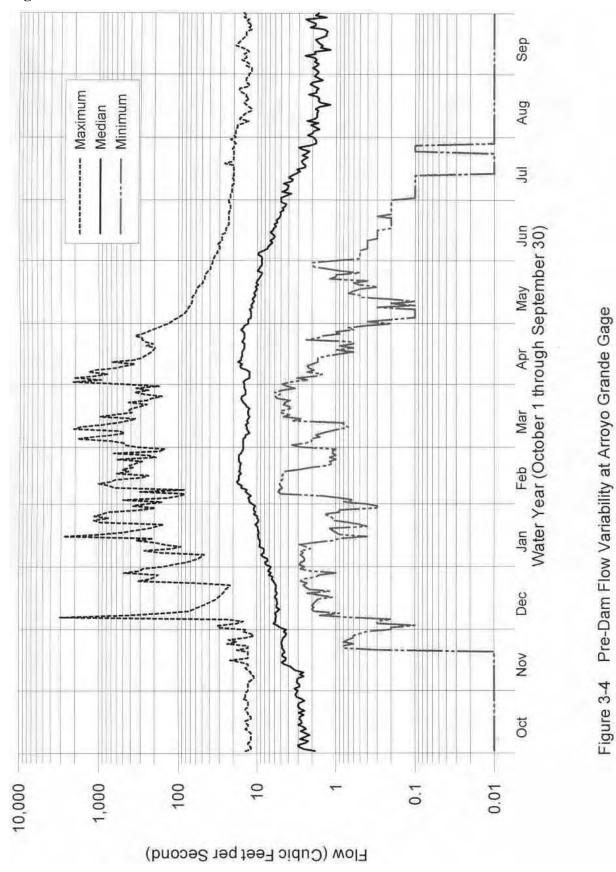


Figure 3-5

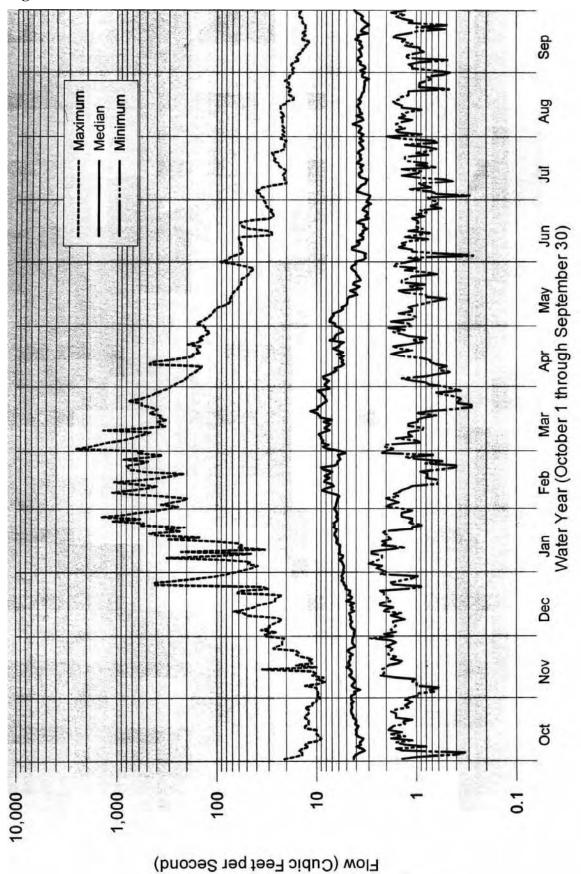


Figure 3-5 Post-Dam Flow Variability at Arroyo Grande Gage

Figure 3-6

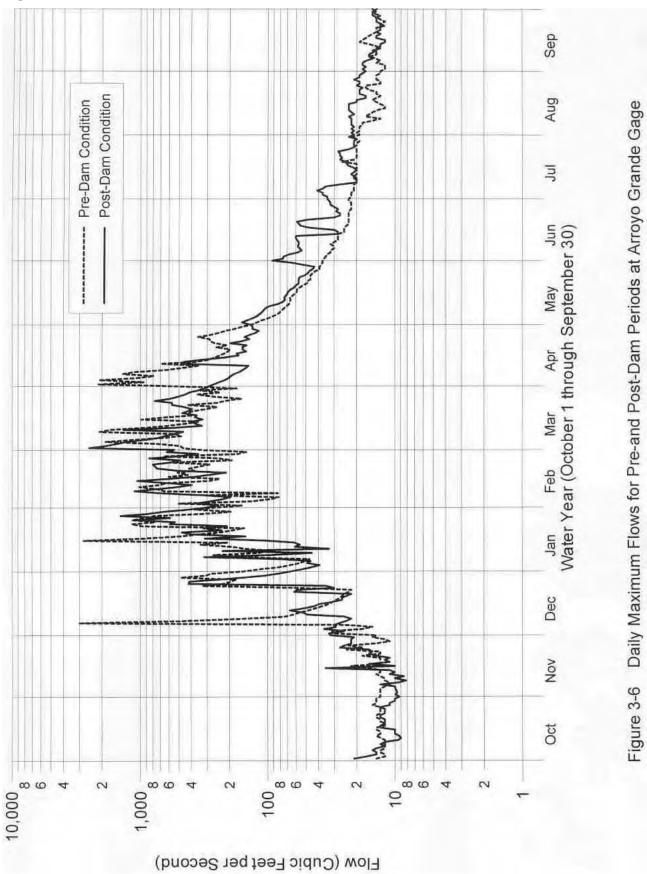
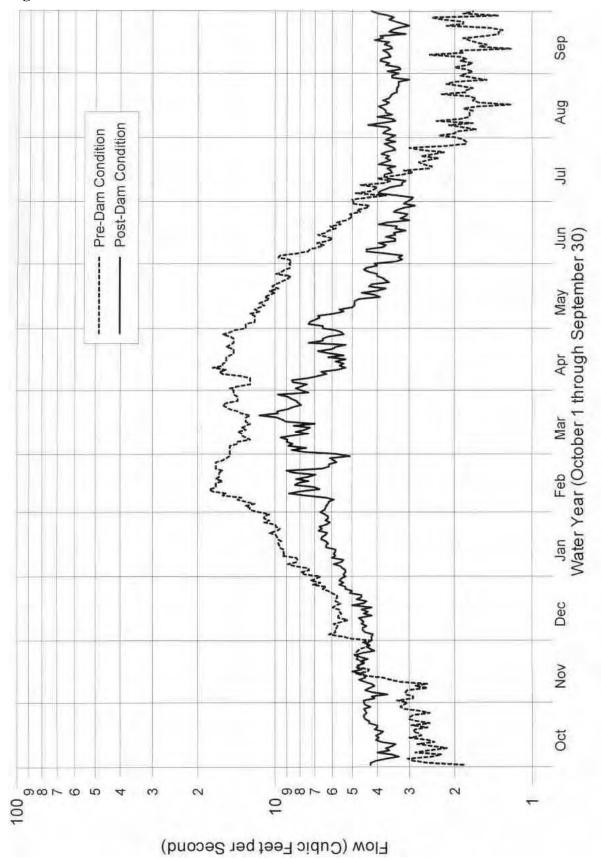
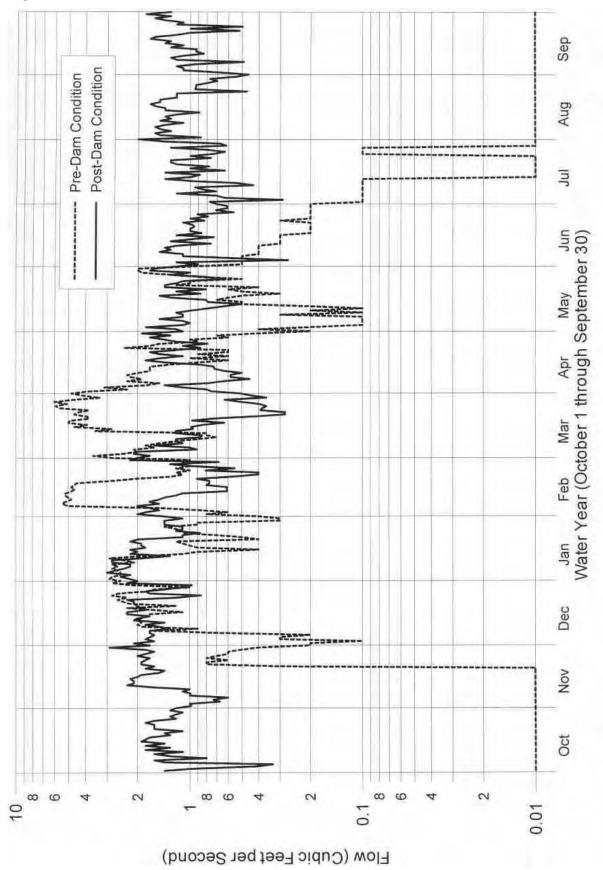


Figure 3-7



Daily Median Flows for Pre-and Post-Dam Periods at Arroyo Grande Gage Figure 3-7

Figure 3-8



Daily Minimum Flows for Pre-and Post-Dam Periods at Arroyo Grande Gage Figure 3-8

All flow comparisons discussed above were between pre- and post-dam periods. This could be misleading if hydrologic conditions during the periods compared are not similar (e.g., if one period were wetter or drier than the other). One way to check for differences in hydrologic conditions in two different periods is to compare historical flows with flows for the same period assuming Lopez Dam is absent. Flows determined by assuming Lopez Dam is absent are called unregulated flows. Analyzing flows in the absence of Lopez Dam eliminates the impact of project operation on streamflow. So, comparing historical and unregulated flows isolates effects of operation of the Lopez Project. Estimates of unregulated flow in Arroyo Grande Creek are discussed below.

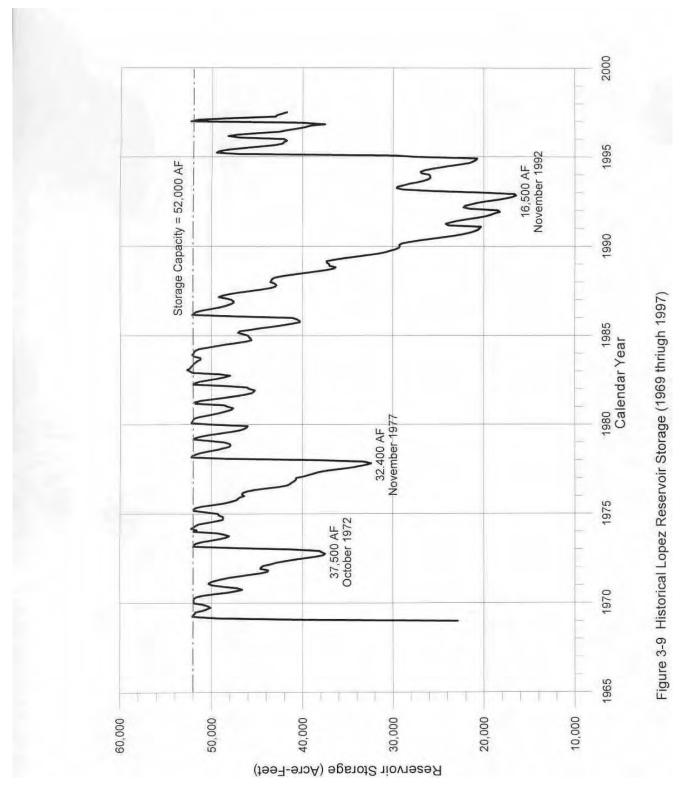
## 1.3.3 Lopez Reservoir Data

Lopez Dam is operated for municipal water supply and downstream irrigation water supply. Water can be withdrawn from various depths within the reservoir to obtain the best quality water for treatment and municipal use. Water can be released from the reservoir directly into Arroyo Grande Creek at rates up to 200 cfs through the 42-inch outlet works bypass, but discharge is usually held at or below 100 cfs to avoid damage to the outlet works. Releases from Lopez Reservoir averaging 2,330 acre-feet of water annually (at rates of about 1-11 cfs) have occurred from April to October to recharge ground water for downstream agricultural use. Historical reservoir operation records, such as reservoir storage, municipal diversion, downstream release, reservoir evaporation loss, and spill were used to calculate inflow to Lopez Reservoir.

# Storage

Based on the 2001 reservoir survey results, the present storage capacity of Lopez Reservoir at the spillway crest is about 49,400 acre-feet. Usable storage is about 47,650 acrefeet, with a dead storage of 1,750 acre-feet. A minimum storage volume of 4,000 AF is currently maintained as required by conditions of a Davis-Grunsky contract between the state and District. Impounded water is used for municipal water supply, ground-water recharge, and instream uses. Average annual inflow to the reservoir is about 16,000 acre-feet. Historical municipal diversion and downstream release for ground-water recharge is about 7,500 acre-feet. Reservoir evaporation loss is about 3,200 acre-feet annually. So, on average, there is sufficient inflow to meet present demand. As a result, in an average hydrologic year, the reservoir can be filled to near its full capacity. During wet periods, the reservoir is likely to be filled to capacity and spill excess water. Reservoir drawdown only occurs in below average and dry periods, when inflow is insufficient to meet all demands. Figure 3-9 shows historical reservoir storage in 1969 through 1997. Over the 28-year period, there were three significant drawdowns, corresponding to three droughts in the Arroyo Grande Creek basin. The first drawdown, in 1970-1972, lowered storage to 37,500 acre-feet. The second drawdown, in 1975-1977, lowered storage to 32,400 acre-feet. The biggest drawdown was in 1986-1992, when seven consecutive below average and dry years reduced reservoir storage to 16,500 acre-feet (about 30 percent of total storage capacity).

Figure 3-9



#### **Municipal Use / Pipeline Diversion**

Water for municipal use is diverted through the reservoir outlet and a pipeline to Lopez Terminal Reservoir about three miles downstream. Figure 3-10 shows pipeline diversions for 1969 through 1996. Diversions started at about 1,860 acre-feet/year in 1969. They steadily increased to a maximum of 6,340 acre-feet in 1984. Average annual diversion in 1969 through 1996 was about 4,630 acre-feet.

#### **Downstream Release**

Water is released from the reservoir to recharge ground water for irrigated agriculture. The release from Lopez Reservoir is normally made between April and October (SAIC, 1998). Figure 3-11 shows annual downstream releases for 1969 through 1996. Average annual downstream release is about 2,330 acre-feet. Additional water was released in 1995 and 1996 to comply with dam safety requirements. Construction for seismic remediation at Lopez Dam has been completed and the storage restriction has been lifted.

#### **Spills**

Spills occur when the reservoir level reaches the spillway crest. Normally, spills only occur between January and May in wet and above average years. Historically, there have been about 10 spills greater than 1,000 acre-feet. The largest spill (79,100 acre-feet) was in 1983 (January through March 1983).

#### **Reservoir Evaporation and Precipitation**

The large water surface behind Lopez Dam increases water loss to evaporation compared to evaporation loss from a stream. Precipitation on the reservoir surface contributes to reservoir storage. Reservoir evaporation loss is estimated from pan measurements, and evaporation/precipitation measurements are made by the District near Lopez Reservoir. Reservoir evaporation loss was estimated by multiplying pan evaporation measurements (in inches) and reservoir surface area, adjusted by a pan coefficient of 0.7 to account for the difference in water surface between the reservoir and the evaporation pan. The water contribution from precipitation on the reservoir was estimated by multiplying measured precipitation by reservoir surface area.

#### Reservoir Inflow

Streamflow in Arroyo Grande Creek at Lopez Dam represents the available water supply from the watershed above Lopez Dam. It is the limiting factor for any water management plan.

Figure 3-10

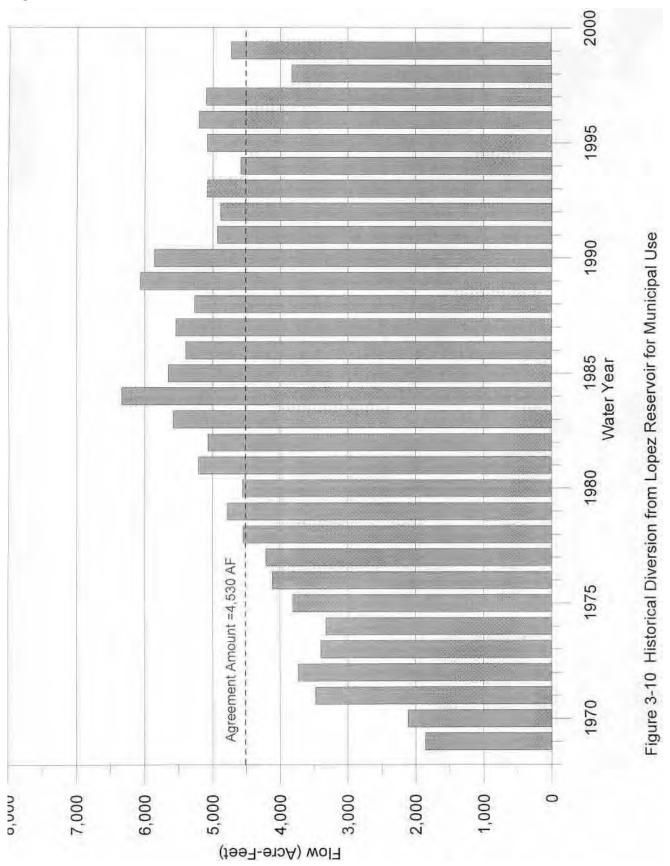
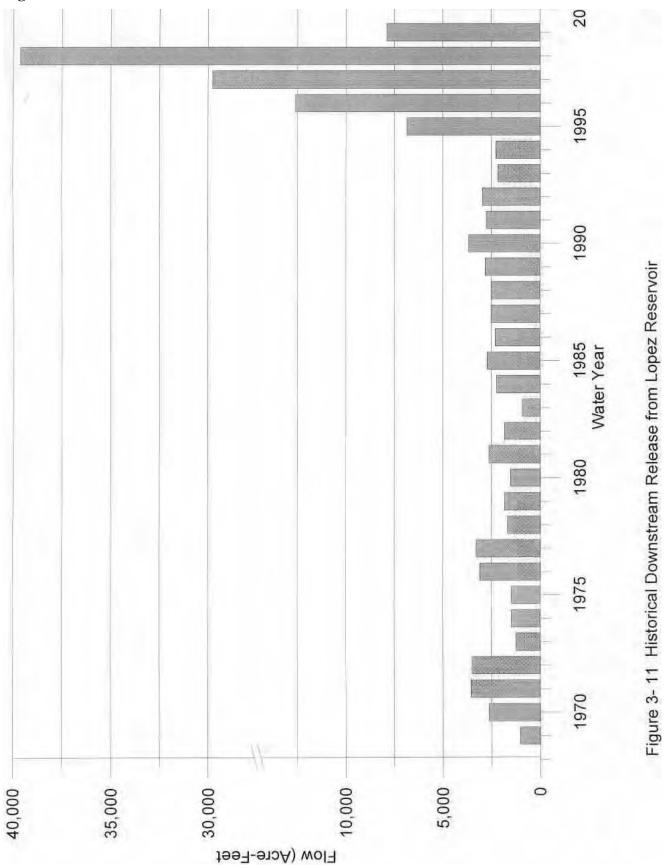


Figure 3-11



Inflow to a reservoir is usually not measured directly. Mass conservation is used to estimate reservoir inflow from the equation:

Total Inflow - Total Outflow = Change in Storage

Total inflow is stream inflow plus precipitation on the reservoir. Total outflow includes pipeline diversions, downstream releases, spills, and reservoir evaporation. Since the only unknown in the above equation is stream inflow, the equation can be rewritten as:

Stream Inflow = Change in Storage + Pipeline Diversion + Downstream Release + Spill + Evaporation - Precipitation

Table 3-2 shows monthly reservoir inflow calculated from this equation. For 1969 through 1996, average annual inflow to Lopez Reservoir was about 16,000 acre-feet, with a maximum of 91,400 acre-feet in 1983 and a minimum of 2,550 acre-feet in 1977.

**Table 3-2.** Estimated Inflow to Lopez Reservoir

	Inflow to		Inflow to
Water Year	Lopez Reservoir (AF)	Water Year	Lopez Reservoir (AF)
1969	58,153	1984	14,323
1970	8,839	1985	5,782
1971	7,065	1986	20,956
1972	3,684	1987	4,965
1973	18,091	1988	3,779
1974	17,400	1989	4,176
1975	8,220	1990	3,155
1976	3,113	1991	6,290
1977	2,545	1992	6,577
1978	36,262	1993	17,322
1979	7,930	1994	3,108
1980	31,715	1995	34,075
1981	8,027	1996	16,026
1982	14,808	1997	42,566
1983	91,356		

#### 1.3.4 Unregulated Flow at Arroyo Grande

Unregulated flow is the streamflow in Arroyo Grande Creek that would occur if Lopez Dam were not in place. Determining unregulated flow helps assess the impact of Lopez Project operation on Arroyo Grande Creek. In addition, comparing historical and unregulated flows for the same period helps resolve any inconsistency possibly introduced by comparing streamflows

for pre- and post-dam periods. Unregulated flow is estimated by replacing historical downstream releases and spills from Lopez Reservoir by reservoir inflow, using the equation:

Unregulated Flow = Historical Gaged Flow - Reservoir Release - Spill + Reservoir Inflow

Unregulated flow was calculated for Arroyo Grande Creek at the Arroyo Grande gage for 1969 through 1996. Monthly average historical and unregulated flows are summarized in Table 3-3 and monthly averages are compared in Figure 3-12. Table 3-3 and Figure 3-12 show that unregulated flow is greater than historically measured flow at Arroyo Grande except in July through September. The change in flow pattern is typical below a storage reservoir; reducing winter high flows and increasing summer lower flows. The annual difference between unregulated and historical flows is about 8,000 acre-feet, approximately equal to annual pipeline diversion (4,630 acre-feet) plus reservoir evaporation loss (3,200 acre-feet).

<b>Table 1-3</b>	Arroyo Grande	Creek at Arroyo	<b>Grande Historical an</b>	d Unregulated Monthly F	Flows

	Historical Flow	Unregulated Flow	Difference (Unregulated
Month	(acre-feet)	(acre-feet)	– Historical)
January	1,440	3,420	1,980
February	2,300	4,660	2,360
March	3,470	5,680	2,210
April	1,380	1,920	540
May	660	860	200
June	390	460	70
July	290	280	-10
August	280	180	-100
September	250	170	-80
October	270	300	30
November	300	550	250
December	500	990	490
Annual	11,500	19,500	8,000

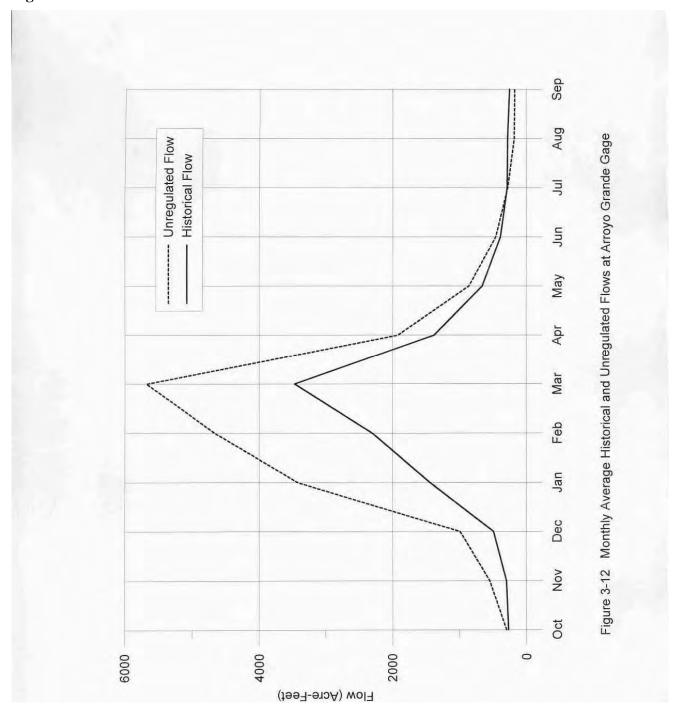
# 1.3.5 Comparison of Unregulated and Historical Flows for Various Hydrologic Conditions

Since water supply and demand depends on hydrologic conditions in a given year, it is helpful to examine effects of reservoir operation on streamflow under various hydrologic conditions. A method to classify hydrologic year-type for Arroyo Grande Creek was developed to compare historical and unregulated flows for each hydrologic year type.

#### **Hydrologic Year Type Classification**

This analysis categorizes hydrologic conditions for each year in the Arroyo Grande Creek hydrologic record into four types: wet, above average, below average, and dry. To classify hydrologic conditions for a drainage basin, a representative hydrologic variable to reflect hydrologic conditions in the basin must be selected. The hydrologic variable used in this analysis is inflow to Lopez Reservoir. Inflow to Lopez Reservoir is relatively unimpaired when

Figure 3-12



compared to streamflow downstream of Lopez Dam, because the drainage area above the reservoir is undeveloped. So, streamflow reaching Lopez Reservoir is a representative hydrologic variable for hydrologic year type classification.

Flow ranges for each year type classification were determined by flow duration analysis. The flow duration curve was developed from reservoir inflow for 1969 through 1996. Figure 3-13 shows the duration curve and flow ranges used to define hydrologic year types. Flow ranges were selected at specific frequency exceedences on the duration curve. The flow duration curve is linear when plotted in a semi-logarithmic scale. Frequency exceedence was partitioned into four equal ranges corresponding to the four designated hydrologic year types. The frequency exceedence (percent of time flow is less than or equal to a given number) and the associated flow ranges selected are:

Criteria for Hydrologic Year Type Classification

Hydrologic Year Type	Inflow to Lopez Reservoir (AF)	Frequency Exceedence
Wet	Greater than 25,000	>75%
Above Average	Less than 25,000 and Greater than 10,100	50-75%
Below Average	Less than 10,100 and Greater than 4,500	25-50%
Dry	Less than 4,500	<25%

Using these flow ranges, the hydrologic year type for 1969 through 1997 is shown in Tables 3-4 and 3-5. Table 3-4 gives hydrologic year type in chronological sequence, and Table 3-5 shows the years sorted by hydrologic year type. Over the 29-year period, there were six wet years, seven above average years, nine below average years, and seven dry years. The hydrologic year type classification shows that the prolonged dry period in 1987-1992 (six years) had three below average and three consecutive dry years. The six-year period (1987-1992) and the three consecutive dry years (1988-1990) are important in analyzing water supply availability and selecting reservoir operation alternatives to meet demand during a prolonged drought.

#### Flow Comparison for Wet, Above Average, Below Average and Dry Conditions

The impact of Lopez project operations on downstream streamflow was further analyzed by comparing historical and unregulated flows at the Arroyo Grande Gage (Figure 3-2) under various hydrologic conditions. Average monthly flows for all years in each hydrologic year type are compared in Figures 3-14 through 3-17. In wet years, historical flow at Arroyo Grande is lower than unregulated flow. A decrease in streamflow is expected downstream of a reservoir because of storage of high flows and diversion. Figure 3-14 shows that flow reduction is greatest during the winter high flow season (January through March). On an average annual basis, total flow reduction is about 26,000 acre-feet in wet years. Above average years are similar to wet years: reservoir storage and diversion decrease downstream flow but not by as much as in wet years. Average annual flow reduction is about 7,500 acre-feet. Figure 3-14 shows that May to September historical flow is about the same as unregulated flow. In other words, reservoir operation has little impact on streamflow at Arroyo Grande in above average hydrologic years. In drier years, reservoir operation alters flow distribution in a different manner.

Figure 3-13

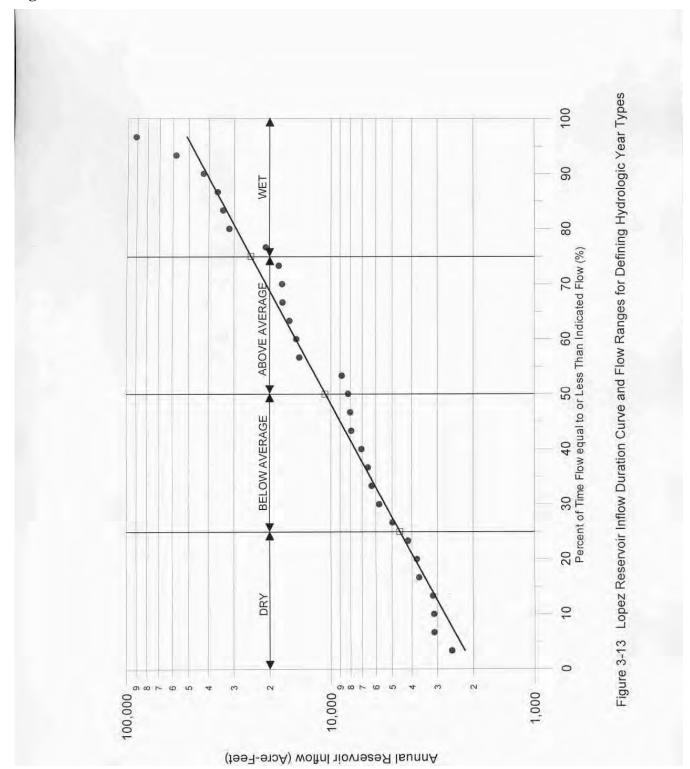


Table 3-4

TABLE 3-4 Hydrologic Year Type Classification for Arroyo Grande Creek Basin

Water Year	Inflow to Lopez Reservoir (AF)	Hydrologic Year Type
1969	58,153	WET
1970	8,839	BELOW AVERAGE
1971	7,065	BELOW AVERAGE
1972	3,684	DRY
1973	18,091	ABOVE AVERAGE
1974	17,400	ABOVE AVERAGE
1975	8,220	BELOW AVERAGE
1976	3,113	DRY
1977	2,545	DRY
1978	36,262	WET
1979	7,930	BELOW AVERAGE
1980	31,715	WET
1981	8,027	BELOW AVERAGE
1982	14,808	ABOVE AVERAGE
1983	91,356	WET
1984	14,323	ABOVE AVERAGE
1985	5,782	BELOW AVERAGE
1986	20,956	ABOVE AVERAGE
1987	4,965	BELOW AVERAGE
1988	3,779	DRY
1989	4,176	DRY
1990	3,155	DRY
1991	6,290	BELOW AVERAGE
1992	6,577	BELOW AVERAGE
1993	17,322	ABOVE AVERAGE
1994	3,108	DRY
1995	34,075	WET
1996	16,026	ABOVE AVERAGE
1997	42,566	WET

**Table 3-5** 

TABLE 3-5 Hydrologic Year Type Classification for Arroyo Grande Creek Basin

Water Year	Inflow to Lopez Reservoir (AF)	Hydrologic Year Type
1969	58,153	WET
1978	36,262	WET
1980	31,715	WET
1983	91,356	WET
1995	34,075	WET
1997	42,566	WET
1973	18,091	ABOVE AVERAGE
1974	17,400	ABOVE AVERAGE
1982	14,808	ABOVE AVERAGE
1984	14,323	ABOVE AVERAGE
1986	20,956	ABOVE AVERAGE
1993	17,322	ABOVE AVERAGE
1996	16,026	ABOVE AVERAGE
1970	8,839	BELOW AVERAGE
1971	7,065	BELOW AVERAGE
1975	8,220	BELOW AVERAGE
1979	7,930	BELOW AVERAGE
1981	8,027	BELOW AVERAGE
1985	5,782	BELOW AVERAGE
1987	4,965	BELOW AVERAGE
1991	6,290	BELOW AVERAGE
1992	6,577	BELOW AVERAGE
1972	3,684	DRY
1976	3,113	DRY
1977	2,545	DRY
1988	3,779	DRY
1989	4,176	DRY
1990	3,155	DRY
1994	3,108	DRY

Figure 3-14

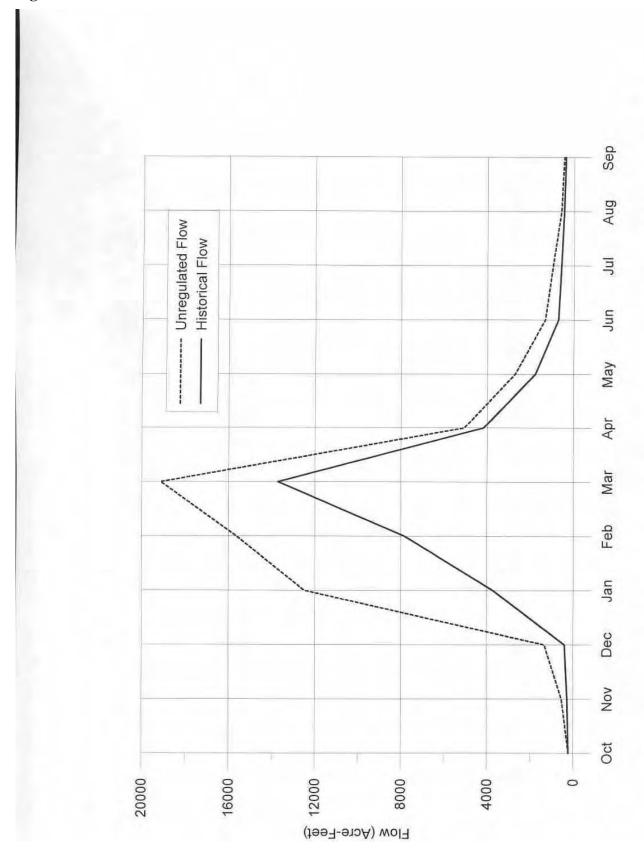


Figure 3-14 Historical and Unregulated Monthly Average Flows at Arroyo Grande Gage for Wet Years

Figure 3-15

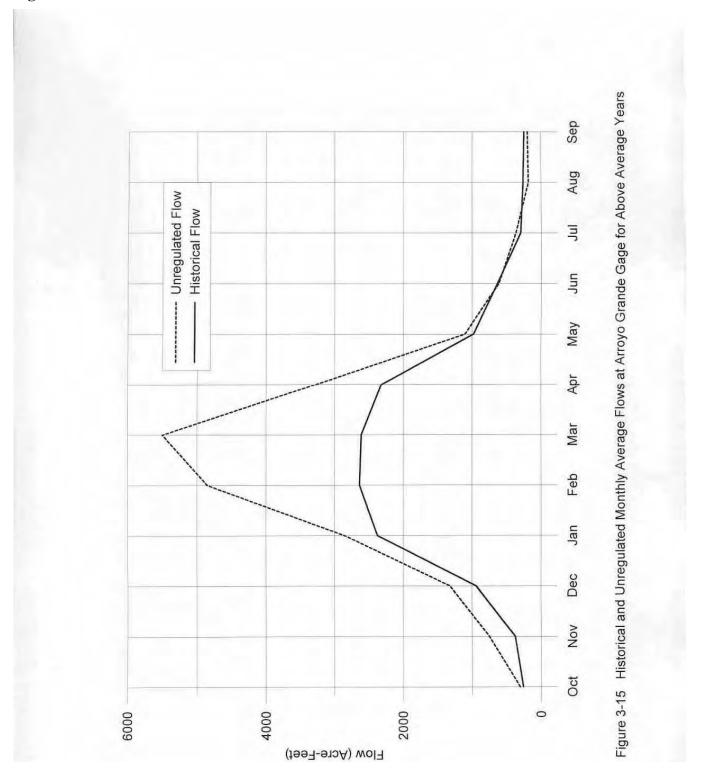


Figure 3-16

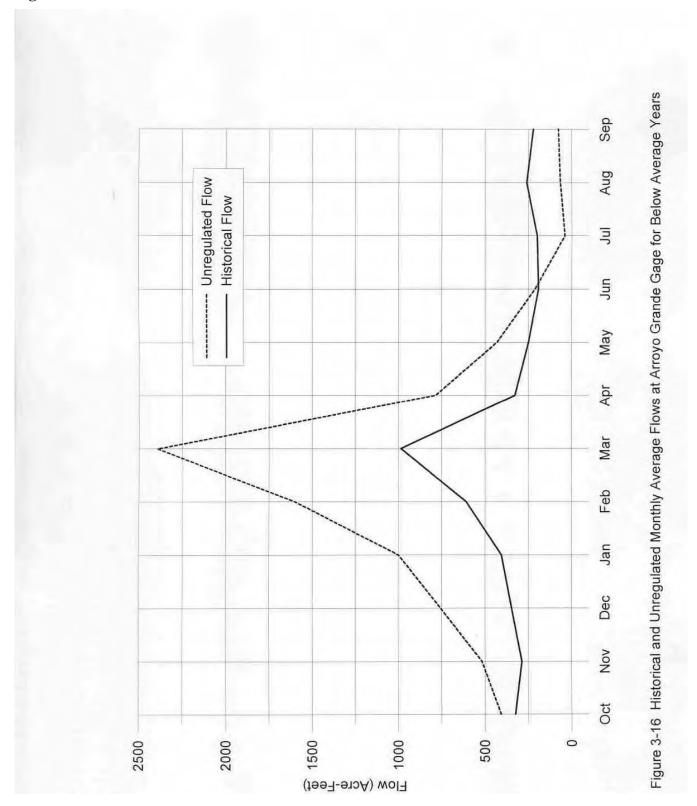



Figure 3-17



Figures 3-16 and 3-17 show that during below average and dry years, streamflow at Arroyo Grande is reduced by reservoir operation and diversion in winter and spring, but augmented by releases from reservoir storage in summer. The flow alteration is most prominent in dry years. Figure 3-17 shows that, during dry years, streamflow at Arroyo Grande would diminish to near zero between June and August if Lopez Dam had not been constructed. With the Lopez Project in place, flow augmentation by releases from reservoir storage allows summer flow to be maintained at a higher and more stable rate than if the dam was not present. On average, total flow augmentation is about 500 acre-feet in a below average year and about 800 acre-feet in a dry year.

## 1.3.6 Reservoir Operation Model

The engineering and hydrologic evaluation for the HCP examined long-term water availability and water quality in the Arroyo Grande Creek watershed and impacts on water uses and water quality resulting from alternative conservation strategies proposed in the HCP. The evaluation was based on a Lopez Reservoir operation model developed for the project. The computer program comprising the reservoir operation model is based on a monthly water balance using historical inflow, outflow, water level, and evaporation measurements. It was verified by comparing simulated results with actual historical measurements. Hydrologic monitoring data were obtained from the gauging station on Arroyo Grande Creek at Arroyo Grande and gauging stations upstream from Lopez Dam (Figure 3-2). The reservoir operation model incorporated hydrologic and operational constraints to formulate Lopez Reservoir operation alternatives to meet the demands of urban and agricultural users and aquatic habitat (instream flow) needs. Alternative instream flow regimes that would benefit steelhead were developed to evaluate water availability under varying hydrological cycles, based on annual precipitation, streamflow, or reservoir storage. The model was used to test the adequacy of the alternatives in meeting demand, to identify tradeoffs, and to formulate mitigation measures for the HCP. Hydrologic components of the computer spreadsheet model developed to simulate operation of the Lopez Project, and assess effects of changes in demand, reservoir operation, and instream use, are described below.

#### **Reservoir Inflow**

Calculated reservoir inflow, the water available for storage, diversion, and release from 1969 through 1996 (28 years), is a basic input to the model. The 28-year period may be slightly drier than average, because it has more below average and dry years in this selected period (16 below average and dry years). Thus, estimates based on these inflow data are conservative. In addition, the simulation period contains a prolonged dry period 1987-1992 that can be used as a critical period for water supply availability analysis.

#### **Future Urban Water Needs**

The current Water Supply Agreements commit to a total of 4,530 acre-feet per year (AFY) municipal deliveries. No amendments to the current Agreements are being considered at this time; however, it is foreseeable that additional deliveries from Lopez will be sought to meet increasing urban water needs. Implementation of the HCP would not result in increased water

supplies for municipal or other uses and would result in reduced reservoir storage and supplies in some years.

The 1998 "Master Water Plan Update" prepared for San Luis Obispo County Flood Control and Water Conservation District (by EDAW, Inc. and Boyle Engineering Corp.) examined 1995 urban water demand, as well as build-out demand. Build-out conditions for Arroyo Grande, Grover Beach, and Pismo Beach are projected to be met by 2020 (Table 3-6). For the Five Cities area alone (Water Planning Area No. 5), urban water demand is expected to increase from 7,057 AFY in 1995 to 12,356 AFY at build-out (Table 3-6). Note that this approximately 5,300 AFY increase in water demand excludes the Avila Service Area and County Service Area 12.

**Table 1-6 Existing and Projected Water Demand (AFY)** 

	- J		( )
	1995	2020	Build-out Condition
<b>Incorporated Communities</b>			
Arroyo Grande	2,628	3,540	3,540
Grover Beach	1,794	2,547	2,547
Pismo Beach	1,742	2,887	2,887
<b>Unincorporated Communities</b>			
Avila Beach	59	77	357
Oceano	834	1,238	3,025
Total	7,057	10,289	12,356

There are three major water supply sources serving the Five Cities area: State Water Project supplies, groundwater, and Lopez Reservoir. State Water entitlement totals 2,392 AFY. Actual deliveries in recent years have ranged from 1,800 to 1,990, leaving little entitlement available to meet increasing urban demand. Further, there is no excess capacity in the Coastal Branch of the State Water Project to deliver additional supplies to the Five Cities area. With regard to groundwater, recent investigations conducted by the Department of Water Resources (DWR, Bulletin 118 draft, 2002) indicate that the sustained yield of the San Luis Obispo Valley groundwater basin is estimated at 5,900 acre-feet per year. Note that agricultural water demand is expected to range from 12,400 to 16,500 AFY. It is conceivable that agricultural water needs could fully utilize available groundwater yield. Thus, it can be concluded from this overview of water needs in the Five Cities area that Lopez Reservoir may play a major role in meeting the predicted 4,950 AFY increase in urban water needs.

Agricultural Water Demand Projection. Water is released from Lopez Reservoir during the irrigation season (April-October) to recharge the ground-water basin below the dam and mitigate for interception of recharge by the dam. The recharged water is then pumped to irrigate adjacent lands. Releases are managed by observation of surface flows downstream of the agricultural users. Any water not released downstream for recharge has been historically available for use by the municipalities as surplus water.

No historical cropping pattern data are available from the San Luis Obispo County Agricultural Commissioner, but current crop data was obtained in GIS format for the county. Information on historical conditions was obtained from the Agricultural Commissioner's office (Robert Hopkins), who had worked for San Luis Obispo County for almost twenty years.

Mr. Hopkins indicated that irrigated acreage increased slightly in the last twenty years. He noted that citrus and wine grapes were not grown in the area twenty years ago. With this information and GIS data from the county, it is estimated that 163 acres (80 citrus acres + 83 wine grape acres) currently irrigated were not irrigated 20 years ago. Mr. Hopkins estimated total irrigated acreage at about 3,500 acres. So, the percent increase in irrigated acreage over the last twenty years is roughly 5 percent. However, it is estimated that future agricultural demand will not substantially increase or decrease from now until 2020.

Historically, downstream release for ground-water recharge and irrigation use has been about 2,330 acre-feet annually. Assuming future irrigation practices and cropping patterns are similar to historical patterns, this historical downstream release can be used as an estimate of future releases.

# **Instream Flow Releases for Aquatic Habitat**

Prior to 1998, no release was made for instream aquatic habitat. In recent years, releases of 4 million gallons per day (mgd) have been made to support instream aquatic habitat. During January 1999, a reduction in releases from Lopez Reservoir resulted in a portion of Arroyo Grande Creek being dewatered and two adult steelhead were stranded. As a consequence, the District agreed with CDFG to maintain a minimum instream flow release from Lopez Reservoir, on an interim basis, pending results of field data collection and analysis as part of the preparation of this HCP. Additional releases to increase flow for steelhead and/or red-legged frogs are considered in Section 4 of this HCP.

#### **Reservoir Net Loss**

Reservoir net loss is the difference between reservoir evaporation loss and precipitation on the reservoir. Historical monthly evaporation and precipitation near the dam were used to estimate these quantities. To convert measured evaporation and precipitation into volume of water, reservoir surface area must be estimated as a function of reservoir level or storage. Curves relating storage area and elevation were obtained from the District and incorporated into the model.

#### **Spill and Outlet Release**

Reservoir storage and outlet capacity are two physical constraints on the reservoir operation model. When reservoir storage exceeds storage capacity, spills occur. Outlet capacity constrains the size of downstream releases. Maximum discharge capacity of the outlet works is about 120 cfs.

# **Tributary Inflow Below Lopez Dam**

There are several small tributaries to Arroyo Grande Creek downstream of Lopez Dam. Tar Spring Creek and Los Berros Creek are the only tributaries where stream gage data are available (Figure 3-2). Tar Spring Creek flows into Arroyo Grande Creek about 2 miles northeast of Arroyo Grande, upstream of the USGS-County Arroyo Grande stream gage (Figure 3-2). Los Berros Creek joins Arroyo Grande Creek about 4 miles below the USGS-County Arroyo Grande gage.

Daily flow data for 1968 through 1979 (12 years) are available for Tar Spring Creek, and daily flows for 1968 through 1978 (11 years) are available for Los Berros Creek. Drainage areas for Tar Spring and Los Berros Creeks are 17.8 and 15.0 square miles, respectively. Flows of the two tributaries are compared to Arroyo Grande Creek flow at Arroyo Grande for the overlapping period 1968 through 1978 (11 years) in Tables 3-7 and 3-8. During these years, Tar Spring Creek flow was about 25 percent of the total Arroyo Grande Creek flow on an annual basis. During high flow season, Tar Spring Creek flow contributed as much as 44 percent of the total flow in Arroyo Grande Creek. During low flow season (April through November), Tar Spring Creek contributed very little flow to Arroyo Grande Creek. Tar Spring Creek flows were as low as 0.2 cfs in August.

Table 1-7 Average 1968-1979 monthly flows for Tar Spring and Arroyo Grande Creeks

	Tar Spring Creek	Arroyo Grande Creek	_
Month	(cfs)	(cfs)	Percent
January	11.7	27.0	43.3
February	11.9	27.0	44.1
March	7.9	33.8	23.4
April	2.9	20.3	14.3
May	1.1	10.0	11.0
June	0.57	4.80	11.9
July	0.44	4.10	10.7
August	0.22	4.70	4.7
September	0.33	4.30	7.7
October	0.35	5.50	6.4
November	0.46	5.20	8.8
December	0.9	6.50	13.8

Table 1-8 Average 1968-1978 monthly flows for Los Berros and Arroyo Grande Creeks

	Los Berros	Arroyo Grande	
	Creek	Creek	
Month	(cfs)	(cfs)	Percent
January	6.1	27	22.4
February	7.5	27	27.9
March	6.7	33.8	19.7
April	2.5	20.3	12.1
May	1.1	0	10.7
June	0.56	4.8	11.6
July	0.35	4.1	8.6
August	0.21	4.7	4.5
September	0.15	4.3	3.5
October	0.19	5.5	3.4
November	0.23	5.2	4.4
December	0.47	6.5	7.3
Total	25.9	153.2	16.9

Based on the flow data for the 1968-1978 period, Los Berros Creek flow was about 16.9 percent of Arroyo Grande Creek flow on a total annual basis (Table 3-8). The majority of the flow contribution to Arroyo Grande Creek flow occurred between January and April. During the dry summer months, Los Berros Creek contributed only 3 to 4 percent of Arroyo Grande Creek flow. However, due to residential and agricultural development in the basin, the Los Berros Creek flow pattern has changed. Recent data indicate that the summer flows have been diminished. Little or no flow can be expected to flow into Arroyo Grande Creek from Los Berros Creek during summer months.

## **1.3.7** Baseline Modeling Condition

A baseline condition is needed to evaluate relative impacts of fishery flow alternatives on water supply conditions. Hydrologic assumptions for the baseline condition are briefly described below.

## **Hydrologic Database**

The hydrologic database includes historical reservoir operation data (reservoir storage, releases, precipitation on reservoir, and evaporation) for 1969 through 1998. These reservoir data were used to calculate historical inflow to the reservoir. Hydrologic data held constant for all modeled alternatives included historical reservoir inflow, precipitation on reservoir, and evaporation.

#### **Physical Constraints**

Reservoir storage capacity and minimum pool are the two physical constraints of the reservoir. In the model, reservoir capacity at the crest of spillway is set at 49,400 acre-feet and

minimum pool is set at 4,000 acre-feet as required by conditions of a Davis-Grunsky contract between the state and the District, so useable storage is 45,400 acre-feet. These physical constraints determine reservoir spill and available water supply in the reservoir in the model. Reservoir spill occurs when calculated storage exceeds reservoir storage capacity. No release can be made when reservoir storage is at or below minimum pool.

## Agricultural Uses/Downstream Release

The San Luis Obispo County Agricultural Commissioner's office and local growers indicate that there has been little change in cropping pattern, irrigation practice and total irrigated acreage in the Arroyo Grande Creek basin over the last two decades. Thus, agricultural water demand for the baseline condition and all of the modeled alternatives is assumed to remain constant at the present level.

# **Municipal Diversion**

At the direction of District staff, future municipal water use in the model is limited to the current contract amount of 4,530 acre-feet per year for all modeled alternatives. All future increases in water demand in the Zone 3 area is expected to be met by Lopez Reservoir surplus water deliveries, reclaimed water, ground water, or State Water Project water imported in newly constructed facilities as the existing state water pipeline does not have excess capacity for additional deliveries.

#### **Fishery Flow Requirements**

Historically, there have been no fishery flow releases from Lopez Reservoir. Accordingly, the only required baseline release is for downstream agricultural demand. Alternative flow regimes and schedules have been developed for fishery flows (Section 4), and incorporated in the model.

#### **Release Priority and Conjunctive Use**

Priorities for instream flow releases from Lopez Reservoir were developed as part of this HCP based on providing protection for species listed under the federal Endangered Species Act, contractual demands, water right agreements, and other considerations. Lopez Reservoir release priorities in the model are as follows: (1) fishery flow requirement, (2) municipal release, and (3) downstream agricultural release. The model releases water to meet fishery flow requirements first, then for municipal use, and finally for downstream agricultural use. If reservoir supply is insufficient for all demands, downstream release for agricultural use is curtailed first, then municipal use, and then fishery flow requirement.

Since the fishery flow release is an instream release, it can be made conjunctively with other instream releases. The model has an option to make dual-purpose releases for irrigation and instream uses. When the dual use option is selected, no additional release is made if the fishery release meets downstream agricultural demand. When the fishery release is insufficient to meet the agricultural demand, additional water is released.

# 1.3.8 Flow Recession and Ramping Rates

The rate of streamflow recession, prior to construction of Lopez Dam, was evaluated for use in establishing ramping rate criteria for releases from Lopez Reservoir into Arroyo Grande Creek. Average daily flow data from the Arroyo Grande Creek stream gage during the 10-year period from 1940 through 1950 were used for analysis. Flow data from the 1940-1950 period were selected for use in the recession analysis because they reflect pre-Lopez Reservoir hydrology (flow recession rates) within the Arroyo Grande Creek watershed and channel. Accurate flow gage data for the 1940-1950 period are available for determining daily flow and the change in flow (recessions). Although the period included a number of dry water-years, these data were considered to be representative for the purpose of estimating pre-Lopez Reservoir (unimpaired) flow recession rates.

Daily flow estimates during the winter and early spring (January 1 through May 1) each year were examined to identify periods of natural flow recession in the streamflow hydrographs. Data used in these analyses were limited to periods when streamflow at the Arroyo Grande gage was 100 cfs or less, which coincides with the flow range for greatest flow management at the existing Lopez Reservoir outlet structure. The change (reduction) in flow from one day to another for each flow event was compiled and used as an indicator of the ramping rate for flow recession prior to construction and operation of Lopez Dam (reduction in flow (cfs) per day). Data from all observations were then segregated into flow classes based on the initial flow rate for each daily estimate. Flow classes used in the analysis were based on initial flow rates of 75-100 cfs, 50-74 cfs, 35-49 cfs, 20-34 cfs, 10-19 cfs, 5-9 cfs, and flows less than 5 cfs. Estimates of flow recession within each of these classes were then averaged to determine a recession rate expressed as a change in flow per day. Results of the analysis of flow recession rates (Table 3-9) are summarized below:

 Table 1-9
 FLOW RECESSION RATES

Initial Reservoir Release Rate (cfs)	Average Ramping Rate Change (cfs) in Flow/Day
75-100	20
50-74	8
35-49	5
20-34	3
10-19	1
5-9	1
<5	1

#### 1.4 AIR TEMPERATURE AND WATER QUALITY MONITORING

Reconnaissance-level monitoring was performed within Arroyo Grande Creek to provide baseline information characterizing water quality conditions that may affect the quality of habitat available for steelhead and red-legged frogs. Monitoring included measurement of water temperature at nine locations between the Lopez Reservoir outlet and the Arroyo Grande Creek lagoon (Figure 3-18). Water temperature, particularly during the spring, summer, and fall is an important factor influencing habitat quality and availability for steelhead in many stream and river systems in California. Air temperature is a significant factor affecting water temperatures, and hence air

Temperature was also monitored at three locations (Figure 3-18) as part of the baseline survey conducted within Arroyo Grande Creek. Additional water quality measurements were made within the creek on a periodic basis to characterize diel changes in dissolved oxygen concentrations, water temperature, electrical conductivity, and pH. Water quality samples were also collected periodically at several locations within the creek for a more detailed analytical analysis of chemical constituents that would potentially affect habitat quality for steelhead, redlegged frogs, and other aquatic organisms inhabiting Arroyo Grande Creek. Results of these reconnaissance-level baseline surveys are briefly described below.

# 1.4.1 Air Temperature

Air temperatures were measured at three locations along the Arroyo Grande Creek corridor (Figure 3-18) between April 1999 and January 2001. Air temperatures were measured at hourly intervals using Onset Optic Stowaway recorders. Results of air temperature monitoring, presented in Appendix A (Figures A-1 to A-3), showed a characteristic seasonal pattern in temperatures, with peak daily temperatures occurring during late summer. Air temperature monitoring also showed the influence of the marine climate and coastal fog, with air temperatures near the coast in the lower reaches of Arroyo Grande Creek being lower during summer months compared to air temperatures further upstream near Lopez Dam.

#### **1.4.2** Water Temperature

Water temperature was monitored at nine locations along Arroyo Grande Creek between Lopez Dam and the ocean lagoon (Figure 3-18). Water temperatures were measured at hourly intervals from April 1999 to early January 2001, using Onset Stowaway temperature recorders. Results of water temperature monitoring, presented in Appendix A (Figures A-4 and A-12), showed a characteristic seasonal pattern, with the greatest temperatures occurring during late summer.

A variety of factors influence the effects of temperature on habitat quality for steelhead spawning and egg incubation, and juvenile rearing. For example, the growth rate of juvenile steelhead during the summer rearing period is influenced by the combined effects of average daily water temperature, the magnitude and duration of peak daily temperature (e.g., diel fluctuations in temperature), food availability, water velocity, and a variety of other factors.

Figure 3-18 (see attachment on WEB site)	

Based on the available scientific literature, general temperature criteria have been selected in this HCP to evaluate effects of temperature on habitat conditions for steelhead. For this assessment it is assumed that suitable water temperatures for steelhead spawning and egg incubation during the period from January through April would be 56 F (13.3 C), or less. Suitability of habitat conditions for juvenile rearing steelhead from May through December was assumed to be 68 F (20 C; average daily temperature) or less. Water temperature monitoring at the reservoir outlet structure (Figure A-4) showed increasing temperatures during the late summer and early fall, followed by declining water temperatures during the late fall and winter. Diel variation in water temperatures released from the reservoir was substantially lower than locations further downstream. Peak summer water temperatures (August-September) exceeded the 20 C habitat guideline. Although exposure to elevated temperatures during the summer months under these conditions could result in sub-lethal stress and reduced growth rates for steelhead immediately downstream of the reservoir, release temperatures observed during this study would not prohibit steelhead use of habitat immediately downstream of the dam.

Water temperatures observed at the dam access road (Rodriguez Bridge: Figure A-5) were characterized by substantially greater diel variability than temperatures in water released from the reservoir. The increase in water temperatures at the dam access road is influenced by water passage through the gravel pit pool complex, and the relatively shallow, exposed pools upstream of the access road bridge. Water temperature observed during the summer and early fall (late June - early October) would result in potentially stressful conditions for juvenile steelhead, and substantially reduced habitat suitability.

Water temperature in Arroyo Grande Creek further downstream (Figure A-6) showed average daily and peak daily temperatures lower than upstream at the dam access road. The reduction in water temperatures reflects shading by riparian vegetation, increased channel width near Biddle Park and Cecchetti Road and flow accretion (See Section 3.5). Habitat conditions based on seasonal water temperatures would be suitable for juvenile steelhead rearing within the reach.

Water temperature in Tar Springs Creek (Figure A-8) is suitable for juvenile steelhead rearing throughout the summer months.

Water temperatures in Arroyo Grande Creek near Fair Oaks Boulevard (Figure A-10), also reflect the trend of water temperature decline as a function of distance downstream within Arroyo Grande Creek. Water temperature in the Fair Oaks reach would be suitable for juvenile steelhead rearing during spring, summer, and early fall months. Water temperatures during the winter would also generally be suitable for steelhead spawning and egg incubation.

Water temperature in Los Berros Creek (Figure A-11) show summer temperatures potentially stressful for steelhead. Depending on macroinvertebrate prey availability, growth rates for juvenile steelhead during summer months at temperatures observed within Los Berros Creek would be expected to be reduced.

Summer water temperatures in the vicinity of the lagoon (Figure A-12) would be within the range of potential stress for juvenile steelhead. Stress to juvenile steelhead that potentially rear in the lagoon area during summer would be compounded by seasonally depressed dissolved oxygen in the lower flood control reach and lagoon during summer and early fall months (Table A-1).

Water temperature monitoring in 1999-2000 showed a general pattern of declining water temperatures within Arroyo Grande Creek, with generally suitable temperature conditions from

Biddle Park - Cecchetti Road to the area downstream of Fair Oaks Boulevard. The distribution of seasonal water temperatures observed within Arroyo Grande Creek during these surveys is consistent with the distribution of juvenile steelhead observed in electrofishing within Arroyo Grande Creek (Alley 1997), as discussed in Section 3.8. The surveys indicate that water temperatures in Arroyo Grande Creek are suitable for juvenile steelhead summer rearing, and for steelhead spawning and egg incubation. Water temperatures in several of the reaches (e.g., the reach between Lopez Dam and the dam access road where the gravel pits are located, and downstream in the lower flood control channel and lagoon) would result in potentially unsuitable habitat conditions for steelhead rearing. Water temperatures monitored during this study reflect temperatures in Lopez Reservoir, instream flow releases, and atmospheric conditions during 1999-2000, and may not represent water temperature conditions or habitat suitability for steelhead under low-flow drought conditions.

#### 1.4.3 Reservoir Temperature and Dissolved Oxygen

The District periodically monitors water quality within Lopez Reservoir as part of routine water supply operations. Vertical profile measurements are made of water temperature and dissolved oxygen at the outlet works. Results of water temperature and dissolved oxygen monitoring are presented in Appendix A. Figure A-13 shows water quality monitoring results from September 1998 and August 1999. These measurements show reservoir stratification during the late spring, summer, and early fall months, with a pronounced thermocline. During the late fall, as air and water temperatures within the reservoir decline, the reservoir destratifies (turnover) resulting in relatively uniform temperature throughout the water column. The seasonal patterns in stratification and destratification in Lopez Reservoir are typical of limnological conditions in reservoirs in California.

# 1.4.4 Diel Dissolved Oxygen and Water Quality Monitoring

Dissolved oxygen concentrations within Arroyo Grande Creek were analyzed to assess habitat suitability for steelhead. Extensive algal growth in shallow slow-moving water can cause substantial daily (diel) variation in dissolved oxygen (DO) concentrations. High DO in late afternoon and early evening hours results from algal photosynthesis. Low DO in late night and early morning hours results from algal metabolism. Daily minimum dissolved oxygen below 6 mg/L causes physiological stress and/or unacceptable habitat conditions for steelhead and other aquatic organisms. Algal growth is affected by water velocities and instream flows, shading, pool habitat, and nutrient input from local land-use practices.

Dissolved oxygen was monitored periodically between July 1999 and July 2000, during early morning and late evening hours, at eight selected locations in Arroyo Grande Creek (Figure 3-19). Dissolved oxygen concentrations were measured with a portable dissolved oxygen meter (WTW MultiLine P4 water quality meter). In addition to dissolved oxygen, water temperature, pH, and electrical conductivity were measured during each diel survey using the multi-probe water quality meter.

Figure 3-19 (see attachment on W	VEB site)	

Results of diel water quality monitoring are summarized in Appendix A (Table A-1). To assess dissolved oxygen concentrations, it was assumed that habitat would be suitable for juvenile steelhead rearing when dissolved oxygen concentrations were 6 mg/L or greater. Water quality monitoring showed that dissolved oxygen concentrations from Lopez Dam downstream to the Highway 1 Bridge would provide suitable habitat for juvenile rearing steelhead. Although diel variation in dissolved oxygen concentrations were observed within this reach, minimum measured oxygen concentrations were above 6 mg/L, with the exception of two morning surveys where dissolved oxygen levels were 5.6 and 5.8 mg/L within the beaver pond during the April and July 2000 surveys. The beaver pond upstream of the dam access (Rodriguez) bridge, has low water velocities within a large pool habitat surrounded by emergent wetland vegetation and increasing abundance of submerged and floating algae, particularly during the spring and summer months. Although not quantified as part of this study, it is expected that the beaver ponds contribute to greater stream temperatures as a result of reduced velocities and increased residence time and increased surface area exposed to sunlight.

The greatest depression in diel dissolved oxygen concentrations was consistently observed within the downstream flood control reach of Arroyo Grande Creek, at  $22^{nd}$  Street and the ocean lagoon. Minimum diel dissolved oxygen concentrations within this reach were 3 mg/L or less in surveys during July and September 1999, and again in July 2000. The flood control section of Arroyo Grande Creek has extensive growth of watercress and other aquatic vegetation, in addition to low water velocities and deposits of fine silt and organic matter. The depression in diel dissolved oxygen in the flood control reach was most apparent during summer and early fall surveys (July and September). The diel depression in dissolved oxygen concentrations limits habitat quality and availability for juvenile steelhead rearing during summer months within the flood control channel downstream from the Highway 1 Bridge. Dissolved oxygen concentrations throughout the entire reach of Arroyo Grande Creek in winter and early spring provide suitable conditions for both up- and downstream steelhead migration.

Electrical conductivity measurements made during diel water quality surveys are summarized in Table A-1. Electrical conductivity increased from 600-700  $\mu$ s/cm at the dam outlet works to 900-1000  $\mu$ s/cm at Arroyo Grande, and further increased to 1100-1500  $\mu$ s/cm at the Arroyo Grande Creek lagoon.

Water temperature monitoring during the diel water quality surveys is summarized in Table A-1. Water temperature showed a characteristic seasonal and diel pattern similar to that observed in the more intensive water temperature monitoring program described in Section 3.4.2.

pH measurements made during diel water quality monitoring are summarized in Table A-1. pH measurements ranged from approximately 7.8 to 8.3, and were not substantially different between morning and evening surveys.

## 1.4.5 Other Water Quality Constituents

A variety of water quality constituents affect habitat conditions within Arroyo Grande Creek. Some of these constituents are associated with naturally occurring mineral deposits, and some are associated with agricultural spraying and fertilization, stormwater runoff from roadways, urbanization, recreational activities, and other land-use practices. To provide reconnaissance-level baseline information on water quality constituents within Arroyo Grande Creek, grab samples were collected for chemical analysis by a certified analytical chemistry laboratory (Chromalab, Inc.). During the first survey on July 29, 1999, water samples were collected from four locations along Arroyo Grande Creek: the concrete raceway immediately

downstream of Lopez Dam (AGC-1), Cecchetti Road Bridge (AGC-2), Arroyo Grande (AGC-3), and Arroyo Grande Creek Lagoon (AGC-4; Figure 3-19). The four sampling locations were selected to provide information on changes in water quality constituents within different reaches of Arroyo Grande Creek that may be affected by local land-use practices.

Each grab sample was analyzed, following EPA protocols, for specific conductance, pH, arsenic, cadmium, chromium, copper, lead, nickel, silver, zinc, mercury, total hardness, total dissolved solids, total phosphorous, total nitrogen, ammonia, screening for pesticides and herbicides, and oil and grease. After the July 1999 survey, the sampling design was modified for subsequent surveys with collections at two locations, Arroyo Grande (AGC-3) and the Arroyo Grande Creek lagoon (AGC-4), on October 20, 1999, April 29, 2000, and August 9, 2000. Results of water quality surveys are summarized in Appendix A (Tables A-2 through A-5).

Water quality analyses indicated most constituents were below analytical detection limits. No consistent pattern was observed in water quality constituents between up- and downstream locations. These reconnaissance-level baseline surveys indicate that water quality conditions within Arroyo Grande Creek provide suitable habitat for steelhead, red-legged frogs, and other aquatic resources.

#### 1.5 ARROYO GRANDE CREEK STREAMFLOW AND HABITAT CONDITIONS

Habitat mapping surveys were initially conducted within Arroyo Grande Creek by D.W. Alley and Associates (1997). Habitat surveys were conducted in nine stream reaches during September 1996. The initial habitat surveys indicated that steelhead spawning habitat was scarce due to the lack of stable hydraulic control and absence of cobble-strewn riffles. The streambed was dominated by fine sediment, which further impacted spawning gravel quality. Scarcity of pool rearing habitat was also identified as a habitat feature affecting juvenile steelhead rearing within Arroyo Grande Creek.

Streamflow measurements during the habitat surveys conducted by Alley (1996) showed a rapid loss of surface flow between the Lopez Dam outlet and the downstream reach through the existing gravel pits (Figure 3-20). Streamflow further downstream at Biddle Park increased above levels observed in the reach immediately upstream. The increased surface area and retention of water within the gravel pits increase localized percolation, reducing surface water flows. Sub-surface flow from the upper reach contributes to a subsequent increase in surface water flow in the Biddle Park reach (Figure 3-20).

Habitat surveys were also conducted as part of baseline surveys for this HCP to assess changes in instream habitat conditions at three flows. The original design of these surveys included habitat mapping within seven reaches, which included the dam access road, Biddle Park, Cecchetti Road, Arroyo Grande Gauging Station, Fair Oaks Boulevard, flood control channel, and Oceano Lagoon.

Figure 3-20

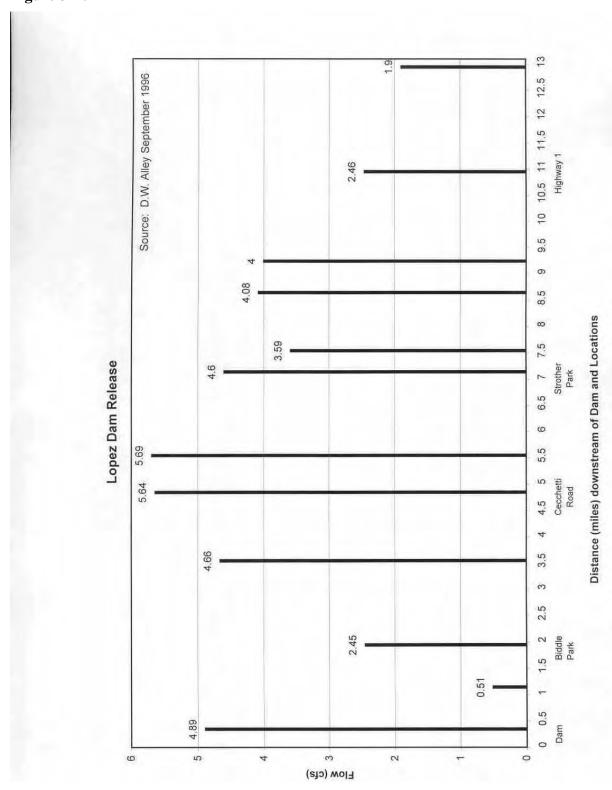


Figure 3-20. Results of streamflow measurements within Arroyo Grande Creek during September 1996.

Habitat surveys were conducted within a 0.25-mile segment within each of the seven reaches. Habitat surveys were to be conducted at three reservoir release rates, which included 7.7 cfs (5 mgd), 6.2 cfs (4 mgd), and 5.4 cfs (3.5 mgd). Habitat surveys were completed at two of the three flow conditions (7.7 cfs and 6.2 cfs) in September and October 1999. Habitat surveys were not conducted at the third planned flow of 5.4 cfs as a result of concerns about dewatering a reach of the creek between the dam access road and Biddle Park. Observations of the creek as dam releases were reduced indicated that surface flow would become intermittent within the critical reach between the dam access road and Biddle Park reach as flows were reduced for purposes of this experiment. Results of these habitat surveys have been combined with survey results from October 2000 for purposes of discussion in this HCP.

In addition to conducting habitat surveys, transects were established at various locations along the longitudinal gradient of Arroyo Grande Creek for purposes of measuring changes in channel width and depth at reservoir release rates of 7.7 cfs (5 mgd), and 6.2 cfs (4 mgd). A total of 15 transects were selected for measurement. Transects were typically located at the tail of a pool, within a run, or within riffle habitats, with the exception of the large pool habitat characteristic of the lagoon area. Results of transect measurements are summarized in Figure 3-21 (showing changes in channel width), and Figure 3-22 (showing changes in average channel depth) under the two reservoir release rates. Results of these measurements showed that there was relatively little change in channel width between reservoir release rates of 7.7 and 6.2 cfs. Average channel depth, however, changed substantially with reduced flows at two of the transect locations (Dam 2 and DWR mitigation site), which were both located downstream of the large gravel borrow pits and upstream of Biddle Park. The area where changes in channel depth were most pronounced coincided with the location where greatest surface water flow depletions were observed during the September 1996 surveys conducted by Alley (Figure 3-20).

Additional information was collected on habitat conditions and changes in streamflow along the longitudinal gradient of Arroyo Grande Creek as part of habitat surveys conducted by the California Department of Fish and Game (CDFG 2000) during October 1999. During a coordinated and cooperative habitat survey effort CDFG conducted habitat surveys in four reaches of Arroyo Grande Creek (each approximately 0.25 miles in length) downstream of the dam access road, Biddle Park, Cecchetti Road, and Strother Park. During these surveys CDFG measured channel cross-sectional area and water velocities, which were used in estimating streamflow at each habitat survey location. Streamflow measurements in Figure 3-23 show the pattern of flow accretions and depletions within Arroyo Grande Creek. During the October surveys, releases from Lopez Dam were approximately 6.2 cfs. After passing through the gravel pit reach, flow at the dam access road (0.6 miles downstream of the dam) was 2.6 cfs, representing depletion in surface flows within the reach of 3.6 cfs (a 58 percent depletion). Flow at Biddle Park, one mile downstream of the dam access road, had increased to 4.3 cfs, representing an accretion of surface flow between the dam access road and Biddle Park of 1.7 cfs. Flow increased to 5.7 cfs at Cecchetti Road, and was similar (5.5 cfs) further downstream at Strother Park.

Figure 3-21


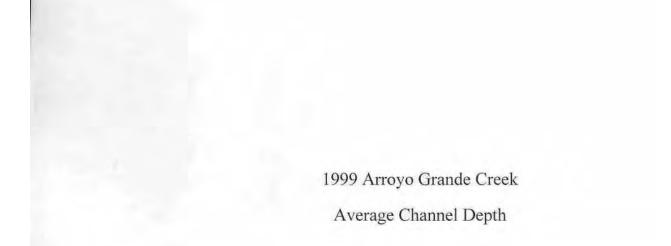


Figure 3-22



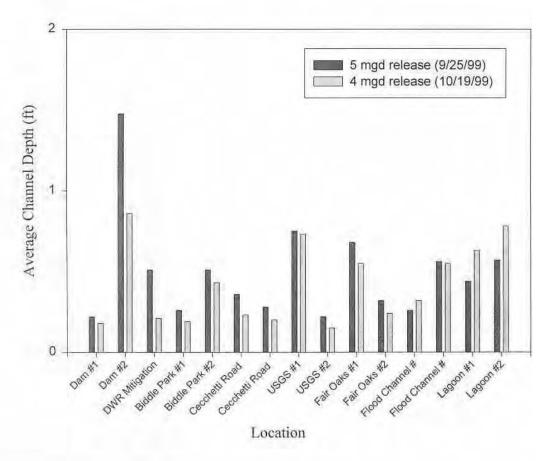
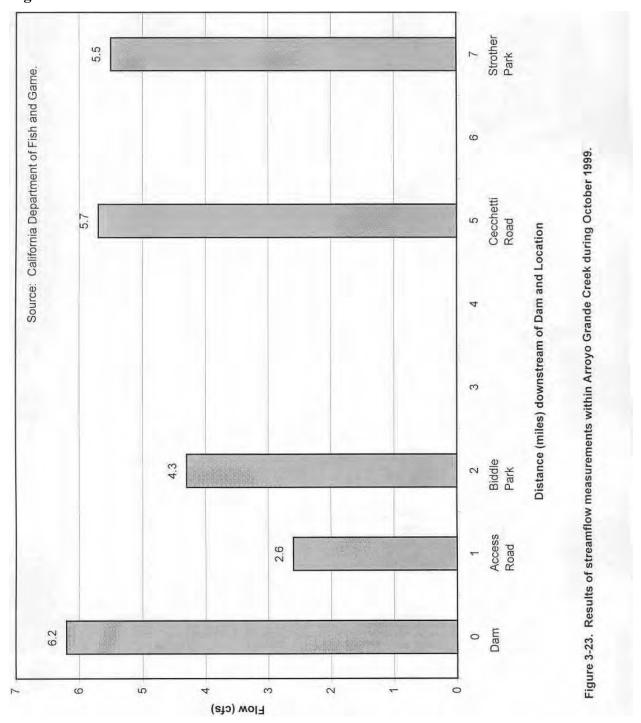


Figure 3-22. Results of transect measurements comparing average channel depth (feet) during experimental streamflow releases from Lopez Dam, September-October 1999.

Figure 3-23



As part of the September-October 1999 habitat surveys, channel cross-sectional measurements of water depth were made to compare stage-discharge measurements at Lopez Reservoir release rates of 7.7 and 6.2 cfs. Comparative stage-discharge measurements (Figure 3-22) showed the largest change in stage-discharge occurred at the DWR mitigation site, in the reach of Arroyo Grande Creek between the dam access road and Biddle Park. Stage-discharge measurements are consistent with other habitat surveys in showing that the reach of Arroyo Grande Creek from the gravel pit downstream to approximately Biddle Park is a zone of surface water flow depletion. It is within this zone that reductions in low streamflows result in the greatest risk of stream dewatering and steelhead stranding.

During October 2000, additional fish habitat surveys within Arroyo Grande Creek, which complemented surveys performed in 1999, provided more extensive and thorough coverage of the creek. The 1999 and 2000 fish habitat mapping included the entire length of the creek between Lopez Dam and the Arroyo Grande Creek lagoon, with the exception of a 3.5-mile segment between Huasna Road and Cecchetti Road that was not mapped as a result of access limitations and logistic constraints. Fish habitat-mapping data were summarized for five reaches of Arroyo Grand Creek (Figure 3-24), which included:

- Ocean to Highway 1 = flood control reach (2.84 miles);
- Highway 1 to Highway 101 = Fair Oaks reach (1.45 miles);
- Highway 101 to Strother Park = urban reach (1.87 miles);
- Strother Park to Rodriguez (dam access) Bridge = agricultural reach (3.11 miles); and
- Rodriguez Bridge to Lopez Dam = dam access reach (0.62 miles).

A total of 606 fish habitat units were mapped within 9.98 miles of the creek channel. Results of Arroyo Grande Creek fish habitat mapping, by reach, are summarized in Table 3-10. These habitat surveys showed that under conditions of a 6-7 cfs release from Lopez Dam, Arroyo Grande Creek varied substantially in width and depth, with the greatest variation in the gravel borrow pit within the dam access reach, and the lagoon within the flood control reach.

The availability of suitable spawning gravels within the creek was low, ranging from 1.7 percent of the area within the flood control reach to 22.8 percent within the Fair Oaks reach. Approximately 60,000 square feet of spawning gravels occurred within the reaches of Arroyo Grande Creek surveyed, representing approximately 6 percent of the total area surveyed. Of the spawning gravels present within the creek, the majority were moderately to highly embedded by silt and sand. Spawning gravel quality and availability, therefore, is a potential limiting factor affecting steelhead abundance and reproductive success within Arroyo Grande Creek.

During habitat surveys, habitat quality for juvenile steelhead rearing was rated as poor, fair, good, or excellent, as summarized in Table 3-11. Although good and excellent habitat was present within various areas of the creek, overall habitat conditions for juvenile steelhead rearing were only fair (Table 3-10).

Figure 3-24 (see at	tachment on WEB site)	

# **Table 3-10**

Table 3-10. Summary of habitat survey information, by reach, for Arroyo Grande Creek.

Reach Name	Minimum Mean Width (in feet)	Mean Meah Width (in feet)	Maximum Mean Width (in feet)
Flood Control	9.0	31.5	210.0
Fair Oaks	5.0	13.6	36.0
Urban	1.0	12.8	30.0
Agricultural	1.0	17.5	50.0
Dam Access	3.0	29.6	80.0

Reach Name	Minimum Mean Width (in feet)	Mean Meah Width (in feet)	Maximum Mean Width (in feet)
Flood Control	0.6	1.1	2.3
Fair Oaks	0.3	0.7	1.9
Urban	0.3	0.9	4.0
Agricultural	0.2	1.2	6.0
Dam Access	0.2	1.6	3,0(1)

<sup>(</sup>i) Depths at the Dam Access Reach greater than 3 feet were reported as 3 feet.

Reach Name	Mean Canopy Cover (in %)	Minimum Canopy Cover (in %)	Maximum Canopy Cover (in %)
Flood Control	6-15	6-15	76-85
Fair Oaks	36-45	6-15	96-100
Urban	36-45	6-15	96-100
Agricultural	26-35	6-15	96-100
Dam Access	16-25	6-15	96-100

Reach Name	Mean Quality for Salmonids
Flood Control	Fair
Fair Oaks	Fair
Urban	Fair
Agricultural	Fair
Dam Access	Poor

Reach Name	Number of Observations	Total Area of Spawning Gravel (square feet)	Total Area (square feet)	Percent of Total Area
Flood Control	133	8206	469925.8	1.7
Fair Oaks	85	23901	104638.0	22.8
Urban	159	26605	126529.2	21.0
Agricultural	159	23634	258781.5	9.1
Dam Access	21	4323	95401.0	4.5

Table 3-11. Summary of habitat quality ratings for juvenile steelhead, by reach, within Arroyo Grande Creek.

	Quality for	Area	Percentage of
Reach Name	Salmonids	(in square feet)	Total Area
Flood Control	Poor	89474	19.4
	Fair	351703	76.1
	Good	21036	4.6
	Excellent	•••	•••
Fair Oaks	Poor	36748	35.8
	Fair	38720	37.7
	Good	16201	15.8
	Excellent	11097	10.8
Urban	Poor	20015	15.9
	Fair	48989	38.8
	Good	32227	25.5
	Excellent	24952	19.8
<b>Agricultural</b>	Poor	74224	31.6
	Fair	135905	57.8
	Good	10992	4.7
	Excellent	13817	5.9
Dam Access	None	64597	67.9
	Poor	8690	9.1
	Fair	13045	13.7
	Good	3991	4.2
	Excellent	4840	5.1

Distribution of habitat types, by reach, shows that the largest proportion of habitat was either runs or pools. Within the lower reaches of Arroyo Grande Creek, including the flood control channel, Fair Oaks, and urban reaches, run habitat was approximately 60-70 percent of the total stream area.

Within the two uppermost reaches, the agricultural and dam access reach, pool habitat was the dominant type representing 60 and 79 percent of the area within the two reaches, respectively. Riffle habitat was relatively low within all reaches, ranging from 0 percent of the total area within the flood control reach to approximately 25 percent of the total area within the urban reach.

The Arroyo Grande Creek channel has been incised through the majority of its length upstream of Highway 1. Many of the creek banks show evidence of scour and erosion. Observations during winter rainstorms showed marked increases in turbidity, resulting from stormwater runoff. Riparian vegetation along the creek corridor was variable, from areas with little or no riparian vegetation, such as those areas within the flood control reach, to areas with moderate riparian canopy cover, exposed root wads, and large woody debris within the creek. Activity by beavers was evident within both the agricultural and dam access reaches.

Habitat surveys conducted during 1999 and 2000 are consistent with the preliminary findings of habitat surveys conducted by D.W. Alley in 1996, showing that the quality and availability of spawning and juvenile rearing habitat are potentially limiting steelhead production within Arroyo Grande Creek.

### 1.6 VEGETATION, CHANNEL FORM, AND GENERAL LAND USE

Reconnaissance-level wildlife habitat and rare plant species surveys were conducted along Arroyo Grande Creek as part of the preparation of this HCP. Survey results provide a basis for impact analyses for rare plant species occurring, or potentially occurring in the study area, focusing on those that might be affected by changes in streamflow within the creek implemented as part of the proposed HCP. Survey results also identify potential areas for riparian habitat restoration along the creek corridor.

Vegetation surveys included the Arroyo Grande Creek corridor from the dam to the ocean, extending one-half-mile to either side of the creek. The upper 10 miles of the creek corridor crosses fairly steep terrain. The creek has a generally narrow, incised channel with little, if any, floodplain immediately adjacent to the creek, and dense riparian forest on the upper channel banks. The creek is bordered by a restricted 100-year floodplain, most of which has been converted to agriculture. The surrounding hills support a mixed assemblage of coast live oak woodland and forest, central coastal scrub, and annual grassland habitats. Along the lower three miles of the creek corridor (from about Highway 101 (100-foot elevation) to the ocean), the terrain flattens out. The creek is less deeply incised and the historical floodplain is much broader. Along this section of the creek, most riparian vegetation has been removed and the creek is bordered by flood control levees. The broad 100-year floodplains bordering the creek are converted to agriculture or dense urban/suburban development. The surrounding hills have mostly been converted to suburban development. The last half-mile of the creek traverses coastal dune habitat and is bordered, especially on the south, by a large active dune complex. There are also remnant and man-made dune ponds surrounded by freshwater marsh and arroyo willow riparian forest. Most areas north of the creek have been converted to residential and industrial developments.

#### 1.6.1 Survey Methods

Vegetation survey information was developed from existing information and a three-day reconnaissance survey in the spring of 2000 to map existing habitats and identify potential habitat for rare plants. After the field survey, hand-drawn maps showing vegetation types and

the creek corridor were digitized. The methods used to develop information on local vegetation are summarized below.

### **Review of Existing Information**

Existing information on habitat types and known rare species occurrences along Arroyo Grande Creek were reviewed prior to the reconnaissance survey. The habitat types are from Holland (1986). Holland habitat types corresponded closely to nearly all of the habitat types identified along Arroyo Grande Creek. The Lopez Dam Seismic Remediation Project EIR provided another source of habitat information and a list of plant species observed in the vicinity of Lopez Dam.

A list of rare plants with potential to occur in the vicinity of Arroyo Grande Creek was developed prior to conducting the field survey (Table 3-12). All scientific plant names correspond to Hickman (1993). Rare plants include plant species listed, proposed for listing, or candidates for listing by the federal government (USFWS) or state government (CDFG) as endangered, threatened or rare. Rare plants also included USFWS and CDFG species of concern and plants listed as rare or endangered by the California Native Plant Society (CNPS).

Information on rare plants (Table 3-12) was developed by reviewing the California Natural Diversity Data Base (CNDDB 1999) and California Native Plant Society Electronic Inventory of Rare and Endangered Vascular Plants of California (Skinner and Pavlik 1994; electronic update 1999). For CNDDB, all plant species recorded within 10 miles of Arroyo Grande Creek that were known to occur below 600 feet in elevation were included on the target list. The resulting CNDDB map showed the distribution of known rare plant occurrences in the general vicinity of Arroyo Grande Creek. The CNPS search focused on USGS topographic quads including Lopez Mtn., Pismo Beach, Arroyo Grande NE, Tar Springs Ridge, Oceano, and Nipomo.

#### **Field Reconnaissance Survey**

A field reconnaissance survey was conducted along the creek corridor May 22-24, 2000. During the surveys, the project botanist drove roads in the project area that either paralleled or crossed Arroyo Grande Creek, stopping at numerous locations to note site conditions, map habitat polygons, record plant species present within each habitat type, and identify potential habitat for rare plant species. Mapping of remote hillside areas was conducted by stopping at vantage points and using binoculars to determine specific habitat types and polygon boundaries. Some inaccessible areas that could not be viewed from roads were mapped remotely by comparing habitat features on the base maps with those directly observed. Habitat mapping was conducted for all areas within a half-mile of the creek channel.

Base (CNDDB 1999) and California Native Plant Society's Electronic Inventory of Rare and Endangered Vascular Plants of project area. Sources of information include California Department of Fish and Game's California Natural Diversity Data Table 3-12. Special status plants known to occur or with potential to occur in the vicinity of Arroyo Grande Creek HCP California (Skinner and Pavlik 1994; electronic revision 1999).

SPECIES	STATUS	HABITAT/NOTES
Santa Margarita manzanita (Arctostaphylos pilosus)	FCS CNPS 1B	500-3300'; shale outcrops in coastal chaparral and woodlands; restricted to SLO and Monterey counties; several CNDDB occurrences around Lopez Lake.
Sand mesa manzanita (Arctostaphylos rudis)	FSC CNPS 1B	80-700%; sandy soils in chaparral and coastal scrub; restricted to SLO and Santa Barbara counties; CNDDB occurrences on Nipomo Mesa south of the study area.
Well's manzanita (Arctostaphylos wellii)	CNPS 1B	100-1200°; sandstone outcrops in coastal chaparral and coniferous forest; restricted to SLO County; CNDDB occurrences in eastern portion of study area.
Marsh sandwort (Arenaria paludicola)	FE/CE CNPS 1B	10-550'; margins of dune lakes, known from only two sites (one in Mendocino County, one in SLO County); SLO County occurrence around Black, Twin, Jack, and Oso Flaco lakes, and along Black Lake Canyon south of study area.
San Luis mariposa lily (Calochortus obispoensis)	CNPS 1B	230-2200°; often in serpentine grasslands; restricted to SLO County in the vicinity of San Luis Obispo and Arroyo Grande; CNDDB occurrences north of study area.
Obispo Indian paintbrush (Castilleja densiflora ssp. obispoensis	CNPS 1B	30-1200°; grasslands; restricted to SLO County mostly in the vicinity of San Luis Obispo and Arroyo Grande; scattered CNDDB occurrences north of study area.
Brewer's spineflower (Chorizanthe breweri)	CNPS 1B	150-2400"; rocky or gravelly serpentine barrens, in chaparral, woodland, scrub, or coniferous forest; known from fewer than 20 occurrences between San Luis Obispo and Arroyo Grande in SLO County; a few scattered CNDDB occurrences north of study area.
Chorro Creek bog thistle (Cirsium fontinale var. obispoense)	FE/CE CNPS 1B	100-1100'; serpentine seeps; fewer than 20 occurrences restricted to SLO County including two CNDDB occurrences along Froom Creek northwest of study area (Pismo Beach quad).
La Grasiosa thistle (Cirsium loncholepis)	FPE/CT CNPS 1B	10-700°; margins of dune lakes; restricted to SLO and Santa Barbara counties; several CNDDB occurrences around Jack, Mud, Oso Flako, and other lakes south of study area as well as one occurrences in study area along east shore of lake at Oceano Memorial Park.
Surf thistle (Cirsium rhothophilum)	FSC/CT CNPS 1B	10-180°; dune scrub, restricted to SLO and Santa Barbara counties; three CNDDB occurrences south of study area around Oso Plako Lake.

**Table 3-12 (page 2)** 

SPECIES	STATUS	HABITAT/NOTES
Pismo clarkia	FE/CR	75-550'; ancient sand dunes just inland from coast in chaparral, woodland, and grasslands;
(Clarkia speciosa ssp. immaculate)	CNPS 1B	restricted to immediate vicinity of Arroyo Grande and Pismo Beach in SLO County; numerous CNDDB occurrences in immediate vicinity of study area.
Branching beach aster (Corethrogyne leucophylla)	CNPS 3	10-180'; coastal dunes and sandy openings in coniferous forest along central coast; CNPS occurrences in Oceano 7.5' quad.
Dune larkspur (Delphinium parryi ssp. blochmaniae)	FSC CNPS 1B	0-200°; rocky areas and dunes in maritime chaparral and coastal dunes, scattered sites along central and southern coast; CNDDB occurrences a few miles north and south of study area.
Beach spectaclepod (Dithyrea maritime)	FSC/CT CNPS 1B	10-150'; coastal dunes, dune scrub near the coast; known from fewer than 20 occurrences along central and southern coast; CNDDB occurrences near study area around Oso Flaco Lake and Pismo state beach.
San Luis Obispo dudleya (Dudleya abramsii ssp. murina)	CNPS 1B	200-950'; serpentine soils in chaparral and woodlands; restricted to SLO County in the vicinity of San Luis Obispo and Arroyo Grande; CNDDB occurrences north of study area.
Blochman's dudleya (Dudleya blochmaniae)	FCS CNPS 1B	10-1400'; open, rocky slopes, often serpentine, along central and southern coast; known from fewer than 20 occurrences including CNDDB sites south and east of San Luis Obispo.
Blochman's leafy daisy (Erigeron blochmaniae)	CNPS 1B	10-150'; coastal dunes, restricted to SLO and Santa Barbara counties; five CNDDB occurrences south of study area west of Santa Maria Valley, and near Jack, Lettuce and Oso Flaco lakes.
Indian Knob mountainbalm (Eriodictyon altissimum)	FE/CE CNPS 1B	225-850°; open, disturbed ridges of Pismo sandstone; restricted to two sites in the Irish Hill and Indianknob areas of SLO County, north of study area.
Mesa horkelia (Horkelia cuneata ssp. puberula)	FSC CNPS 1B	200-2500°; sandy and gravelly soils in chaparral, scrub, and woodland, along central and southern coast; CNPS occurrences in Pismo Beach and Arroyo Grande NE 7.5° quads.
Kellogg's horkelia (Horkelia cuneata ssp. sericea)	FSC CNPS 1B	30-600'; old dunes and sandhills in scrub, chaparral, and coniferous forest along central coast; two CNDDB occurrences six or seven miles south of study area.
Jones' layia (Layia jonesii)	FSC CNPS 1B	10-1200'; clay soils and serpentine outcrops in grasslands; restricted to SLO and Monterey counties including a few CNDDB occurrences south and east of San Luis Obispo.
San Luis Obispo County lupine (Lupinus ludovicianus)	FSC CNPS 1B	150-1600'; sandstone or open sandy soils in coastal chaparral and woodlands; restricted to SLO County including CNDDB occurrences north and east of study area.

**Table 3-12 (page 3)** 

SPECIES	STATUS	HABITAT/NOTES
Nipomo Mesa lupine (Lupinus nipomensis)	FPE/CE CNPS 1B	30-150'; back dunes with central dune scrub habitat; restricted to Nipomo Mesa, SLO County, south of study area.
Crisp monardella (Monardella crispa)	FSC CNPS 1B	30-400°; coastal dunes, dune scrub; restricted to SLO and Santa Barbara counties; several CNDDB sites in project area including one just south of Arroyo Grande Creek on dune ridges.
San Luis Obispo monardella (Monardella frutescens)	FCS CNPS 1B	30-600'; coastal dunes and dune scrub; restricted to SLO and Santa Barbara counties; known CNDDB occurrences within dune complexes in project vicinity.
Gambel's water cress (Rorippa gambelii)	FT/CE CNPS 1B	15-1000'; margins of dune lakes; currently restricted to four sites in SLO and Santa Barbara counties; CNDDB occurrences around Oso Flaco Lake, Twin Lake and Black Lake Canyon south of study area.
Abobe sanicle (Sanicula maritime)	FSC/CR CNPS 1B	90-750'; moist clay or serpentine seeps in grassland and chaparral habitats, restricted to fewer than 10 occurrences in SLO and Monterey counties, including a few CNDDB sites near San Luis Obispo approximately ten miles north of study area.
Black-flowered figwort (Scrophularia atrata)	FSC CNPS 1B	30-1500'; swales and in sand dunes with soils derived from sand and diatomaceous shales, in chaparral, dune, dune scrub, coastal scrub, and coniferous forest; restricted to SLO and Santa Barbara counties; CNDDB occurrences three to four miles northwest of study area.

1. Federal Status: FE = Federal Endangered; FT = Federal Threatened; FPE = Federal Proposed Endangered; FSC = Federal Species of Concern; State Status: CE = California Endangered; CT = California Threatened; CR = California Rare; California Native Plant Society (CNPS) Lists: CNPS 1B = plants rare, threatened or endangered over entire range; CNPS 3 = need more information to determine rarity/endangerment status.

Field information was also collected on ten reaches (R-1 through R-10) identified along the creek corridor. Unique or changing habitat conditions were noted within the individual reaches.

No intensive rare plant surveys or floristic inventories were conducted as part of the field survey. Instead, common plant species within each habitat type were noted for inclusion in descriptions of the habitat types. Potential habitat for rare plant species was identified by noting field conditions during the survey and identifying areas where there was potential habitat for any of the rare plants included in the target list (Table 3-12). In one case, these field surveys resulted in incidentally finding a rare plant, crisp monardella (*Monardella crispa*), in sand dunes within the study area, although not within the HCP boundaries.

### **Habitat Mapping**

Following completion of the field survey, mapped habitat polygons were drawn on a set of aerial photo base maps. Each polygon was identified using a two- to four-letter acronym (i.e., ACD = Active Coastal Dunes). A total of twenty different habitat types were mapped as discussed below. The hand-drawn vegetation maps were then digitized.

### 1.6.2 Survey Results

Results of the reconnaissance-level vegetation surveys are summarized below. Information compiled through these surveys included a general description of vegetation habitat types along the creek corridor, habitat and land-use characteristics within each of the 10 stream reaches included in the vegetation surveys, and a discussion of the potential occurrence and distribution of rare plant species occurring in the general vicinity of Arroyo Grande Creek.

### **Habitat Descriptions by Reach**

For vegetation surveys, the creek corridor was divided into ten (10) reaches identified as R-1 through R-10 (Figure 3-25). The boundaries of these reaches generally correlate with changes in vegetation, topography, or land use along the study corridor. A brief description of each reach including creek characteristics, slope, associated plant communities, and land use conditions is provided below.

**Reach 1 (R-1).** Reach 1 is approximately 1,000 feet (0.19 miles) long, from the edge of the coastline eastward. This portion of Arroyo Grande Creek traverses dune and beach habitat. The creek channel is flat and broad with a total elevation drop along this reach of less than 4 feet (<4 feet per 1,000 feet). Average channel width is 50 to 60 feet (high water mark). The channel is bordered by a levee along the north side. Within this area, there is a straight to slightly meandering stream channel 30 to 40 feet wide with an average depth of one to two feet in summer. Channel substrate consists of sand and deposited silt and mud. The small floodplain terraces bordering the channel support stands of freshwater marsh and occasional small arroyo willows. The limited development of riparian and freshwater marsh habitat may be due to the combination of sand substrate and tidal fluctuations that occasionally flood this section of the creek.

Surrounding lands consist of dune habitats with intermixed urban development. The area south of the creek corridor supports central foredunes (near the coast) and central dune scrub (away from the coast). There is a low-lying area adjacent to the creek that supports marginal freshwater marsh vegetation. To the north of the creek are open water dune ponds with pockets of freshwater marsh. The upland areas around the ponds support arroyo willow riparian forest and central foredunes. There are residential housing developments east and west of the dune ponds.

**Reach 2 (R-2).** Reach 2 is approximately 6,000 feet (1.14 miles) long, from Reach 1 to a road crossing (22<sup>nd</sup> Street Bridge) just east of the Southern Pacific Railroad line. Total elevation drop is about 25 feet (about 4 feet per 1,000 feet). The creek channel along most of this reach is bordered by levees on both sides. Channel morphology is similar to Reach 1 except that the stream channel is narrower (20 to 25 feet wide) with more meandering. Average depth in summer is less than one foot. Channel substrate consists of a mix of sand, gravel, and mud. Riparian vegetation has been cleared along this reach except for the western end which supports dense to intermittent stands of arroyo willow riparian forest along both banks (especially the southern bank). The floodplain terraces bordering the stream channel support a fringe of freshwater marsh along the water's edge and more marginal wetland species and ruderal weeds along the upper terrace. Marsh vegetation occurs in dense to intermittent stands intermixed with unvegetated to sparsely vegetated sand and gravel bars.

Most surrounding lands have been converted from natural habitat to developed areas (including a small airport and sewage treatment plant north of the creek), and agricultural lands (cropped fields and horse pastures). The western end of the reach, south of the creek, remains as natural habitat. Dense arroyo willow riparian forest occurs immediately adjacent to the creek, behind which is a tall dune complex with active dunes fringed by mixed central foredune and central dune scrub habitats. A small, tributary creek (original channel of Los Berros Creek) flows down Cienega Valley and joins Arroyo Grande Creek along this reach. It flows through the arroyo willow riparian forest and is also bordered by a small stand of Bishop pine/Monterey cypress forest. Two small, open water ponds along the course of this drainage appear to be remnant dune ponds.

**Reach 3 (R-3).** Reach 3 is approximately 8,000 feet (1.52 miles) long and extends from Reach 2 to approximately 1,000 feet north of the confluence of Los Berros Creek and Arroyo Grande Creek. Total elevation drop is about 35 feet (4.4 feet per 1,000 feet). Riparian vegetation is cleared along the entire reach. Channel morphology, substrate, and vegetation are similar to the upper portion of Reach 2.

Surrounding lands have been almost entirely converted to croplands and residential housing developments. The steep slopes of the bluffs bordering the 100-year floodplain of Arroyo Grande Creek to the southeast support central coastal scrub, coast live oak forest, and stands of eucalyptus forest. Los Berros Creek, which flows into Arroyo Grande Creek from the southeast, has similar channel morphology and vegetation as Arroyo Grande Creek though total channel width (high water mark) is somewhat smaller (average 30 to 40 feet wide).

**Reach 4 (R-4).** Reach 4 is approximately 6,000 feet (1.14 miles) long, from Reach 3 to the Traffic Way crossing of Arroyo Grande Creek 600 feet east of Highway 101. Total elevation drop is about 35 feet (5.8 feet per 1000 feet). Channel morphology begins transitioning from this reach upstream to a steeper, more deeply cut channel with steep banks and a narrower total channel width. This transition is reflected in the change in channel slope and a distinct change in vegetation. Beginning with this reach and continuing nearly all the way to the base of Lopez

Dam, the creek supports dense central coast riparian forest. There is limited floodplain development immediately adjacent to the creek with little or no freshwater marsh along the creek edge. Understory vegetation is a dense mix of riparian-associated shrubs and herbs.

Surrounding habitat along this reach is agricultural croplands (southeast of the creek) and residential housing developments (northwest of the creek) along the bottomlands (100-year floodplain) of Arroyo Grande Valley. Hillsides to the northwest support dense residential development. Hillsides to the southeast support primarily non-native annual grasslands with pockets of coast live oak woodland. There are scattered residential housing developments within the grasslands. Highway 101 with associated commercial developments crosses this reach.

**Reach 5 (R-5).** Reach 5 is approximately 6,750 feet (1.28 miles) long, from Traffic Way to approximately 2,750 feet northeast of the junction of Huasna Road and Route 227. Total elevation drop is about 40 feet (5.9 feet per 1,000 feet). Channel morphology and associated riparian vegetation is similar to Reach 4.

As with Reach 4, the flat terraces of the 100-year floodplain have mostly been converted to agriculture and urban/suburban development. Hillsides to the north support dense residential development while hillsides to the southeast are mostly undeveloped and support non-native annual grassland with pockets of coast live oak forest and woodland.

**Reach 6 (R-6).** Reach 6 is approximately 7,250 feet (1.37 miles) long, from Reach 5 to approximately 1,000 feet northeast of the Huasna Road crossing over Arroyo Grande Creek. Total elevation drop is about 40 feet (5.5 feet per 1,000 feet). The creek channel along this reach is deeply incised with many meanders. The upper banks support a dense, narrow corridor of riparian forest.

Surrounding land use begins to change along this reach. The 100-year floodplain is converted mostly to agriculture with little residential development. Hillsides to the northwest are less intensively developed with scattered rural properties instead of dense residential developments. The hillsides to the southeast are undeveloped grasslands, central coast scrub, and live woodland and forest communities.

**Reach 7 (R-7).** Reach 7 is approximately 16,750 feet (3.17 miles) long, from Reach 6 to a couple hundred feet east of the Orcutt Road junction. Total elevation drop is about 120 feet (7.2 feet per 1,000 feet). The creek channel is deeply incised and meandering with a dense, narrow corridor of riparian forest.

While the 100-year floodplain is converted to agriculture (mostly row crops), surrounding hillsides have only scattered rural developments and a few pockets of more intensive development. Most native habitat is intact or only partially fragmented. Dominant habitats include central coast scrub, coast live oak woodland and forest, and annual grasslands. The Lopez Terminal reservoir is located at the eastern end of the reach near the intersection of Lopez Drive and Orcutt Road.

**Reach 8 (R-8).** Reach 8 is approximately 6,000 feet (1.14 miles) long, from Reach 7 to just past Biddle Regional Park. Total elevation drop is about 40 feet (6.7 feet per 1,000 feet). The terrain becomes much more rugged and remote along this reach. While the creek channel has a similar slope and morphology, the adjacent 100-year floodplains are more restricted and less developed. Most of the floodplain is undeveloped native riparian habitat, especially within Biddle Regional Park. Where native floodplain vegetation remains, the riparian corridor is much broader, with dense growth along the immediate creek banks and increasingly open vegetation further out on the floodplains.

Surrounding hillsides, north and south of the floodplain, are largely undeveloped. The predominant habitat is non-native annual grassland with pockets of central coastal scrub and coast live oak woodland. Some hillside areas north of the floodplain have been developed as vineyards.

**Reach 9 (R-9).** Reach 9 is approximately 4,250 feet (0.80 miles) long, from Reach 8 to just past the cutoff to Lopez Dam Road. Total elevation drop is about 30 feet (7.1 feet per 1000 feet). As with Reach 8, this reach has a deeply incised creek channel with a restricted floodplain. Since it is not protected within a park, the floodplain has been converted to agriculture. Surrounding hillsides are undeveloped with similar habitats as Reach 8.

**Reach 10 (R-10).** Reach 10 is approximately 3,000 feet (0.57 miles) long, from Reach 9 to the base of Lopez Dam. Total elevation drop is about 40 feet (13.3 feet per 1000 feet). The slope along this reach becomes much steeper. The creek channel is in a fairly deep canyon with restricted floodplain and adjacent steep slopes supporting mixed woodland habitat. The reach ends at the base of Lopez Dam. This area, including the dam face and adjacent creek bottom, supports disturbed, ruderal habitats with many weedy plant species. Surrounding hillsides are dominated by central coastal scrub habitat with interspersed pockets of coast live oak forest and woodland, and non-native annual grassland. The scrub habitat also begins transitioning to a more interior coastal chaparral with manzanita, toyon, and buckbrush shrubs.

#### **Rare Plants**

Searches of CNDDB (1999) and CNPS rare plant database (Skinner and Pavlik 1994; electronic update 1999) identified numerous rare plant species with potential to occur in the vicinity of Arroyo Grande Creek (Figure 3-26). This is due to the many specialized habitats in the region, most of which are associated with unique soils or geologic formations. In addition, many of the rare plants have very limited ranges, often restricted to San Luis Obispo County or even the ten-mile radius around Arroyo Grande Creek. Again, this is due to the restricted extent of the unique soils and geologic formations supporting the rare plants.

The open dunes and dune scrub habitats (active coastal dunes - ACD), central foredunes (CFD), and central dune scrub (CDS)) along the immediate coast provide potential habitat for several rare plants including surf thistle, branching beach aster, dune larkspur, beach spectaclepod, Blochman's leafy daisy, Nipomo Mesa lupine, crisp monardella, San Luis Obispo monardella, and black-flowered figwort (see Table 3-12 for scientific names of these and other rare plants discussed below). These species have potential to occur in the dune complexes and dune scrub habitat in the westernmost portion of the study area. During the reconnaissance field survey, crisp monardella was observed on a dune ridge in the study area approximately 500 feet south of Arroyo Grande Creek and approximately 0.75 miles inland from the coast.

In some back dune areas, there are dune lakes (also called dune slack ponds). These unique and rare wetland habitats provide potential habitat for several rare plants including marsh sandwort, La Grasiosa thistle, and Gambel's watercress. Most recorded occurrences for these species in the region are around the dune lakes a few miles south of Arroyo Grande Creek such as Jack Lake, Lettuce Lake, Oso Flako Lake, Black Lake, and others. The dune ponds and lakes immediately north and south of Arroyo Grande Creek appear to be artificially created or enhanced by levees, but provide low to moderate potential habitat for these rare plants. Within the study corridor, a recorded population of La Grasiosa thistle is along the eastern shore of the large lake at Oceano Memorial Park.

Inland from the coast, are ancient dune formations, old sand hills, and consolidated sandstone and shale outcrops providing potential habitat for several rare plants including Santa Margarita manzanita, sand mesa manzanita, Well's manzanita, Pismo clarkia, Indian Knob mountainbalm, mesa horkelia, Kellogg's horkelia, and San Luis Obispo County lupine. These unique soil types and rock outcrops extend from near the coast to beyond Lopez Lake. Sand mesa manzanita, Well's manzanita, Pismo clarkia, and Kellogg's horkelia occur near the coast around Arroyo Grande. Indian Knob mountainbalm, Mesa horkelia and San Luis Obispo County lupine occur farther inland. Santa Margarita manzanita, associated with shale outcrops, has CNDDB occurrences near the coast and farther inland just east of Lopez Lake. Of these species, Well's manzanita and Pismo clarkia have recorded CNDDB occurrences in or adjacent to the study corridor and numerous additional occurrences north and south of the study corridor. Potential habitat in the study area for all the species listed above occurs on hillsides bordering the Arroyo Grande Creek Valley where sandstone outcrops and sandy soils exist. These species would not occur on the 100-year floodplain terraces bordering Arroyo Grande Creek since these are alluvial soils deposited from upstream rather than sandy soils deposited along the coast and uplifted through time.

Scattered serpentine outcrops and areas with serpentine-derived or heavy clay soils near Arroyo Grande Creek provide potential habitat for several rare plants including San Luis mariposa lily, Brewer's spineflower, Chorro Creek bog thistle, San Luis Obispo dudleya, Blochman's dudleya, Jones' layia, and adobe sanicle. Only San Luis mariposa lily and Brewer's spineflower have CDNNB occurrence records in the vicinity, both concentrated north of the project area. Potential habitat for these species in the study area occurs on hillsides bordering Arroyo Grande Creek Valley where serpentine outcrops exist. These species would not occur on the 100-year floodplain terraces bordering Arroyo Grande Creek since these are non-serpentine alluvial soils.

The non-native annual grasslands provide potential habitat for one rare plant species, Obispo Indian paintbrush. This species is restricted to San Luis Obispo County between Arroyo Grande and San Luis Obispo across an elevation range of 30 to 1,200 feet. There are no CNDDB occurrence records for this species but the annual grassland habitats on hillsides in the project vicinity, especially those north of Arroyo Grande Creek, provide potential habitat for this species.

#### 1.7 WILDLIFE

Lopez Reservoir and Arroyo Grande Creek support a diverse assemblage of wildlife species (SAIC 2000). Wildlife species in the area, particularly in the less developed upper watershed, include mule deer, coyote, gray fox, striped skunk, raccoon, and bobcat, cottontail rabbit, dusky-footed wood rat, deer mouse, and California pocket mouse. Other species in upland areas near Lopez Reservoir include California quail, California towhee, California thrasher, and wren tit, western toad, coastal western whiptail, California horned lizard, and California legless lizard. Oak woodlands in the area provide habitat for salamanders, Pacific tree frogs, acorn woodpecker, western scrub jay, house wren, red-tailed hawk, red-shouldered hawk, Cooper's hawk, and American kestrel. Pocket gophers and ground squirrels are common in surrounding grasslands.

Lopez Reservoir provides habitat for wintering waterbirds such as the common loon, eared grebe, Western grebe, double-crested cormorant, mallard, gadwall, pied-billed grebe, American coot, green-winged teal, bufflehead, ruddy duck, great blue heron, green heron, black-

crowned night heron, snowy egret, and great egret (SAIC 2000). Several of these species breed on the lake as well, including pied-billed grebes, American coot, mallards, and ruddy ducks. The osprey and bald eagle are also regular winter visitors to the lake but their numbers are low.

Riparian woodlands and other habitats along Arroyo Grande Creek downstream of Lopez Dam (see Section 3.6) provide habitat for many of the same species observed in the upland habitat including mule deer, coyote, bobcat, cottontail rabbit, raccoon, gray squirrel, deer mouse, muskrat and California pocket mouse. Arroyo Grande Creek, particularly the reach from Biddle Park upstream to Lopez Dam, supports a population of beaver. The Arroyo Grande Creek corridor also provides habitat for a variety of songbirds and raptors. Further downstream near the lagoon, wading birds (e.g., herons and egrets), shorebirds (black-necked stilts and American avocets), and gulls have been observed. Reptiles and amphibians in the Arroyo Grande Creek corridor include the Southwestern pond turtle, gopher snake, western terrestrial garter snake, Pacific tree frog, western toad, California red-legged frog and bullfrogs.

A search of the California Natural Diversity Database within a five and 10-mile radius of Arroyo Grande Creek showed the presence of a variety of sensitive plant and wildlife species within the area (Figure 3-26). Both the California red-legged frog, listed for protection under the Federal Endangered Species Act as a threatened species, and steelhead trout, listed as a threatened species under the Federal Endangered Species Act, were identified in the database search and have been documented within Arroyo Grande Creek. Surveys of Arroyo Grande Creek in 1996 documented California red-legged frogs near Lopez Dam and at Cecchetti Road (Alley 1996). Surveys of Arroyo Grande Creek in 1996, however, found no suitable habitat for the Arroyo toad.

### **1.8** FISH

A variety of resident fish species inhabit Lopez Reservoir and Arroyo Grande Creek, in addition to migratory steelhead which spawn and rear within the creek downstream of Lopez Dam. Lopez Reservoir provides habitat for channel and white catfish, brown bullhead, smallmouth and largemouth bass, black crappie, bluegill, red ear and green sunfish. CDFG stocks Lopez Reservoir each winter with catchable trout from the CDFG Fillmore Hatchery, and the reservoir supports an active recreational fishery.

Fishery studies conducted within Arroyo Grande Creek downstream of Lopez Dam include electrofishing surveys by Alley (1997), and the California Department of Fish and Game (2000). These electrofishing surveys showed that steelhead, speckled dace, prickly sculpin, stickleback, California roach, brown bullhead, largemouth bass, and bluegill inhabit Arroyo Grande Creek.

Figure 3-26	

Additional fishery surveys, using direct observation by snorkeling, were conducted during the fall 2000 as part of the Lopez Dam Seismic Remediation Project (SAIC 2000). The snorkeling surveys (SAIC 2000) showed that both young-of-the-year and yearling steelhead were inhabiting the creek, although the estimated density varied substantially among reaches and habitat units surveyed. Steelhead densities observed during the snorkel surveys were substantially greater in several habitats surveyed between the gravel pit pool and dam, than further downstream within Arroyo Grande Creek.

Electrofishing surveys within the creek found young-of-the-year (less than 75 mm) and older (greater than 75 mm) steelhead. The presence of young-of-the-year steelhead demonstrates that successful spawning and reproduction has occurred within the creek in recent years. Adult steelhead have also been observed within Arroyo Grande Creek, and have been caught within the creek in recent years by recreational anglers. CDFG recovered two steelhead in Arroyo Grande Creek in early 1999 when portions of the stream were dewatered after downstream releases were terminated (per the historical release protocol). The intensive electrofishing survey in September 1996 by Alley (1997) provided information on juvenile steelhead densities within various reaches of the creek, as summarized in Table 3-13. The density of steelhead smolts (greater than 75 mm), during the September 1996 surveys, ranged from 0 to 8.3 steelhead per 100 feet of creek.

Table 3-13. Juvenile steelhead densities observed within Arroyo Grande Creek during electrofishing surveys conducted in 1996. (Source: Alley 1997).

Reach	Description	Density (num	ber of steelhea	d per 100 feet)
	of Reach	<75 mm	>75 mm	<b>Both Sizes</b>
2	Adjacent to Airport	0	0	0
3	Above Highway 1 Bridge	0.5	6.3	6.8
4	<b>Above Henry Grieb Bridge</b>	5.9	7.7	13.7
5	Above Downtown Park	0	6.1	6.1
6	Above Diversion Dam	1.6	8.3	9.9
6	Above Strothers Park	2.2	7.9	10.1
7	Ben about Huasna Road	13.0	1.5	14.5
7	Above Cecchetti Road	2.4	4.5	6.9
7	<b>Below Treatment Plant</b>	8.8	3.6	12.4
8	Biddle Park below Road	22.5	2.7	25.2
9a	Above Biddle in Forest	20.6	5.2	25.8
9b	<b>Treeless Pennington</b>	0	0	0
9b	<b>Upper Pennington Property</b>	0	0	0
10	Above Gravel Pit Pool	0	0.6	0.6

Based upon observations of steelhead densities in other creek systems (e.g., Pajaro, Soquel, and San Lorenzo creeks and smaller coastal streams in Santa Cruz County), Smith (1982) as reported by Alley (1997) identified the following criteria for classifying steelhead smolt densities:

#### CRITERIA USED TO CLASSIFY JUVENILE STEELHEAD

#### DENSITIES OBSERVED WITHIN ARROYO GRANDE CREEK

	Density (No/100 ft) of Smolt-Size (>75 mm)
Classification	Steelhead
Very Poor	<2
Poor	2-4
Below Average	4-8
Fair	8-16
Good	16-32
Very Good	32-64
Excellent	>64

Source: Smith 1982, cited in Alley 1997

Based on these criteria and the smolt-sized steelhead densities observed during September 1996, steelhead abundance for fish less than 75 mm within Arroyo Grande Creek ranges from very poor to good. Densities of yearling size juvenile steelhead (> 75 mm) ranged from very poor to fair. Of the sites within the creek where yearling-sized and larger steelhead were collected, the average density per site was 4.8 fish per 100 feet (below average), ranging from 0.6 (Reach 10) to 8.3 (Reach 6) steelhead per 100 feet.

These electrofishing surveys are consistent with habitat quality ratings and with the observation that quality and availability of suitable habitat for steelhead spawning and juvenile rearing limit abundance of steelhead within Arroyo Grande Creek. These observations are also consistent with the finding that adult steelhead migrate into Arroyo Grande Creek and successfully spawn, although hatching success and juvenile survival of steelhead have not been determined for the creek.

Tidewater goby, an endangered species under the Federal Endangered Species Act, occur in a number of lagoons along the Central California coast. Tidewater goby were not identified in the California Natural Diversity Database within Arroyo Grande Creek. Tidewater goby have been collected in Pismo Creek and in the past from San Luis Obispo Creek. Tidewater goby were not collected from Arroyo Grande Creek in September 1996 by Alley (1997).

#### 1.9 LIFE HISTORY OF STEELHEAD AND RED-LEGGED FROG

#### 1.9.1 Steelhead (Oncorhynchus mykiss)

In August 1997, steelhead were listed as a threatened species in Arroyo Grande Creek under the Federal Endangered Species Act (ESA). NOAA Fisheries identified 10 geographic Evolutionary Significant Units (ESUs) within the steelhead's range, six of which are in California. Steelhead populations were grouped into ESUs based on genetic similarity and similarity in life history brought on by rainfall patterns and topography. The Arroyo Grande Creek steelhead population was included in one of the four ESUs with threatened status, the

South-Central California Coastal ESU. The threatened listing means steelhead in the ESU will likely become endangered in the foreseeable future without improved conditions. The South-Central California Coastal ESU includes watersheds from the Pajaro River in the north to (but not including) the Santa Maria River in the south. The ESU includes the Salinas, Carmel, Big Sur and Little Sur rivers as well as significant creeks such as Arroyo de la Cruz and Santa Rosa creeks near Cambria.

According to NOAA Fisheries, abundance of adult steelhead in the South-Central California Coast ESU declined from a historical high abundance of 25,000 returning adults to fewer than 500 fish currently. However, neither the historical estimate nor the present status of the steelhead population within the ESU has been substantiated through comprehensive field surveys.

To the north of the South-Central California Coast ESU is the Central California Coast ESU where steelhead were also listed as threatened. This ESU extends from the Russian River in the north to Aptos Creek in the south, and includes the Napa River, other San Francisco Bay streams, the San Lorenzo River and Soquel Creek. The ESU south of the South-Central Coast unit is the Southern California ESU, where steelhead were listed as endangered. This ESU extends from the Santa Maria River in the north to Malibu Creek, north of Los Angeles, in the south, and includes the Santa Ynez, Ventura, and Santa Clara rivers. Endangered status indicates the species is at risk of extinction in the foreseeable future if conditions do not improve.

In August 2000, NOAA Fisheries issued protective regulations under Section 4(d) of the ESA. The 4(d) regulations apply only to steelhead ESUs with threatened status. Under the threatened listing, NOAA Fisheries has legal flexibility to work with state and local governments to allow activities, which may result in incidental take of the protected species, an option not available for a species with endangered status.

NOAA Fisheries had previously designated critical habitat for steelhead including Arroyo Grande Creek downstream of Lopez Dam. In September 2003, in compliance with a federal court order NOAA Fisheries withdrew the critical habitat designation for Central California Coast steelhead.

### **Steelhead Ecology**

Adult steelhead enter creeks in the winter, usually after the first substantial rainfall, and move upstream to suitable spawning areas. Spawning can occur in winter or spring, generally in riffle areas with clean coarse gravel. During spawning, the female steelhead clears and cleans a depression in the gravel (redd) where eggs are deposited, fertilized, and incubate until hatching. After the eggs hatch, fry emerge from the gravel and disperse through the creek, typically occupying shallow low-velocity areas along stream margins. Juvenile steelhead often move to deeper pools and higher velocity areas as they grow, and remain in freshwater for one to two years before migrating to the ocean. Downstream movement of adults after spawning and juveniles migrating to the ocean usually occurs from March through May, depending on stream flow conditions. Adults can spawn more than once, although most do not spawn more than twice.

Optimal habitat for steelhead trout throughout its range on the Pacific Coast is characterized by clear, cold water, abundant instream cover, well-vegetated stream banks,

relatively stable water flow, and a 50:50 pool to riffle ratio. Pool-to-riffle ratios between 40:60 and 60:40 provide the most productive habitat for steelhead. Although suitable water temperatures for steelhead in California are considered to range from 10 to 20 C, southern steelhead have been observed in streams with water temperatures up to approximately 25.5 C during summer and early fall. The distribution of habitat types (pool, riffle, run) in Arroyo Grande Creek during 1999 and 2000 is shown in Figure 3-27.

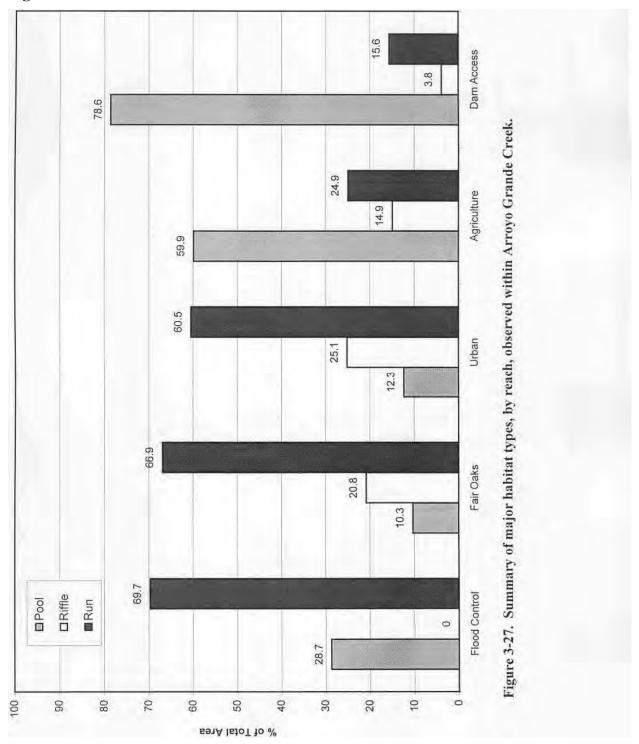
A well-developed riparian corridor is considered an essential component in southern steelhead streams. This plant community inhibits erosion of stream banks during high flows, maintains lower stream temperatures, and provides organic input to the stream. Suitable spawning gravels are 0.5 to 3 inches in diameter, 8 inches in depth or more, not heavily compacted, and have low amounts of sand or silt; however, steelhead can successfully spawn in gravels not meeting these characteristics. Good rearing habitat contains low current velocities (such as behind boulders or other velocity barriers) and good cover (e.g., undercut banks, logs or brush, surface turbulence). Cobble embeddedness (amount of sediment surrounding rocky substrate) is a measure of shelter availability for aquatic insects (food for fish) and young fish. At an embeddedness above 35 percent, rearing habitat quality decreases substantially. Embeddedness also indirectly evaluates habitat suitability for incubation of fish eggs and for salmonid overwintering.

Streamflow within the southern extent of steelhead range varies seasonally and annually. In central and southern California coastal drainages, droughts of one or more years can cause intermittent flow in late summer and fall with reductions in pool depths, reducing the quality and quantity of available habitat. Although southern steelhead can withstand substantial seasonal and annual fluctuations in stream flow and other physical conditions, prolonged drought can result in substantial mortality to juvenile fish.

**Migration.** Adult steelhead in small coastal streams tend to migrate upstream from the ocean after several prolonged storms when the sand bar at the creek mouth has been breached. The migration seldom begins earlier than December and may extend into May if late spring storms develop. Most adult migration and spawning likely occurs during the wettest months, January through March. Many of the earliest migrants are smaller than those entering the stream later in the season. Adult fish may be blocked in their upstream migration by bedrock falls, shallow riffles and, rarely, major logjams. Man-made objects such as culverts, gauging stations, bridge abutments and dams are often significant migration impediments and/or barriers. Some barriers may completely block upstream migration, but many barriers in coastal streams are passable at higher streamflows (impediments). If the barrier is not absolute, some adult steelhead are able to pass in most years, since they can time upstream movements to match peak flow conditions.

As part of habitat surveys within Arroyo Grande Creek, information was gathered on barriers and impediments to steelhead migration. Fish passage impediments include the low-flow road crossing adjacent to the airport within the flood control reach, the Arroyo Grande stream gage, and road crossing/culverts at both Cecchetti Road and Biddle Park.

Figure 3-27



Lopez Dam is an impassable barrier to steelhead migration. Surveys at the low-flow road crossing showed, based on channel cross-sectional geometry, that steelhead migration criteria of a depth of 0.6 feet or more, for 25 percent of the wetted channel width, and a continuous section with depth greater than or equal to 0.6 feet for 10 percent of the wetted width would be met at a flow of approximately 30 cfs. The low-flow road crossing is located downstream within the flood control channel and, therefore, steelhead passage would benefit not only from releases at Lopez Dam but also from a significant contribution of tributary inflow to Arroyo Grande Creek (e.g., Tar Spring Creek) that would benefit steelhead migration and improve passage. In addition, the low-flow road crossing is approximately 20 feet wide, and could be modified to accommodate steelhead passage at flows lower than those under current conditions.

Additional surveys at seven transect locations within the creek channel evaluated changes in stage-discharge relationships to estimate steelhead passage flows. These measurements indicated that steelhead passage criteria would be met at flows from 10 to 20 cfs. The frequency of occurrence and duration of passage opportunities that met or exceeded 20 cfs at the Arroyo Grande gage (Figure 3-2), before and after construction of Lopez Dam, were compared (Figures 3-28 through 3-30). Pre-dam hydrology steelhead passage opportunities were greatest during December and February, while under post-dam hydrologic conditions the greatest frequency of passage opportunities occurred in January and March. Passage opportunities occurred in eight out of 28 years under pre-dam hydrologic conditions, and in 17 out of 28 years under post-dam hydrologic conditions. Passage conditions were not met in 10 years under pre-dam, and 11 years under post-dam hydrologic conditions. When passage opportunities did exist the duration of passage events (days) showed a trend of greater frequency of migration events from 7-29 days, and 30-59 days under post-dam conditions, with a greater frequency of longer migration opportunities (60 days or more) under pre-dam hydrologic conditions. Operation of Lopez Reservoir affects the seasonal occurrence and duration of steelhead passage events. However, these analyses must be viewed with caution since hydrologic conditions within the Arroyo Grande Creek watershed during the pre- and post-dam periods used in these comparisons are not directly comparable.

Additional observations were made as part of the habitat surveys within Arroyo Grande Creek to characterize the passage impediment caused by the Arroyo Grande stream gage. Observations and measurements were made at the stream gage at flows of 14 to 37 cfs. At 14 cfs, the pool downstream of the gage was 5-6 feet deep, and 1.1 times the 4.8-foot jump height at the gage. At 37 cfs the pool depth was increased about 0.25 feet, and was 1.2 times the height of the 4.6 jump. Average velocity on the weir crest was 2.7 ft/sec at 14 cfs, and 3.8 ft/sec at 37 cfs. Water velocities were within the swimming ability of adult steelhead for passage. The pool depth was close to, but did not meet, the criteria (1.25 times the height of the jump) commonly used for steelhead passage. Presently, NOAA Fisheries recommends a criterion of 1.5 times the jump height for passage impediments such as that caused by the Arroyo Grande stream gage. Under current conditions, it appears adult steelhead migration would be impeded by the stream gage. However, upstream passage would be possible under current conditions at higher flow rates (37 cfs or greater based upon these observations). As streamflow increases substantially (e.g., 300-400 cfs) water velocities across the weir crest may also impede upstream adult migration.

**Figure 3-28** 

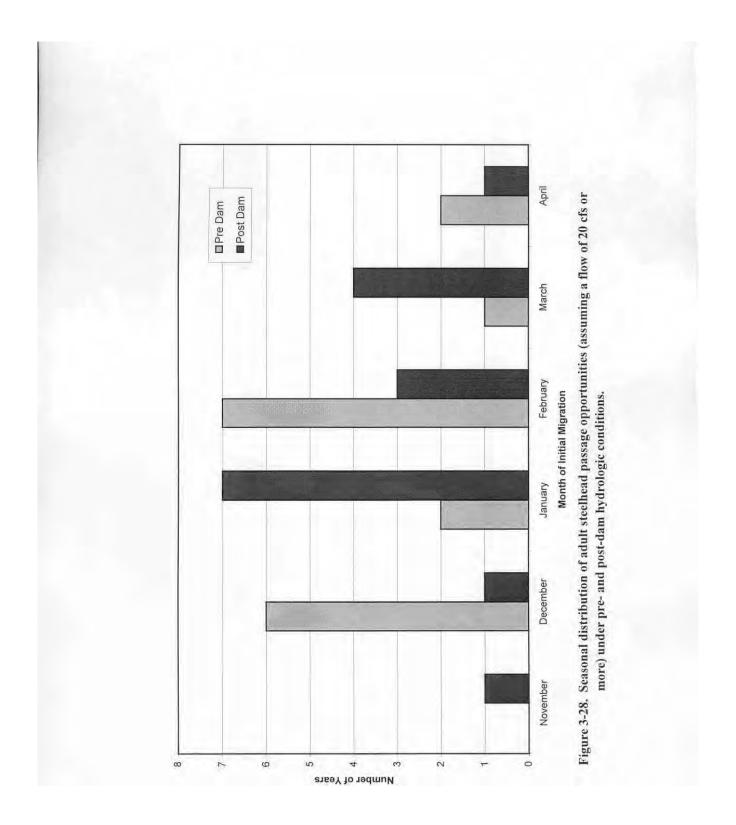


Figure 3-29

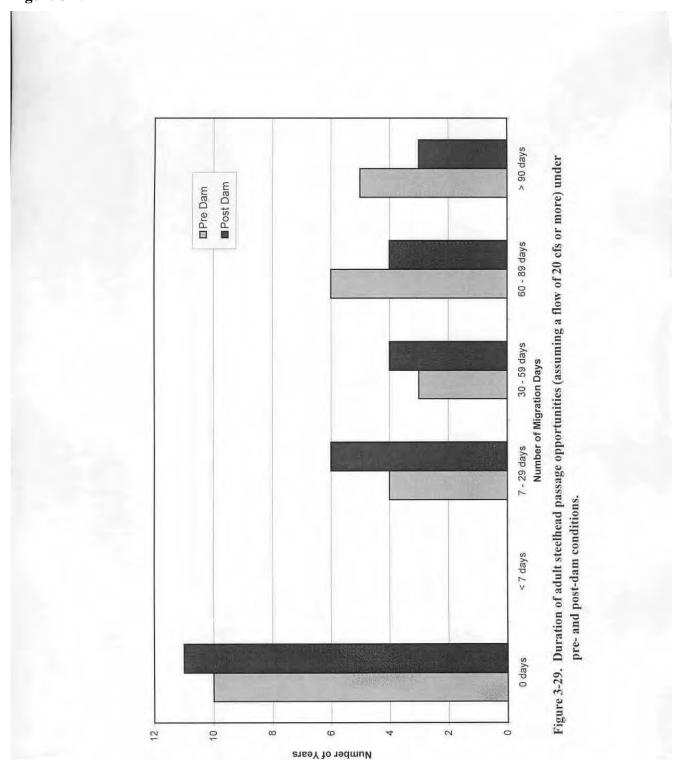
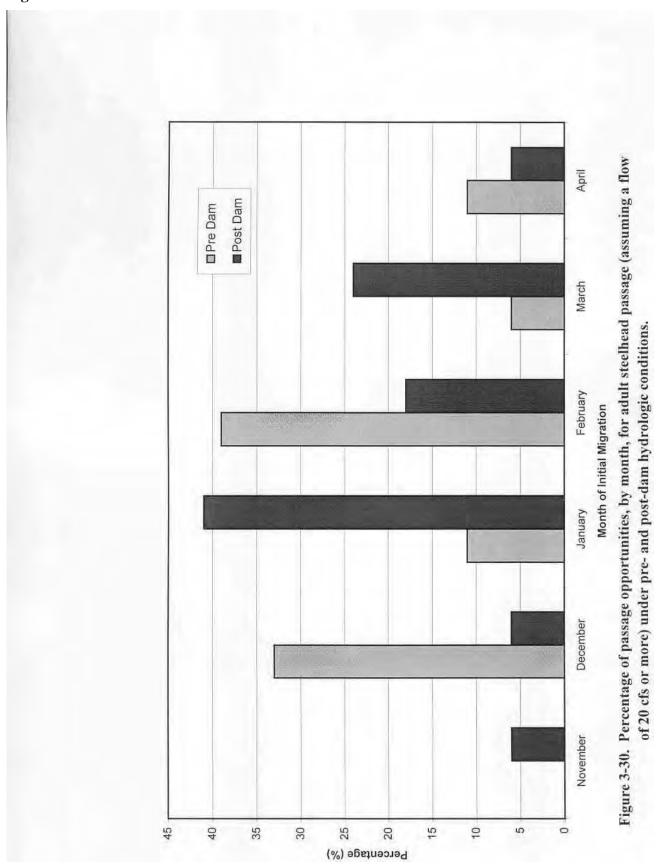


Figure 3-30



Culverts at the Cecchetti Road crossing are a passage impediment for steelhead migration. The road crossing has a single six-foot diameter corrugated steel culvert. On April 14, 2000, the culvert carried approximately 15 cfs. Tail water elevation was approximately 1.5 feet above the downstream culvert, with a water depth of approximately 1.4 feet at the upstream end of the culvert. Mean velocity at the culvert outlet was approximately 2.5 ft/sec. It was concluded that the culvert would be passable at a flow of 15 cfs, and may be passable at flows as low as 5 cfs. The culvert grade is fairly steep and streambed material has accumulated at the upper end of the culvert. Under high streamflow conditions, velocities in the culvert may be a passage impediment for migrating steelhead, and the hydraulic capacity of the culvert may be impeded by bed-load transported material and debris accumulations.

Corrugated metal pipe culverts have also been installed at the Arroyo Grande Creek road crossing at Biddle Park. Five 5.5-foot diameter, 50-foot long culverts have been installed at the road crossing. They have been slightly compressed horizontally and have maximum widths from 6.2 to 6.4 feet, with maximum depths from 4.5 to 4.7 feet. The central culvert has the lowest invert elevation and the outer two culverts have the highest invert elevations. None of the culverts are embedded in the streambed. The center culvert would provide the best passage conditions over the greatest range of flows. During field measurements at a flow of approximately 5 cfs, maximum water depth at the center culvert was 0.36 feet at the lower end, and 0.76 feet at the upper end. Generally accepted minimum depth for upstream migration of steelhead is approximately 0.6 feet, although current NOAA Fisheries criterion for non-embedded culverts is 12 inches for adult steelhead. It was estimated that a flow of 20-25 cfs would meet the 0.6-foot depth criterion within the center culvert. Water velocity was not found to be a significant factor affecting steelhead passage at the Biddle Park culverts.

Smolts (young steelhead physiologically transformed in preparation for ocean life) in local coastal streams tend to migrate downstream to the lagoon and ocean in March through June. In streams with lagoons, young-of-the-year fish may migrate downstream in late spring and early summer to spend several months in highly productive lagoon habitat and grow rapidly. In some small coastal streams, downstream migration can occasionally be blocked or restricted by low flows, due primarily to heavy streambed percolation near wells or early seasonal stream diversions. Early closure of lagoons by sandbars may adversely affect out-migration of smolts.

**Spawning.** Steelhead require spawning gravels (from 0.5 to 3-inch diameter) having a minimum of fine material (sand and silt) mixed with them and with good flows of clean water moving over and through them. Increases in fine materials from sedimentation, or cementing of gravels with fine materials, restrict water and oxygen flow through the redd (nest) to the fertilized eggs. These restrictions increase egg mortality. In many local streams, steelhead utilize substrates for spawning with high percentages of coarse sand, which probably reduces hatching success. Large woody debris forms depositional sites for gravel and spawning habitat.

Steelhead that spawn earlier in the winter than others in the population are more likely to have their redds scoured out or buried by sediment deposited during winter storms. Steelhead spawning success during much of the winter may be limited by scour from winter storms in some coastal streams. Unless hatching success has been severely reduced, survival of eggs and larvae is usually sufficient to saturate the limited available rearing habitat in most small coastal streams. Production of young-of-the year fish is related to spawning success, which depends on the quality of spawning conditions and ease of spawning access to upper stream reaches, where spawning conditions are generally better.

**Rearing Habitat.** Except in streams with high summer streamflow and/or high food production (greater than 0.2 to 0.4 cubic feet per second per foot of stream width), most juvenile steelhead require two summers of residence before reaching smolt size. In productive systems with suitable water temperature and food availability, a high proportion of steelhead require only one summer of residence before reaching smolt size. Juvenile steelhead are identified as young-of-the-year (first year) and yearlings (second year). The slow growth and often two-year residence time of many juvenile steelhead indicate that the year class can be adversely affected by low streamflows or other problems during either of the two years of freshwater residence.

Young-of-the-year steelhead growth and survival appears to be regulated by available insect food and water temperatures. Escape cover (hiding areas provided by undercut banks, large rocks not buried or embedded in finer substrate, surface turbulence, etc.) and water depth in pools, step-runs and riffles are also important, especially for larger fish. Pool and step-run habitats are the primary rearing areas for steelhead in summer, with pools most important to larger fish. The deeper a pool is and the more cover it has, the more habitat value it has. Higher streamflow enhances food availability, surface turbulence and habitat depth, all factors that increase steelhead densities and growth rates.

Densities of yearling steelhead are frequently regulated by water depth and the amount of escape cover that exists during low-flow periods of the year (June-October). In most small coastal streams, a maintenance habitat provided by depth and cover appears to determine the number of steelhead smolts produced. Large woody debris (downed trees and rootwads) is one of the most important sources of cover and habitat enhancement for coastal steelhead. Woody debris increases habitat complexity over a wide range of flows, forming local scour points, which create pools and deeper water for larger juvenile steelhead. Large woody debris also provides storage and retention sites for leaves, twigs and small woody debris, which provide energy and material to the aquatic food web.

The abundance of food (aquatic larval insects and terrestrial insects that fall into the stream) and fast-water feeding positions for capture of drifting insects in a growth habitat determine the size and growth of juvenile steelhead. Aquatic insect production is maximized in unshaded, high gradient riffles dominated by relatively unembedded substrate larger than about four inches in diameter. However, if streams become too unshaded, water temperature is elevated and steelhead food and oxygen requirements increase.

Growth rates of yearling steelhead usually show a large incremental increase from March through May. As smolts mature physiologically they emigrate downstream to the ocean. For steelhead, which continue to rear in the creek over a second summer, summer growth is very low (or even negative in terms of weight) as flow reductions eliminate fast-water feeding areas and reduce insect production. A growth period may also occur in fall and early winter after leaf-drop of riparian trees, after increased streamflow from early storms, and before water temperatures decline or water clarity becomes too turbid for feeding. The growth habitat provided by higher flows in spring and fall is important, since ocean survival and rate of return as spawning adults increase exponentially with the size of smolts the stream produces.

Of the three size-class categories of juvenile steelhead captured during fall sampling, the smallest (Size Class 1) includes juveniles less than (<) 75 mm (3 inches) Standard Length (SL) because these juveniles will likely require another growing season before smolting. Juveniles 75 mm SL or greater ( $\geq$ ) in length up to 150 mm SL constitute fish in Size Class 2 and are called smolt size because they will out-migrate the following spring. This size class includes fast growing young-of-the-year steelhead in productive lower reaches of streams and lagoons,

combined with yearlings and older fish in more shaded upper reaches having less streamflow. The largest size group, Size Class 3, are fish  $\geq 150$  mm SL that include the fastest growing yearlings and older steelhead that will smolt in spring and have the greatest probability of returning as adult spawners.

**Overwintering Habitat.** Deeper pools, undercut banks, side channels, and especially large, unembedded rocks provide shelter for steelhead against the high flows of winter. In some years, such as 1995, extreme floods may make overwintering habitat the critical factor in steelhead production. In most years, if pools have sufficient larger boulders or undercut banks to provide summer rearing habitat for yearling steelhead, these elements are sufficient to protect juvenile steelhead against winter flows.

Initial evaluation of steelhead biology in Arroyo Grande Creek indicated that:

- There is evidence of steelhead spawning and juvenile rearing in Arroyo Grande Creek;
- There has been no quantitative monitoring of trends in adult steelhead returns to Arroyo Grande Creek. Anecdotal information suggests adult returns fluctuate substantially from year to year, with greatest adult returns during high-flow wet-year conditions. Anecdotal data suggest adult returns to Arroyo Grande Creek declined from 500-5,000 annually during the 1930's and early 1940's to 100-300 during the 1950's. No regular monitoring of adult returns has been performed to quantify historical conditions or current trends in escapement;
- Historically, steelhead spawning and juvenile rearing occurred up- and downstream from Lopez Dam; but since 1968, Lopez Dam has been an impassable barrier to steelhead migration;
- Spawning gravel is present, although in relatively low quantities, at several locations in Arroyo Grande Creek and the presence of young-of-the-year and yearling steelhead (Alley 1997) demonstrates that successful reproduction occurs in the creek. Detailed studies of the quality and availability of spawning gravel, and its influence as a limiting factor, have not been conducted;
- Spawning gravel quality has probably been adversely impacted by disruption of gravel recruitment by Lopez Dam and accumulation and deposition of fine sediment;
- Land-use practices and local erosion contribute to sediment load in the creek;
- Changes in hydrologic conditions resulting from reservoir storage affect sediment deposition and erosion patterns;
- Mechanical gravel placement and maintenance cleaning could improve conditions for steelhead spawning;
- Arroyo Grande Creek provides fair habitat for juvenile steelhead rearing. Water depth is low in summer, and limited deep pool holding areas and instream cover adversely affect rearing habitat quality and availability. Juvenile rearing habitat quality and the characteristics and occurrence of pools would benefit from physical habitat enhancement;
- Warm-water predatory fish in the creek, such as largemouth bass and bluegill, would prey on juvenile steelhead during rearing and migration. The influence of predation on mortality of juvenile steelhead is unknown;
- Spawning and reproductive success of predatory fish in the lower creek is unknown. Warm-water predatory fish are probably carried downstream from Lopez Reservoir during spills, to colonize the lower creek;

- In addition to steelhead, Arroyo Grande Creek supports California native fish (Alley 1997) such as California roach, prickly sculpin, stickleback, and speckled dace;
- There are impediments to upstream migration in the lower creek, including a lowflow road crossing, Arroyo Grande gauging station, and culverts at road crossings. However, successful passage occurs at high flows;
- Fish passage would be improved by removing the Arroyo Grande stream gage from the creek;
- Closure of the sandbar at the mouth of Arroyo Grande Creek creates an impassable barrier to up- and downstream steelhead migration;
- Arroyo Grande Creek does not have a lagoon system supporting extensive juvenile steelhead rearing. Anecdotal information indicates the lagoon was larger in the past and supported juvenile steelhead rearing habitat where fish were susceptible to recreational angler harvest; and
- Instream habitat conditions in Arroyo Grande Creek immediately downstream of the dam have been degraded by past gravel removal activities. Local agricultural activities also affect instream physical habitat conditions, riparian canopy, and erosion and deposition of fine sediments.

### 1.9.2 California Red-Legged Frog (Rana aurora draytonii)

California red-legged frogs are known to occur in the Arroyo Grande Creek watershed (Alley 1996). As part of the development of the HCP information on the occurrence and distribution of red-legged frogs within the area, availability of suitable habitat for various lifestages, and identification of factors affecting the population and their habitat within the Arroyo Grande Creek watershed were compiled. Scientific information used as the foundation for developing conservation strategies for red-legged frog as part of this HCP was developed through a review relevant studies and contacts with species experts regarding the occurrence and natural history of special-status species in the vicinity of Arroyo Grande Creek. Experts consulted included: M. Jennings, Biological Resources Division, USGS, San Simeon; N. Scott, Biological Resources Division, USGS, San Simeon; S. Sweet, UC Santa Barbara; S. Christopher, UC Santa Barbara; D. Alley, Alley and Associates; and J. Smith, San Jose State University. We also conducted a search of the CNDDB for occurrence records of red-legged frog and other special-status species within a 5- and 10-mile radius of Arroyo Grande Creek. Information developed through this review, and used as part of the scientific foundation for developing the conservation strategy for red-legged frogs presented in this HCP, is briefly summarized below.

#### **Status and Distribution**

The California red-legged frog (CRLF) was federally listed by USFWS as threatened species on May 23, 1996 (61 FR 25813). A draft recovery plan has been developed for the California red-legged frog (USFWS 2000a). The proposed designation of critical habitat (USFWS 2000b) for red-legged frog has recently been suspended in response to litigation pending review by the courts.

The California red-legged frog has been extirpated or nearly extirpated from 70 percent of its former range. Historically, this species was found throughout the Central Valley, the central coast, and the Sierra Nevada foothills. Red-legged frogs are believed to have been extirpated from the floor of the Central Valley but a few populations still occur in the Sierra

foothills (Gary Fellers pers. comm.). California red-legged frogs are now known to occur in 248 streams or drainages from 23 counties, primarily in central coastal California (USFWS 2000a). Monterey, San Luis Obispo, and Santa Barbara counties are thought to have the highest number of currently occupied drainages. San Luis Obispo County contains the third highest number of drainages (30) known to support California red-legged frogs.

Arroyo Grande Creek is listed as one of the core areas for focused recovery efforts in the Draft California Red-Legged Frog Recovery Plan (USWFS 2000a). Core areas were chosen because they represent viable populations or because the locations will contribute to connectivity between habitats and populations.

# **Habitat Requirements and Life History**

California red-legged frogs occur primarily in isolated ponds or pools of intermittent or perennial stream courses where water remains long enough for breeding and development of young (Jennings and Hayes 1994). There is much variation in how red-legged frogs use their environments, with some individuals completing their entire life cycle in one habitat, while others may use multiple habitat types. Important stream habitat requirements for red-legged frogs include deep pools, slow water velocity, and ample cover. Habitats with the highest densities of frogs have dense emergent or overhanging riparian vegetation associated with deep (>2.3 feet) still or slow-moving water (Jennings and Hayes 1994). The riparian vegetation that structurally seems most suitable is provided by willows (*Salix* sp.), cattails (*Typha* sp.), and bulrushes (*Scirpus* sp.) (Jennings and Hayes 1994). Juvenile frogs are commonly found in warm, open, shallow-water habitats with floating or submersed vegetation (Jennings and Hayes 1994).

All life stages of California red-legged frogs can also be found in stock ponds or pools completely devoid of vegetation as well as coastal lagoons, canals, dune ponds, and large reservoirs. Although red-legged frogs occur in either ephemeral or permanent streams or ponds, populations probably do not experience long-term survival in ephemeral streams where all surface water disappears (Jennings and Hayes 1994). The most secure aggregations of California red-legged frogs are in aquatic sites with substantial riparian and aquatic vegetation and no non-native predators (see mortality section below).

Along the central coast, most egg laying occurs early, from approximately February 1 to April 1 (Alley 1996), although the more general breeding season throughout California is November through April (USFWS 2000a). Females lay eggs in ponds or backwater pools of creeks, attaching them to emergent vegetation such as *Typha* and *Scirpus* (Jennings and Hayes 1994). Eggs hatch in 6 to 14 days and metamorphosis occurs 3.5 to 7 months after hatching (Storer, 1925: Wright and Wright, 1949; Jennings, 1988, Jennings and Hayes, 1990). Most tadpoles undergo transformation by mid-August. On the central coast of California, recently metamorphosed red-legged frogs have been observed from June through September (Alley 1996). Sexual maturity is reached at 3 to 4 years of age (Storer, 1925; Jennings and Hayes, 1985), and frogs may live 8 to 10 years (Jennings *et al.* 1992).

#### **Foraging Ecology**

The diet of California red-legged frogs is highly variable. Hayes and Tennant (1985) found invertebrates to be the most common food items. Vertebrates, such as Pacific tree frogs (*Hyla regilla*) and California mice (*Peromyscus californicus*), represented over half of the prey

mass eaten by larger frogs (Hayes and Tennant, 1985). Feeding activity probably occurs along the shoreline and on the surface of the water (Hayes and Tennant, 1985). Larvae likely eat algae (Jennings *et al.* 1992).

# Dispersal, Use of Upland Habitats, and Activity Patterns

California red-legged frogs may disperse upstream, downstream, or upslope from their breeding habitat to forage and seek sheltering habitat. Sheltering habitat includes mammal burrows, damp leaf litter, water troughs, downed wood, other natural and manmade cover objects and dense shrubbery (USFWS 2000a). During dry periods, red-legged frogs are rarely encountered far from water and spend considerable time resting, estivating, and feeding in adjacent riparian habitat when it is present. In wet periods, however, adult red-legged frogs can move long distances between aquatic habitats, traversing upland habitats or ephemeral drainages more than a mile from the nearest known frog populations. After metamorphosis, juveniles generally do not travel far from aquatic habitats. Seeps and springs in open grasslands can function as foraging habitat or refugia for wandering frogs (USFWS 1997).

The survival rate of frogs that disperse overland would be low if no suitable habitat is present. Access to sheltering habitat is essential for survival of California red-legged frogs within a watershed, and can limit frog population numbers and survival (USFWS 1996).

California red-legged frogs found in coastal drainages are active year-round (Jennings *et al.* 1992), whereas those in interior sites may be more seasonally inactive.

# **Mortality**

Of the various life stages, larvae experience the highest mortality rates, with less than one percent of eggs laid reaching metamorphosis (Jennings *et al.* 1992). Larvae are particularly vulnerable to fish predation, especially immediately after hatching, when the nonfeeding larvae are relatively immobile (USFWS 2000a). Larvae are also most vulnerable to high flows, since they are not adapted for swimming in fast currents and cannot move onto stream banks during high flows as can the adults. The period from February through April is the most vulnerable seasonal period for early lifestages (USFWS 1996). Egg predation is believed to be infrequent, possibly due to the physical nature of the egg mass jelly (USFWS 2000a).

Introduced predators can be a significant threat to red-legged frog populations. These include bullfrogs (*Rana catesbeiana*), crayfish, and predatory fishes such as bass (*Micropterus* spp.), catfish (*Ictalurus* spp.), mosquitofish (*Gambusia affinis*), and sunfish (*Lepomis* spp.), which may feed on the larvae at higher levels than naturally co-evolved predatory species do (Hayes and Jennings 1988). Unlike red-legged frog larvae, bullfrog larvae are unpalatable to predatory fish. With suitable cover habitat red-legged frogs can persist in the presence of either bullfrogs or non-native predatory fish, but the combined effects of both bullfrogs and non-native fish often leads to extirpation (USFWS 2000a). Emergent vegetation, undercut banks, and semi-submerged rootwads afford shelter from these predators (USFWS 1997).

Native predators of red-legged frogs include raccoons, hawks, garter snakes, and wading birds, such as black-crowned night herons and great blue herons. Wading birds have difficultly maneuvering as water depth increases, which diminishes their ability to capture frogs.

### California Red-Legged Frog Occurrence and Reproduction in Coastal Creeks

Five factors could affect red-legged frogs occurrence and reproduction in coastal creeks such as Arroyo Grande Creek. First, in coastal lagoons, salinity plays an important role in reproductive success and survival. Although red-legged frogs can tolerate slightly brackish habitats, juvenile and adult frogs avoid salinities over 9 parts per thousand, larvae usually die when exposed to salinities over 7 parts per thousand, and egg masses do not survive in salinity greater than 4.5 parts per thousand (Jennings and Hayes, 1990). In coastal lagoons, the most significant mortality factor in the pre-hatching stage appears to be salinity (Jennings et al. 1992). Drought conditions exacerbate this by increasing salinity to lethal levels (USFWS 1996). Increased salinities also result from periodic overtopping of the beach bar during high tides or storm events. A recent study at Pescadero Marsh showed that, if reproduction occurs early in the season, eggs hatch and tadpoles transform before salinities reach lethal levels and large tadpoles survived in salinities of 9 parts per thousand (J. Smith pers. comm.). Regardless, most coastal lagoons supporting stable populations of red-legged frogs have additional water sources that reduce salinity, or nearby aquatic areas such as seeps and springs that provide alternative nonsaline habitats (M. Jennings pers. comm.).

Second, both high and low flows and certain flow regimes affect red-legged frog reproductive success, especially during critical periods (M. Jennings pers. comm.; N. Scott pers. comm.). The flashy winter and spring flows in coastal creeks often produce risky environments for eggs and tadpoles, which can be washed away by swift water. Although red-legged frogs breed along many coastal creeks in central California, early life stages (egg and larvae) are mostly found in lagoons, side channels, sloughs, or adjacent ponds outside the main stem (J. Smith pers. comm.; Rathbun et al. 1993). When egg masses or larvae are in the mainstem of creeks, they are typically in deep pools with dense vegetation affording protection from swift flows (S. Sweet pers. comm.). Even with deep pools, eggs and tadpoles are often washed away during peak flows (M. Jennings pers. comm.). High flows also can cause increased siltation, asphyxiating eggs and small larvae. Because red-legged frogs breed earlier along the central coast, they may be more subject to late winter rains when tadpoles are at the more vulnerable stage. Adult red-legged frogs are also susceptible to high flows. Adults are rarely observed during high water flow, and may move to higher ground or use crevasses or burrows in undercut stream banks or the edge of streams for protection (Jennings and Hayes 1994).

The magnitude, timing, and duration of water releases from reservoirs on the central California coast are important to red-legged frog reproductive success. High releases during the critical breeding period (February to April) can render a stream unsuitable for reproduction (M. Jennings, in lit. 1993) and year-round flows can maintain populations of exotic predators in downstream areas that would normally be dry in summer (S. Sweet, in lit. 1993). Low flow in the early summer can also diminish red-legged frog reproduction by drying up pools containing larvae or causing salinity in lagoons to reach lethal levels.

Natural flow regimes and coastal climates may be selectively beneficial to native species, such as red-legged frogs, adapted to the seasonal fluctuations of stream flow, salinity, and weather (Rathbun et al. 1993). Introduced bullfrogs need perennial aquatic habitats for successful reproduction (Bury and Whelan 1984), which natural flow regimes often do not provide. Recent studies suggest bullfrogs are more susceptible than red-legged frogs to high salinities associated with fluctuations of natural flows and cold waters in coastal lagoons (J. Smith pers. comm.; Rathbun et al. 1993). In addition, modeling studies indicate that scouring flows, common in natural flow regimes, drastically decrease survival of bullfrogs while still

allowing red-legged frogs to survive (R. Doubletree pers. comm.). This may be because high flows in winter wash out bullfrog tadpoles, which need to overwinter as tadpoles. Although natural water regimes may limit introduced predators or prevent their establishment, such predators will likely quickly invade the system again if there are nearby source populations in ponds or reservoirs (M. Jennings pers. comm.).

The third factor that could affect red-legged frog occurrence and reproduction in coastal creeks is water extraction. Water extraction may exceed input and significantly reduce the amount and quality of riparian habitat, increase salinity in coastal drainages, or dry out pools prematurely (USFWS 1996). Drought accentuates this effect, and, if not carefully considered in water planning, over-allocation of stream flows and overdraft of ground-water resources combined with long-term drought could eliminate California red-legged frogs from all or a large part of the drainage.

A fourth factor is that reservoirs, such as Lopez Lake, usually contain large populations of non-native predatory fish, some of which can survive in downstream drainages. Hayes and Jennings (1988) found that red-legged frogs generally were extirpated from downstream portions of a drainage a few years after filling of a reservoir. In addition, regulated water flows often eliminate high flows needed to maintain moderately deep pools in stream channels. These pools, a critical component of red-legged frog reproduction, are formed by larger cobble and boulders depositing along the creek creating hydrologic conditions that create pools and riffles. On the other hand, in some reservoirs, plunge pools and seepage pools at the base of dams provide good red-legged frog habitat where viable populations have persisted (USFWS 2000a).

Finally, co-occurrence of steelhead and red-legged frogs in Arroyo Grande and other coastal creeks does not seem to limit red-legged frog reproduction. Steelhead typically do not feed on red-legged frog eggs or larvae (D. Alley pers. comm.; S. Sweet pers. comm.). Steelhead typically migrate quickly upstream and do not feed extensively during upstream migrations. Moreover, steelhead feed by waiting for drifting materials in fast flowing water, which is not where red-legged frog eggs or larvae occur.

According to the California Red-Legged Frog Draft Recovery Plan (USFWS 2000a), removal of threats to red-legged frogs in coastal streams will improve habitat conditions for steelhead as well. The recovery plan states that restoring natural, seasonal flow cycles should maintain optimal habitat for protection and recovery of both red-legged frogs and steelhead.

### **Existing Environment by Reach**

A reconnaissance-level survey was conducted along Arroyo Grande Creek from Lopez Dam to the ocean to evaluate habitat conditions for red-legged frogs on August 12 and 13, 1999. All accessible portions of creek were photographed and a habitat evaluation form was completed for each visited site. At least one site within each of 10 designated reaches (Figure 3-25) was evaluated, following the delineation of reaches developed by Alley (1996). We also visited and evaluated a number of adjacent ponds and tributaries to the creek, where access was possible.

Streamflow (dam release) at the time of the survey was 7.5 cfs. The ground-water basin was high and many lower areas normally dry in summer still had water at the time of our visit. This was likely due to the heavy rains in 1999, and the year-round water releases from Lopez Dam, in effect since winter 1998. These factors may account for the differences, discussed

below, in our 1999 assessments of red-legged frog habitat quality compared to the previous assessments during the 1996 surveys (Alley 1996).

**Reach 1.** Reach 1 (Arroyo Grande Creek lagoon; Figure 3-25) is a wide stretch of meandering shallow water with ample emergent and overhanging vegetation interspersed with sand bars and side channels. Most of the water was covered with algae, and watercress lined the banks. This marshy wetland habitat had good cover but no deeper pools. The large Oceano Lagoon to the north is separated by a levee and drains into the lagoon via a floodgate. The floodgate regulates water from the adjacent Oceano Lagoon and was built before the dam was constructed. The Oceano Lagoon still receives freshwater input from Meadow Creek and appeared to have good red-legged frog habitat with ample cover and some deeper pools. Bullfrogs and largemouth bass, however, have been observed here (Alley 1996 a, b). The Arroyo Grande Creek lagoon and Oceano Lagoon are mostly surrounded by dunes, with some urban development to the north.

**Reach 2.** Reach 2 (Figure 3-25) is mostly shallow water habitat with some deeper pools and a sandy and gravelly substrate. The creek had some emergent and overhanging vegetation with abundant watercress lining the banks. The creek channel, from 5 to 30 feet wide, was bordered by a narrow strip of vegetation about 5 to 10 feet wide comprised mostly of disturbed herbaceous vegetation with some small willows. Most of the reach was surrounded by agriculture and urban development except the lower segment on the south, which is bordered by dunes. A tributary along the edge of the dunes, feeds into the creek on the south side. This tributary was historically the lower end of Los Berros Creek, before Los Berros Creek was diverted to enter Arroyo Grande farther upstream in Reach 3. A few ponds occur along this tributary within 3 mile of the creek. A juvenile red-legged frog was observed near this tributary in 1997 (D. Alley pers. comm.).

Portions of Reaches 1 and 2 could have potential breeding, tadpole, and juvenile rearing habitat for red-legged frog if water levels were sufficient and remained long enough. Due to heavy rains in 1999 and year-round water releases, water levels at the time of the August 1999 survey were unusually high. Under more typical summertime releases, nearly all of Reaches 1 and 2 would be dry by late summer (Alley 1996). There is usually permanent surface water at the 22nd street crossing dividing Reach 2 and 3, but areas below Highway 1 usually go dry. Alley (1996) speculated that these areas could provide red-legged frog tadpole habitat, if the tributary pool in Reach 2 was fed by the underflow of the tributary, if the slough in Reach 1 was fed by a water source, or if the side channels in the lagoon area remained watered. Depending on the water year, however, salinity in these two reaches could attain lethal levels.

Reach 3. Reach 3 (Figure 3-25) is a narrow channel, maximum width of 5 feet, with shallow water and a gravel and sand substrate. No pools were evident. There was some emergent vegetation in sections and a considerable amount of watercress lined the creek. The creek is bordered by a narrow strip of vegetation, about 5 to 10 feet wide, comprising mostly disturbed herbaceous vegetation with some small willows. The creek corridor is surrounded by agriculture, roads, and urban development. This reach was considered to provide no habitat value in 1996 (Alley 1996). At the time of our visit in 1999 it provided potential juvenile habitat, with shallow slackwater areas and basking sites in close proximity to cover. This difference in assessment of habitat value was likely due to the heavier rainfall in 1999 and year-round water releases providing more water later in the season. Los Berros Creek enters Arroyo Grande within Reach 3 above Highway 1 and typically still has flowing water through the early summer (T. Runels pers. comm.). The last segment of Los Berros Creek before it enters Arroyo Grande is channelized but still has vegetation along its banks. The upper reaches of Los Berros

Creek could provide potential breeding habitat for red-legged frogs. Recent sightings have been documented along this creek and its tributaries, east of Highway 101 (Figure 3-25).

Reaches 4 thru 7. These reaches (Figure 3-25) have mostly deeply incised channels with gravel and rock substrates and little pool habitat. Two small pools were identified, both about 2 feet deep in August 1999, one at Cecchetti Road and one near Huasna Road. The riparian corridor was narrow, varying from 10 to 50 feet wide on each bank, and then abruptly transitioned into agricultural fields, residential development, or an urban park. The majority of these reaches had little to no emergent or submersed vegetation but there were overhanging willows in some areas, particularly near Cecchetti (Reach 7), Huasna (Reach 6), and Mason (Reach 5) roads. There were also some undercut banks in Reaches 6 and 7. None of the reaches had adequate slow water or sheltered areas for tadpole habitat and high flows would make breeding unlikely (Alley 1996). These reaches would likely be suitable for dispersal habitat only. Tar Springs Creek feeds into the south side of Arroyo Grande Creek in Reach 6. This tributary had ample cover and some pool habitat. It could provide potential breeding habitat for red-legged frogs.

**Reach 8.** Reach 8 (Figure 3-25) is primarily within Biddle Park and has a dense riparian border 50 to 100 feet wide. The creek had some emergent and submersed vegetation with an abundance of overhanging willows. The substrate was primarily embedded gravel and the banks varied from shallow to moderately steep. Since most of the creek is inaccessible, it was difficult to determine if there were any deeper pools. The areas that were visible had a maximum depth of about 1 foot. During the 1996 surveys, Reach 8 at Biddle Park was said to have some good pool habitat for adults and some shallow slow-moving water at the margins that could provide marginally suitable tadpole habitat (Alley 1996). High flows in winter, however, would make successful breeding unlikely (Alley 1996). A pond, approximately 200 feet north of Reach 8 on private property, had excellent cover habitat for red-legged frogs. However, it also had an abundance of bullfrogs.

**Reach 9.** Reach 9 (Figure 3-25) is highly variable in its shoreline vegetative cover. The area above Pennington Road to Rodriguez Bridge (dam access road) had dense riparian cover bordering the creek, from 5 to 30 feet wide, with abundant overhanging willows. The area below Pennington Road, encompassing the majority of Reach 9, had its shoreline vegetation removed a few years ago by the landowner. The vegetation has started to regenerate with some cattails and young willows growing along the shore. The remainder of the adjacent vegetation was low herbaceous cover. Throughout the reach, the substrate was primarily gravel and the banks were relatively shallow. Although there was no apparent emergent vegetation or undercut banks, there was some submersed vegetation. At the time of our visit, water depth ranged from 1 to 2 feet deep, with one 3-foot-deep pool at Rodriguez Bridge. This reach is bordered by agricultural fields to the south and Lopez Road to the north. The channel is narrow and high flows in winter would make successful breeding unlikely. During the 1996 surveys, Reach 9 had cattails and substantial slow-water habitat, which was thought to provide good adult cover but was not deep enough for tadpole rearing (Alley 1996).

**Reach 10.** At the base of Lopez Dam is a complex of several interconnected ponds fed by reservoir outflow. These ponds averaged about 50 feet in diameter and were about 3 feet deep in August 1999. All of the ponds had emergent and submersed vegetation, and shallow, well-vegetated banks with some overhanging cover. The ponds are surrounded by open woodland and dense herbaceous cover. Most of these ponds have excellent cover habitat and provide opportunities for red-legged frog breeding and tadpole rearing. The ponds are deep

enough to protect against winter flows. Several bullfrogs, however, were observed in these ponds and some predatory fish are known to occur there.

The gravel pit area, downstream of the dam, is comprised of two large, open-water areas connected along the creek. These large pools are more than 50 feet wide in places and more than 4 feet deep. The ponds have abundant emergent, submersed, and overhanging vegetation, with a mud substrate and mostly shallow banks. The area is surrounded by woodland with a dense understory. Under previous water-release regimes, the ponds at the base of the dam and the gravel pit area typically would be dry in the late summer and fall (D. Alley pers. comm.; T. Runels pers. comm.). The gravel pit pond likely has more predatory fish, such as largemouth bass (*Micropterus salmoides*), bluegill (*Lepomis macrochirus*), and green sunfish (*Lepomis cyanellus*), than the ponds at the base of the dam. Although bullfrogs and fish occur in the gravel pit pool as well, this is probably the best red-legged frog-breeding habitat along the creek because of the ample cover and depth.

## **Known Red-Legged Frog Occurrence in Arroyo Grande Creek**

Surveys conducted in Arroyo Grande Creek in 1996 documented one red-legged frog at the gravel pit near the dam (Reach 10) and one at Cecchetti Road (Reach 7), approximately 4.8 miles downstream of the dam (Alley 1996; Figure 3-25). During these surveys, no tadpoles were found in several days' trapping at the lagoon and the pools in Reach 10. In a 1997 fishery survey, a juvenile red-legged frog was found in Arroyo Grande Creek near the tributary in Reach 2 (D. Alley pers. comm.; Figure 3-25). During surveys conducted in January 1998, one red-legged frog was found near Rodriguez Bridge (Reach 10) on the access road to the dam (SAIC 2000). No red-legged frogs were found in the gravel pit pool or near the dam during two nights of surveys in February 1999 for the Lopez Dam seismic remediation project (SAIC 2000). Numerous bullfrogs were observed in the ponds below the dam during our reconnaissance surveys, and bullfrogs also have been observed in Reaches 1, 2, 3, 5, and 8 (Alley 1996). No tadpoles of either red-legged frog or bullfrog have been observed or trapped during any surveys.

There are several other documented red-legged frog occurrences within 5 miles of Arroyo Grande Creek (CNDDB 1999; Figure 3-26). Five sightings have been reported along Los Berros Creek and its tributaries. These sightings were all on the east side of Highway 101, with the closest over two miles from Arroyo Grande Creek. Another sighting of juvenile red-legged frogs has been reported at an agricultural pond near Branch Mill and Huasna Roads, less than 2 miles southeast of Arroyo Grande Creek. This pond, which is likely a breeding site, is located near the Cecchetti Road observations mentioned above (Alley 1996).

## **Habitat Potential Along Arroyo Grande Creek**

Based on existing habitat conditions, red-legged frog reproduction has probably been low to nonexistent within Arroyo Grande Creek. It is likely that the few red-legged frogs that have been found along Arroyo Grande Creek in recent years were dispersing individuals that bred in adjacent areas. The segments along the creek that provide the greatest potential for red-legged frog reproduction are areas that are outside the mainstem of the creek; these include the slough in Reach 1, the tributary in Reach 2, and the pools in Reach 10 (Figure 3-25).

Although Arroyo Grande Creek has sufficient vegetative structure and cover habitat, deep pools are currently absent along most of the creek. Pool habitat is thought to be important for reproduction especially along creeks where deeper pools provide protection from high flows.

Pools probably have not been present for several red-legged frog generations (Alley 1996). Consequently, peak flows in late winter and spring most likely severely limit breeding activity, inhibit egg mass attachment, and reduce tadpole survival. Larvae are probably the lifestage most affected by high flows. The success of reproduction each year would be highly dependent on the nature of the flows. Arroyo Grande Creek typically has fast, flashy flows in the winter, probably more than other coastal creeks due to the incised channels that funnel water quickly through the reaches (S. Sweet pers. comm.).

Introduced predators in Arroyo Grande Creek, such as bullfrogs and predatory fish, reduce red-legged frog habitat value. Red-legged frogs can co-occur with these introduced species, but predation mortality inhibits or eliminates red-legged frog populations over time (USFWS 2000a). Drainages that have been dammed, like Arroyo Grande Creek, create permanent water sources providing habitat for introduced species.

Some lagoon systems along the central California coast support large populations of redlegged frogs, but the Arroyo Grande Creek lagoon does not provide good quality habitat. As with many coastal creeks, the lagoon systems often go dry or have high salinity levels by summer that inhibit red-legged frog reproduction in most years (M. Jennings pers. comm.). The Oceano Lagoon north of Reach 1, which probably has a lower salinity than the creek, may have better potential to support red-legged frogs. This lagoon likely has year-round water in most years (T. Runels, pers. com.), from underground springs and freshwater input from Meadow Creek. The Oceano Lagoon drains into Arroyo Grande Creek and is not regulated by water levels in Arroyo Grande Creek, but it contains predatory fish and bullfrogs.

## Effects of Flow Changes and Flow Regimes on Red-Legged Frog Survival

Flow Changes. Alley (1996) analyzed adverse effects from increased water releases on habitat conditions for red-legged frog in Arroyo Grande Creek. The PHABSIM hydraulic model was used to simulate water depth and velocities at flows ranging from 7 to 100 cfs. Increased flows afforded more slow water habitat along several portions of the creek and thus likely increased habitat suitability for red-legged frog. Specifically, in reaches 1, 2, 8, 9, and 10, slackwater habitat at the margins of the creek was predicted to increase with increased flows up to 100 cfs (Alley 1996). Alley speculated that tadpoles might survive flows up to 100 cfs in these reaches by finding shelter along channel margins having slower water velocity. Adult frogs could escape higher flows in the dense understory cover along the banks of most of these reaches. Increased velocity in the deeper water, however, could displace frogs and tadpoles downstream. The effects of higher flows on egg masses is uncertain.

In reaches 3 through 7, increased flows would substantially increase water velocities in the narrow main channel while only slightly increasing slackwater areas. Since there was little red-legged frog habitat in these reaches, increased flow would have little effect on habitat quality or availability for red-legged frog (Alley 1996).

**Flow Regimes - Pre-Dam and Post-Dam.** Under unregulated (pre-dam) and regulated (post-dam) flow regimes, red-legged frog reproductive success in Arroyo Grande Creek each year primarily depends on the magnitude and timing of peak flows, and the amount of water remaining in the lagoon and lower reaches in the summer. Under either condition, occasional peak flows in the winter could wash away egg masses and tadpoles, and low-flow conditions in summer could diminish reproductive success.

It is unknown whether pre-dam flow conditions (i.e., 1940 to 1969) favored red-legged frog reproductive success. It is difficult to compare unregulated flows to regulated conditions because of all the post-dam changes that have occurred within and along the creek. Pre-dam flows were generally higher in the winter and early spring, and lower in the late spring and summer than post-dam flows (Section 3.3.5). Minimum stream flow before the dam would often be zero in the summer and fall (Figure 3-17). Under post-dam conditions, year-round flow in most reaches has been maintained by natural flows and dam releases.

There are positive and negative effects of both regulated and unregulated systems on red-legged frog, but overall, natural water regimes in coastal creeks are typically more compatible with red-legged frog reproduction. Under natural flow regimes, deeper pools are created that offer protection against higher flows. Winter flushing flows and late-summer creek drying may control introduced bullfrogs and fishes that require year-round water. These hydrologic events typically occur outside the critical egg laying to metamorphoses stages of red-legged frog reproduction; therefore overwintering bullfrog tadpoles are typically most affected. In general, under natural conditions there are higher winter flows, but more deep pool habitat that protects against higher flows and fewer predators. In stable, regulated flow regimes, peak flows are lower in the winter, but pool habitat is scarce (allowing egg masses and tadpoles to be washed away), and year-round water in creeks and reservoirs sustains red-legged frog predators.

The lagoon system and lower reaches of Arroyo Grande Creek are the most vulnerable to low flows and drought conditions under either unregulated or regulated regimes. Models of unregulated flow suggest that, in most years, the lagoon would probably go dry by early summer. Under regulated flows, the lagoon would typically contain some water into early summer. Even with increased regulated summer flows, the lower reaches of Arroyo Grande Creek and the lagoon would probably lack sufficient water in most years to support full red-legged frog tadpole metamorphosis. Under typical regulated summer conditions, tadpole habitat in late summer in the lower reaches would likely be limited and inhospitable because of rising salinity over the summer.

Before human-caused changes of the system, Arroyo Grande lagoon was probably a large, perennial marsh fed by several tributaries. The majority of inflow probably came from tributaries other than Arroyo Grande Creek. Since flows from these tributaries were diverted, the lagoon dries most summers. Historically, most coastal creeks in California had wider channels, higher year-round flows from tributaries, and less ground water extraction (M. Jennings pers. comm.).

Red-legged frog reproductive success in the Arroyo Grande Creek watershed can be indicated by the number of years when flow conditions would likely inhibit reproductive success; i.e., when flows >200 cfs occurred in the critical breeding period (February to April) or when rainfall was so low that habitat dried up before tadpoles could metamorphose. Comparing post-dam years 1969-1996 and pre-dam years 1940-1968, flows exceeded 200 cfs at least once between February and April in 46 percent (13 of 28) of post-dam years compared to 34 percent (10 of 29) of pre-dam years. Although daily mean pre-dam flows in winter and early spring were usually higher than daily mean post-dam flows for the same period, the number of years in which peak flow events occurred within the critical breeding period was actually lower during pre-dam years.

For dry years, pre-dam and post-dam years were comparable: 24 percent (7 out of 29 years) of pre-dam years were dry years compared to 25 percent (7 of 28) of post-dam years. However, dry years in the pre-dam period may have more seriously affected reproductive

success; pre-dam summer flows in a dry year were generally lower than post-dam summer flows in a dry year, possibly limiting reproduction.

These data suggest that, in post-dam years, red-legged frog reproductive success would have been inhibited in approximately 7 out of 10 years through peak flows during the critical breeding period or through lack of sufficient water during summer months. Conditions during pre-dam years may have been similar, with 6 out of 10 years being reproductively limiting. Comparisons between unregulated and regulated conditions must be viewed with caution since rainfall patterns from 1940 to 1968 (pre-dam) differed from rainfall patterns from 1969 to 1996 (post-dam).

## 1.10 CULTURAL RESOURCES

Actions associated with this HCP have the potential to affect sensitive cultural or archeological resources. Actions that could disrupt historical resources include removal or modification of fish passage impediments, construction of instream habitat improvement projects, placement of gravels, channel bank modification or stabilization, or changes in flow conditions and lake levels that would inundate or dewater areas having sensitive archeological resources. To address impacts associated with implementation of the HCP on cultural resources, a cultural resource survey was performed along the Arroyo Grande Creek corridor. Results of the survey are briefly documented below.

## 1.10.1 Record and Literature Search

In July 1999 a record search at the California Historical Resources Information System (CHRIS), Central Coastal Information Center at the University of California, Santa Barbara (UCSB) was conducted to identify known cultural resource sites and previous archaeological surveys undertaken within one mile of Arroyo Grande Creek downstream from Lopez Dam and the Lopez Lake area. Eighty-four previous cultural resource surveys had been conducted within the area of the record search.

Thirty-two known archaeological sites are one-half mile or less from Arroyo Grande Creek. Six of the archaeological sites are found north of the dam in the immediate vicinity of Lopez Lake. Twelve sites are in developed residential neighborhoods approximately 1,000 feet from the channelized portion of the creek and would not be impacted by the project. Of the remaining 14 archaeological sites, only three were relocated during the survey conducted for this project (see below). No resources currently listed on the National Register of Historic Places occur in the project area.

## 1.10.2 Native American Heritage Commission Consultation

The Native American Heritage Commission (NAHC) in Sacramento was contacted by letter with a description of the proposed HCP and a request for a list of local, interested Native American Representatives, and information on traditional or sacred lands in the project area. Gail McNulty from the Native American Heritage Commission responded to the request, noting that a search of the sacred lands file failed to indicate the presence of Native American cultural resources in the immediate project area. The County is currently coordinating with local, interested Native American groups to obtain their input and any concerns regarding cultural sites potentially affected by the proposed project.

## 1.10.3 Survey Methods and Results

In accordance with CEQA Sections 15064.5 and 15126.4, the length of Arroyo Grande Creek from Lopez Dam to the Pacific Ocean was assessed to evaluate project impacts on cultural resources. A field survey of portions of this area was conducted on March 28-30, 2000. In those areas subject to pedestrian survey, a maximum survey interval of 100 feet or less was used. The field survey involved intensive surveys in sensitive areas known to contain sites, and cursory surveys in developed/residential areas, cultivated fields, farmland, and densely overgrown/poison oak covered terrain. Steep hillsides and overgrown creek bottoms were not surveyed. Areas of steep terrain or dense vegetation/poison oak along Arroyo Grande Creek were visually inspected, as conditions permitted. Information regarding sites buried under or found around the perimeter of Lopez Lake was obtained by reviewing Robert Gibson's *Inventory of Archaeological Values, Lopez Lake Recreation Area* (1983). One site, CA-SLO-373/1050, was re-surveyed and mapped by County staff in 2003. An updated site record form was also completed.

Ground visibility was fair to poor due to marsh, thick vegetation, and weed or riparian plant growth. Trowel or foot clearing was used to displace vegetation at regular intervals to improve ground visibility. All visible ground surfaces, gopher burrows, and other exposed soil were examined for the presence of historic or prehistoric site indicators. Indicators of prehistoric activity include charcoal, obsidian or chert flakes, grinding bowls, shell fragments, bone, and pockets of dark, friable soils. Historic resources include glass, metal, ceramics, brick, wood and similar debris.

## Archaeological Resources above Lopez Dam

Six archaeological sites have been recorded in the Lopez Lake area during five surveys and/or subsurface testing activities conducted between 1949 and 1983 (Osborne 1949, Desautels 1967, and Gibson 1983). Of these six sites, three were destroyed during dam construction, one is located under the lake, one is located partially below the lake, and one is located above the lake level.

<u>CA-SLO-234</u> was destroyed during dam construction. The site was recorded by Wallace in 1958 as a large campsite on a crescent-shaped knoll overlooking Lopez Canyon and Arroyo Grande Creeks. The site was rich with artifacts including mortar and metate fragments, chert cores and tools, and hammerstones. The site was minimally excavated in 1967 by auguring six holes using three and eight-inch augers.

<u>CA-SLO-235</u> was also destroyed during dam construction and was recorded by Wallace in 1958. It was a large sandstone outcrop about 6 meters above Lopez Canyon Creek, 200 meters northwest of Santa Manuela School, and 500 meters west of the Lopez Canyon Creek/Arroyo Grande Creek junction. The outcrop contained nine bedrock mortars and was possibly associated with site SLO-234.

<u>CA-SLO-236</u> was the third site destroyed by the construction of the Lopez Dam. It was described as a small campsite containing a mano fragment, two hammerstones, and chipping detritus by Wallace in 1958. The site was in close proximity to sites SLO-234 and SLO-235.

<u>CA-SLO-82/372/1051 (Madonna #2)</u> has been recorded numerous times under different site numbers. There has been substantial confusion about where the site is located and none of the site record maps match the official map at UCSB. SAIC (1998) has prepared a thorough discussion about this site and that information will not be repeated here. Most importantly, this large site is located under the lake and will not be impacted by the proposed release schedule.

<u>CA-SLO-373/1050 (Madonna #1)</u> was first recorded by Desautels in 1967 as Madonna #1. It is located in the vicinity of the Wittenberg arm of the lake. Again, multiple site records were filled out for this site using different identifiers and documenting different artifacts found. Artifacts listed by Golder of Cabrillo College in 1981 include projectile points, a steatite pipe fragment, a basalt scraper, hammerstones, chert scrapers, metate and pestle fragments, chipping debris, tubular shell beads, an *Olivella* shell bead, polished pebbles, fire affected rock, and a chert drill. At that time, the site was also described as being under water.

Robert Gibson revisited the site in the late 1970's when it was reported that wave action (the site was partially above water at this time) had caused erosion uncovering some fragments of human bone. At that time, under direction of the Central Coast Indian Council of Paso Robles, the bones were removed for subsequent reburial. Gibson found that the site was consistent with the description made by Desautels: the size being 100 meters east/west by 400 meters north/south with a cultural constituent of shell, bone, stone tools and fragments, flakes, and charcoal. Gibson goes further to describe the shell species on site including mussel, black turban, barnacle, Pismo clam, littleneck clam, and moon snail. He also hypothesizes that, based on the leaf shaped projectile points recovered from the site, it was likely occupied circa 500 to 2000 years ago.

Because this site may be impacted by the rise and fall of lake levels over time, this site was re-visited by the County staff archaeologist and a survey crew in October 2003. The site was found to be located on a promontory of land with three hilltops. In high lake level years, these hilltops become islands and are separated from surrounding dry land. In low lake level years, such as 2003, the site is nearly completely exposed and the promontory can be accessed from dry land. Surface indications of the site were skewed due to presence of lake-deposited gravel and freshwater clam shells at all the lower-lying elevations, and especially in the saddles between hilltops. The mapped site based on 2003 data measures approximately 130 meters north-south by 100 meters east-west. Artifacts noted corresponded with Gibson's site description; however, one sandstone bowl mortar fragment was observed at the 512 foot elevation (no groundstone had been previously reported).

<u>CAMP FRENCH SITE 1</u> was described during Gibson's inventory of Lopez resources. He completed a site record form in 1983 but the site did not appear in SAIC's site record search in 1998 of the Lopez Lake area. The site is located at the northern end of the Wittenberg arm of Lopez Lake, above the lake high water level. It is bisected by Lopez Canyon Road and consists of fire affected rock and flaked stone. This site would not be affected by the proposed flow release program.

## Archaeological Resources downstream of Lopez Dam

One known historic/prehistoric site and two known prehistoric sites were relocated during the survey (Table 3-14). The Schulenburg site, **CA-San Luis Obispo-1675**, a ranch complex

containing historic trash deposits, also includes parts of a prehistoric midden complex with a light lithic scatter. The site is on a secondary river terrace approximately 200 feet east of the creek. The Arroyo Grande Creek drainage channel is approximately 20-30 feet deep near the site vicinity. Impacts to this site from changes in stream flow are not anticipated.

Field information was also collected on ten reaches (R-1 through R-10) identified along the creek corridor. Unique or changing habitat conditions were noted within the individual reaches.

No intensive rare plant surveys or floristic inventories were conducted as part of the field survey. Instead, common plant species within each habitat type were noted for inclusion in descriptions of the habitat types. Potential habitat for rare plant species was identified by noting field conditions during the survey and identifying areas where there was potential habitat for any of the rare plants included in the target list (Table 3-12). In one case, these field surveys resulted in incidentally finding a rare plant, crisp monardella (*Monardella crispa*), in sand dunes within the study area, although not within the HCP boundaries.

**Table 3-14 (2 pages)** 

Table 3-14. Summary of archaeological database search for Arroyo Grande Creek.

COMMENTS	s, Site is bisected by Lopez Road and was not relocated. It is ~400' above the current level of Arroyo Grande Creek.	Site is ~ 300° W of creek and not relocated during the WSA survey. Western portion of site is bisected by Lopez Road.	Site is bisected by Tally Farms Drive and was not relocated during the WSA survey.	Site is on agricultural land, which has been cultivated for 100 years. The site is located on a secondary river terrace ~200' east of the creek.	Site is $\sim 600^{\circ}$ from creek and destroyed by construction of High School. Some shell observed near tennis court.	g Site is ~100' due west of creek. Creek drainage channel is ~40' deep and ~50' wide.	Site is ~300' south of the mouth of the creek and was not relocated during the WSA survey.	Site was not relocated during WSA survey.	Site is ~350' south of creek on coastal dunes and was not relocated during the WSA survey.
DESCRIPTION	"Small campsite, mano fragments, and 2 hammerstones."	"Large workshop and campsite."	Tally Farms Site "Flaked stone artifacts, stone and shell beads and faunal material present."	Schulenburg Site. "Includes parts of midden complex, a light lithic scatter. Historic ranch complex contains glass and metal fragments."	"Large village site."	"Large village on rise overlooking Arroyo Grande Creek"	Pismo Beach. "Campsite littered with shell and chert fragments."	"Food processing site, midden, shell; totally disturbed during construction of sewage treatment plant."	"Roughly circular midden mound of shell and ashy sand"
TYPE OF SITE	Prehistoric	Prehistoric	Prehistoric	Prehistoric Historic	Prehistoric	Prehistoric	Prehistoric	Prehistoric	Prehistoric
AUTHOR	HRH-RJD	RJH-HRH- AWK	Garcia & Associates	Bruce & Leslie Steidl	A. Pilling	RJD, AWK, JH	RID, HRH, JRH, AWK	W. B. Sawyer	R. L. Hoover
TOPO	Nipomo	Атоуо Grande	Arroyo Grande	Arroyo Grande NE	Атоуо Grande	Oceano	Oceano Arroyo Grande	Oceano Arroyo Grande	Oceano Arroyo Grande
SITE # / DATE RECORDED	SLO-236 1958	SLO-410 1958	SLO-1796 1996	SLO-1675 1994	SLO-107 1950	SLO-393 1958	SLO-454 1958	SLO-846 1978	SLO-190 1967

**Table 3-14 (page 2)** 

	•	0						
		COMMENTS	Site is ~300' south of creek between vegetated dunes and was not relocated during the WSA survey.	Site is ~400' south of creek on sand dune and was not relocated during the WSA survey.	Site is ~1500' south of mouth of creek and was not relocated during the WSA survey.	Site was not relocated during the WSA survey.	Site is ~300' west of creek in a cultivated field and was not relocated during the WSA survey.	
6-		DESCRIPTION	"Midden site with shell and chipped stone."	"Roughly circular shell midden with water-wom chert and quartzite pebbles."	"Several tangent midden concentrations of shell and ashy sand."	"Shallow shell midden."	"Light scatter of shell and chert, scrapper, core, and mano fragment."	
		TYPE OF SITE	Prehistoric	Prehistoric	Prehistoric	Prehistoric	Prehistoric	
		AUTHOR	R. L. Hoover	R. L. Hoover	R. L. Hoover	R. L. Hoover	AWK, RJD, JEH	
1	ntinued)	TOPO	Oceano Arroyo Grande	Oceano Arroyo Grande	Oceano Arroyo Grande	Oceano Arroyo Grande	Arroyo	
	Table 3-14 (continued)	SITE#/ DATE RECORDED	SLO-189 1967	SLO-191 1967	SLO-192 1967	SLO-193 1967	1958 1958	

Site <u>CA- San Luis Obispo-393</u> was relocated on a rise, approximately 100 feet west of Arroyo Grande Creek. Situated next to a residential neighborhood, the area is now a public park with a large surficial expression of shell fragments. Recorded in 1958, this prehistoric site is described as a large village on rise overlooking Arroyo Grande Creek. At this point the creek's drainage channel is approximately 40 feet deep and 50 feet wide. Impacts to this site from changes in stream flow are not anticipated.

None of the remaining eleven known archaeological sites in the Arroyo Grande drainage could be relocated during this assessment. Descriptive data on each site is provided below.

<u>CA-San Luis Obispo-236</u> was reported destroyed during dam construction (Applied EarthWorks 1998). The site was originally recorded by Wallace in 1958 as a small campsite approximately, 100 x 150 feet in size, at the mouth of Lopez Canyon and Arroyo Grande Creek about 330 feet southwest of the old Santa Manuela School. The school has been moved and is now located near the marina (Applied EarthWorks 1998).

<u>CA-San Luis Obispo-410</u> is 1.6 miles from Lopez Dam in the Biddle Park section of Arroyo Grande Creek. Recorded in 1958 as a large workshop and campsite approximately 300 feet W of the creek, this site was not relocated during these surveys. In this area, the creek is overgrown with dense vegetation and thick poison oak and could not be thoroughly inspected along the southeastern edge of the site. The site area includes a privately owned knoll that was not inspected. This property presently has a modern house on top of it with a wide entrance driveway. The western end of the site is bisected by Lopez Road and surrounded by cultivated fields. It is doubtful that cultural resources at this location, should they exist, would be impacted by stream flow fluctuation in Arroyo Grande Creek.

Garcia and Associates recorded <u>CA-San Luis Obispo-1796</u> in 1996 prior to construction of a road at the intersection of Lopez Road and Talley Farms Road adjacent to Arroyo Grande Creek. The majority of the site is paved and extends to the intersection of Lopez Road and Orcutt Road. The drainage channel of the creek is approximately 30-40 feet deep at this point.

Access to the creek bank at Strother Park allowed approximately 200 feet of creek area to be surveyed in an area subject to seasonal flooding. There is a sign approximately 300 feet from the creek designating this area as a Chumash Historical Site, although the UCSB clearinghouse provided no information on this resource during the record search. No cultural materials were observed.

<u>CA-San Luis Obispo-408</u> was recorded in 1958 as a light scatter of shell and chert, approximately 300 feet west of the creek. The site is in a cultivated field southwest of the intersection of Highway 101 and Arroyo Grande Creek and was not relocated during these surveys.

<u>CA-San Luis Obispo-846</u> was recorded in 1978 as a prehistoric food-processing site approximately 500 feet from Arroyo Grande Creek. It was not relocated during these surveys and was probably destroyed during construction of the sewage treatment plant.

<u>CA-San Luis Obispo-454</u> was recorded in 1958 as a prehistoric campsite littered with shell and chert fragments. It is situated approximately 300 feet south of the mouth of Arroyo Grande Creek and 450 feet east of the shoreline and was not relocated during these surveys.

CA-San Luis Obispo-189, CA-San Luis Obispo-190, CA-San Luis Obispo-191, CA-San Luis Obispo-192, and CA-San Luis Obispo-193 were recorded by Hoover in 1977 as

middens located on sand dunes approximately 350-1,500 feet south of the creek and were not relocated. This area is now part of Pismo Dunes Natural Preserve.

No other recorded sites were relocated and no new archaeological sites were observed during the field survey.

Construction activity associated with implementing non-flow elements of the HCP (e.g., riparian planting, vegetation control, construction of instream habitat, etc.) would potentially expose archaeological sites. In the event that an archaeological site is discovered, specific mitigation actions and protocols have been developed as outlined in Appendix C to avoid and mitigate potential damage and disruption to the site. Water level fluctuations in Lopez Lake may potentially impact site SLO-CA-373 by causing increased erosion and/or exposing more of the site for longer periods of time for collection of artifacts by "pothunters." However, the effect of the lake operation (lake itself as well as recreation impacts) since 1969 has likely been causing an adverse effect on the site. The proposed project may be adding to the effect already occurring to the site. Mitigation has been proposed to offset the proposed project's impact to a level of insignificance. These avoidance and mitigation actions are included as part of the HCP program.

## 1.10.4 Ethnographic and Prehistoric Background

This section summarizes the cultural history of the Arroyo Grande Creek watershed based on Applied EarthWorks (1998), Greenwood (1978), and Moratto (1984).

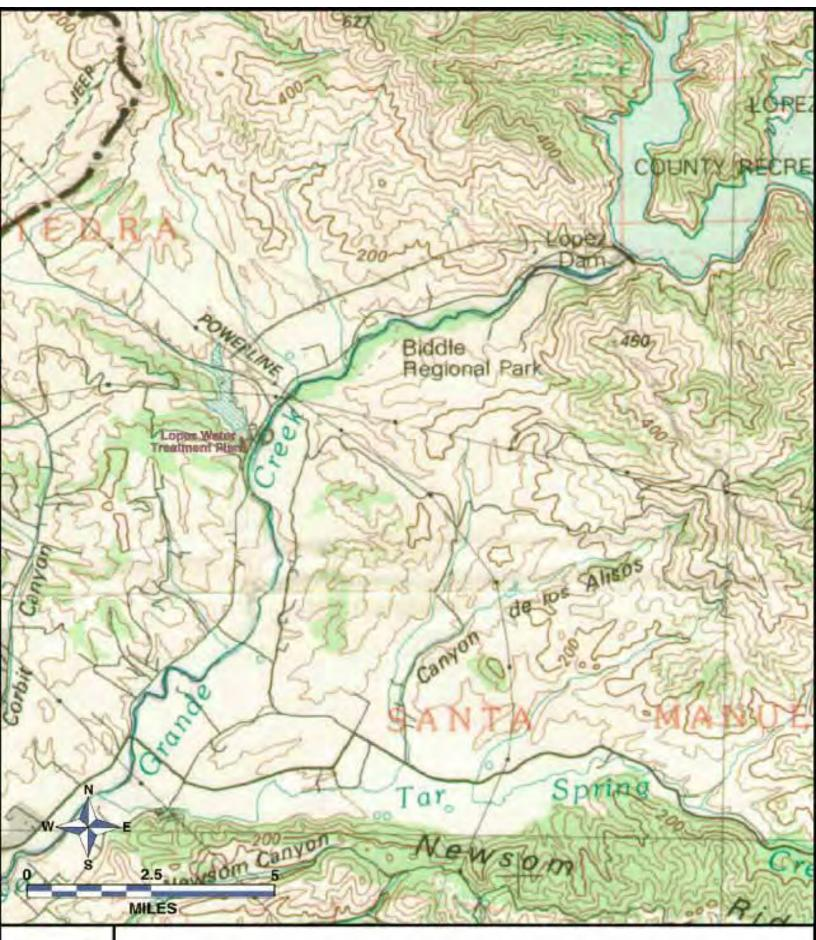
The San Luis Obispo area and the Arroyo Grande Creek watershed are the northernmost parts of the south central coast region of California historically occupied by the Chumash. The prehistory of the region can be divided into four periods based on changes in economy and technology, social organization, and population size (King 1990; Rogers 1929; Wallace 1953; Warren 1966). The earliest documented remains are associated with Paleoindians (12,000-9,000 years ago). Paleoindian sites in coastal California contain flaked stone tools but lack the milling stones common in later periods. Dates of 9,000 years before present (B.P.) have been obtained from several sites in San Luis Obispo County. CA-SL0-2 at Diablo Canyon also contains a paleocoastal component (Greenwood 1978; Morratto 1984).

Later period sites are more common, reflecting better preservation and increasing population size. Milling stone sites (9,000-5,000 years ago) indicate more reliance on gathered resources, such as seeds and shellfish than on fishing and hunting. Mortars and pestles, projectile points, and diverse land and sea-animal remains became prevalent in sites of 5,000-2,000 years ago. About 2,500 years ago, sites gradually began to reflect the sophisticated and fully maritime culture of the coastal Chumash (Erlandson 1993). The Chumash of this period lived in well-organized towns of up to 1,000 people. Their culture featured hierarchical social organization, occupational specialization, a money-based economy, extensive trade, use of plank boats, and many kinds of material goods (Applied EarthWorks 1998).

The proposed HCP area is in territory historically occupied by Obispeño Chumash, the northernmost speakers of seven related Chumash languages (Gibson 1991, 1997; Greenwood 1978; Kroeber 1953). Chumash and Obispeño material culture, social organization, traditions and rituals, and cosmology are described in Blackburn (1975), Greenwood (1978), Gibson (1983), Grant (1966), Hudson and Blackburn (1982), Hudson and Underhay (1978), Hudson et al. (1978), King (1982), and Johnson (1988).

Chumash contact with Europeans began with Spanish exploration in 1542 (Landberg 1956). In 1769, the Portolá expedition traveled overland from San Diego to Monterey,

journeying inland to Morro Bay, and passed through the project area again on their return in 1770. Mission San Luis Obispo de Tolosa was founded in 1772, the first Spanish establishment in Chumash territory (King 1984). Most Obispeño were living at the mission or its outposts by 1804. By the time of secularization in 1834, missionization and disease had virtually eliminated the Chumash and their culture (Applied EarthWorks 1998), although there has been resurgence in cultural tradition by remaining Chumash in recent decades.





## FIGURE 3-1 MUNICIPAL WATER SUPPLY FACILITIES, ARROYO GRANDE CREEK LOCATION

Note: Scale is subject to inaccuracies through distortion in production.





# FIGURE 3-18 AIR AND WATER TEMPERATURE MONITORING LOCATIONS WITHIN ARROYO CREEK

Note: Scale is subject to inaccuracies through distortion in production.





## FIGURE 3-19 WATER QUALITY MONITORING LOCATIONS WITHIN ARROYO GRANDE CREEK

Note: Scale is subject to inaccuracies through distortion in production.





FIGURE 3-24 STREAM REACHES USED IN SUMMARIES OF ARROYO GRANDE CREEK FISH HABITAT SURVEY INFORMATION.

Note: Scale is subject to inaccurentcies through distortion in production.

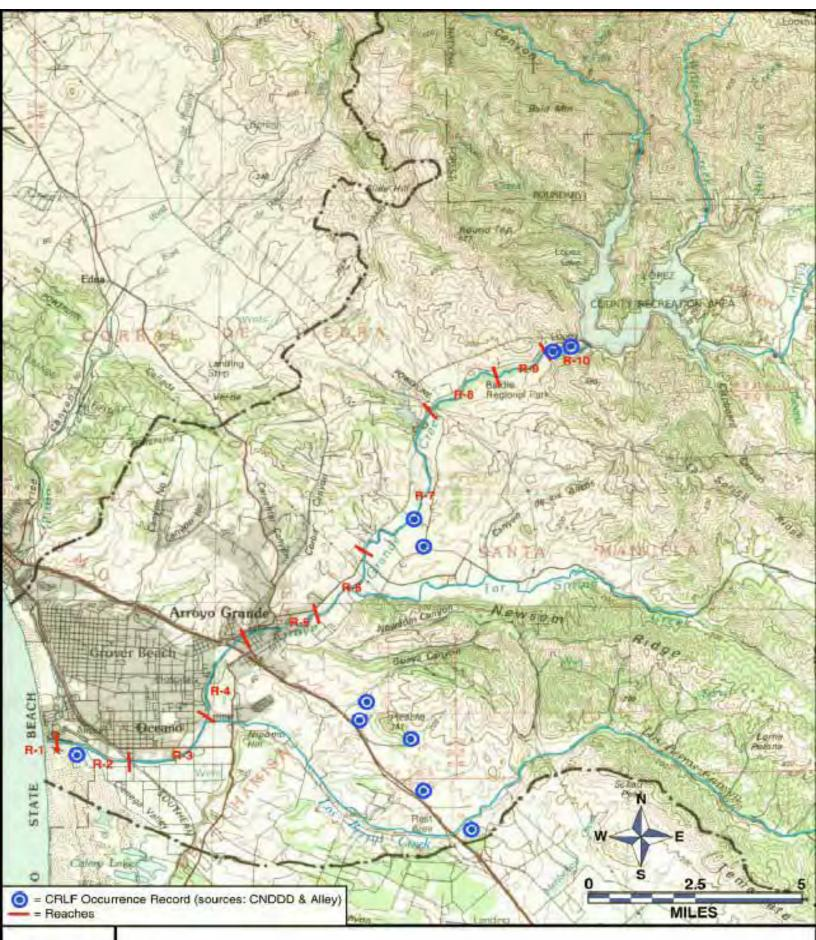
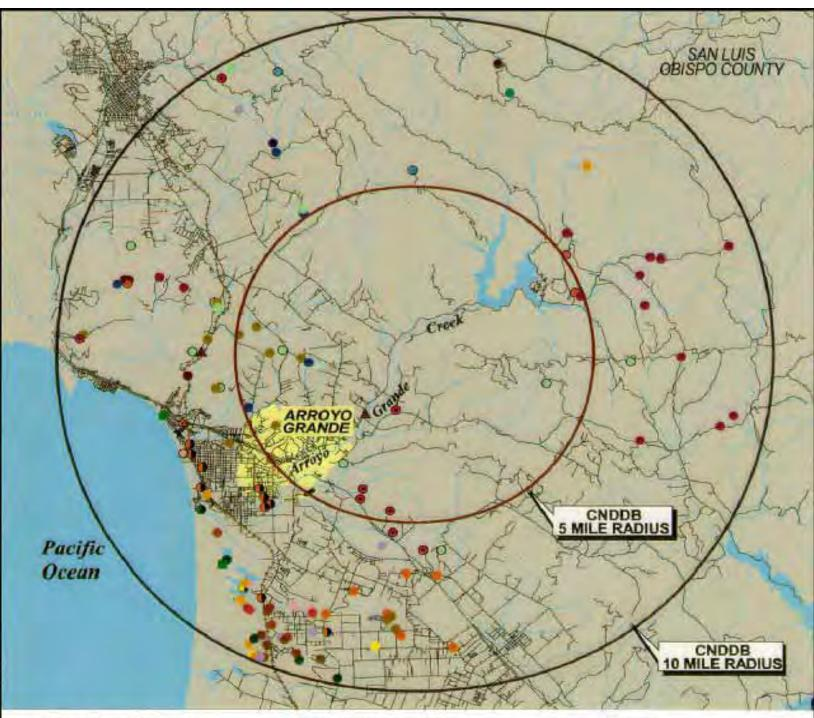




FIGURE 3-25 WILDLIFE / VEGETATION SURVEY REACHES

Note: Scale is subject to inaccurentcies through distortion in production.



- Beach Spectaclepod
- Black-flowered Figwort
- Brewer's Spineflower
- Crisp Monardella
- Dune Larkspur
- Dwarf Soaproot
   Gambel's Watercress
- Indian Knob Mountainbalm
- Kellogg's Horkelia
- La Graciosa Thistle
- Marsh Sandwort

- Nipoma Mesa Lupine
- Ojai Fritillary
- Pismo Clarkia
- San Luis Mariposa Lily
- San Luis Obispo County Lupine
- San Luis Obispo Monardella
- San Luis Obispo Sedge
- Sand Mesa Manzanita
- Santa Lucia Manzanita
- Santa Margarita Manzanita

- Surf Thistle
- Well's Manzanita
- Mimic Tryonia
- Monarch Butterfly
- White Sand Bear Scarab Beetle
- Southern Steelhead
- Tidewater Goby
- California Red-legged Frog
- California Condor
- Western Snowy Plover



FOOTHILL ASSOCIATES ENVIRONMENTAL CONSULTANTS @1999



FIGURE 3-26 RESULTS OF THE CALIFORNIA NATURAL DIVERSITY DATABASE SEARCH FOR REPORTED SPECIES OCCURRENCE WITHIN 5 - AND 10-MILES OF ARROYO GRANDE CREEK

## 4.0 ALTERNATIVES, INCLUDING PROPOSED ACTION

In developing the HCP, a variety of potential alternatives were identified and evaluated. The Proposed (Preferred) Alternative includes an instream flow schedule for ensuring steelhead passage, spawning and egg incubation, and juvenile rearing. The proposed alternative also includes removal of the Arroyo Grande stream gage to improve steelhead passage. The proposed alternative would establish a Conservation Account to fund habitat enhancement measures within Arroyo Grande Creek including such things as improvements in spawning gravel quality and availability, juvenile rearing habitat, passage improvements, environmental easements, and habitat enhancement to benefit red-legged frog. The proposed alternative also includes a public education/awareness program regarding opportunities to enhance habitat conditions and protect steelhead and red-legged frogs within the Arroyo Grande Creek watershed.

Other alternatives evaluated included the potential for improving steelhead and red-legged frog habitat and protection exclusively through increased instream flows (Alternative 2), and providing improved habitat and steelhead and red-legged frog protection exclusively through non-flow physical habitat enhancement actions (Alternative 3). Construction of a steelhead hatchery at Lopez Dam was evaluated as an alternative. Providing passage for steelhead to access habitat upstream of Lopez Dam (e.g., fish ladder at the dam or trap-and-truck) was considered as an alternative. Consideration was given to a regional 10(A)(1)(B) Habitat Conservation Plan (HCP) developed by a variety of local agencies as part of a more comprehensive HCP for watersheds and protected species within San Luis Obispo County. The No Action Alternative was also considered, continuing operation of Lopez Reservoir and instream flows within Arroyo Grande Creek, with no additional consideration of modifications to habitat conditions within the creek to enhance aquatic habitat and provide protection for either steelhead or red-legged frogs. The following sections briefly describe the alternatives.

## 4.1 ALTERNATIVE 1: PROPOSED (PREFERRED) ACTION

The proposed (preferred) HCP action includes an instream flow schedule to support steelhead habitat (passage, spawning and egg incubation, juvenile rearing, emigration, and ramping rates) based on inter-annual variability in precipitation and runoff within the watershed and reservoir storage. The instream flow schedule for steelhead would be operated conjunctively with storage and releases from Lopez Reservoir to meet municipal and agricultural water demands (Section 3.2). The Proposed Alternative includes removal of the Arroyo Grande Creek stream gage to facilitate and improve adult and juvenile steelhead migration. Non-flow actions include habitat enhancement for steelhead spawning, egg incubation, and juvenile rearing, improved fish passage at low-flow road crossings, and road-crossings equipped with culverts. Habitat improvements have also been identified to benefit red-legged frogs including the potential to dedicate and manage the District's 37-acre terminal reservoir (Section 3.2) as a wetland habitat. Conservation actions may include securing environmental easements along the stream corridor to benefit steelhead, red-legged frogs, and aquatic resources in Arroyo Grande Creek. Non-flow habitat enhancement would be managed under an adaptive management program funded by a Conservation Account established as part of this HCP. Best Management Practices (BMP's) will be the basis for vegetation control and maintenance performed by the District as part of operations and maintenance within Arroyo Grande Creek. A public education/awareness program will be implemented to inform local landowners and other interested stakeholders about habitat enhancement and protection measures for both steelhead and red-legged frogs and facilitate similar habitat enhancement and protection by other parties.

Since many of the potential passage improvement and habitat sites for steelhead and red-legged frogs occur on private property, the District will need to secure conservation easements and access in order to conduct many, if not all, of these projects. These activities are briefly described below.

## 4.1.1 Instream Flow Schedule for Steelhead

Analyses of historical hydrologic conditions within the Arroyo Grande Creek watershed, Lopez Reservoir operations and storage, contractual delivery requirements, and operations for conjunctive water use were performed to develop an instream flow schedule for steelhead as part of this HCP (Section 3.3). Field studies were evaluated to estimate streamflow requirements for adult steelhead passage and habitat conditions for steelhead spawning and juvenile rearing. The resulting instream flow schedule balances water supply and availability, given the variable hydrologic conditions within the area and competing water demands. The instream flow schedule also balances flow releases from Lopez Reservoir for steelhead passage during the winter and spring, and year-round baseflows to support steelhead spawning, egg incubation, and juvenile rearing. The Lopez Reservoir - Arroyo Grande Creek hydrologic model was used to evaluate impacts of the instream flow schedule on reservoir storage, assuming hydrologic conditions within the watershed between 1969 and 2000 represent future hydrologic conditions. The operational criterion used to establish instream flow was to maintain a minimum 9,000 AF within Lopez Reservoir (minimum pool of 4,000 AF, and reserve storage of 5,000 AF) throughout the 1969-2000 hydrologic sequence.

The 9000 AF minimum storage criterion used in these analyses reflects the current minimum storage requirement contained in the Davis-Grunsky contract between the State and District (Section 3.3.3). In addition, since storage within Lopez Reservoir is also required to meet municipal contractual requirements and downstream agricultural needs (Section 3.3.3), prudent water supply operational planning supported the inclusion of a minimum reservoir storage, above minimum pool, as a partial buffer against the likelihood that future hydrologic patterns within the Arroyo Grande Creek watershed could experience more severe or prolonged drought than recent historic hydrologic conditions (1969-2000; Section 3.3.7) used to model HCP alternatives. Based on these considerations, a 9000 AF minimum reservoir stage criterion was established for evaluating the effects of various HCP alternatives on reservoir operations. If results of the hydrologic modeling showed that an HCP alternative reduced reservoir storage below the 9000 AF minimum criterion, the HCP alternative was concluded to be infeasible. The same operational criterion and hydrologic sequence was used in the hydrologic modeling to compare and evaluate each of the alternatives.

The Lopez Dam release schedule for steelhead contained in the Proposed Alternative includes the following components:

• Spawning and egg incubation flows between January 1 – April 30: release 6 cubic feet per second (cfs) if December 31 reservoir storage is greater than 30,000 AF. If reservoir storage is less than 30,000 AF, but greater than 25,000 AF, release 3 cfs or the average inflow over the previous 14 days, whichever is less. If reservoir storage is less than 25,000 AF, the Technical Committee would be consulted to establish instream flow releases. Spawning and egg incubation flows were derived using information on instream habitat conditions observed during habitat typing (Section 3.5), and constraints on water supply availability through iterations of the hydrologic model and results of reservoir storage.

- Steelhead passage and attraction flows between February 1 through April 30: consecutive five (5) day release of 20 cfs each month if reservoir storage is greater than 30,000 AF. If possible, passage flow releases would coincide with increased streamflow from runoff within the watershed. To the extent that naturally occurring streamflow at Lopez Dam (e.g., reservoir spill) meets the 20 cfs passage criteria, no additional releases would be required from Lopez Reservoir to meet requirements of an individual passage event. Releases from Lopez Reservoir may be required to supplement naturally occurring flows, both in magnitude and duration, to achieve the passage criteria. The 20 cfs passage flow for adult steelhead migration was developed based on field surveys conducted within the creek (Section 3.9.1). Results of these surveys showed that passage flows typically ranged from 15-20 cfs at various locations. The Arroyo Grande stream gage and low-flow road crossing within the flood control reach were identified as impediments (the estimated passage flow at the road crossing was 30 cfs). The proposed (preferred) alternative includes removal of the stream gage to facilitate steelhead passage (Section 4.1.2). Passage at the low-flow road crossing would be facilitated by the combined release from Lopez Reservoir for attraction and passage (20 cfs) and the contribution of downstream tributary flow to suitable migration conditions within the flood control reach. In addition, the low-flow road crossing could be modified, if needed, as part of the HCP actions to facilitate passage at lower streamflows (Section 4.1.3).
- Juvenile steelhead rearing flows between May 1 to June 30 and September 1 to December 31: release 3 cfs if April 30 reservoir storage is greater than 30,000 AF. If reservoir storage is less than 30,000 AF, but greater than 25,000 AF, release 3 cfs or a flow equal to average inflow over the previous 14 days, whichever is less. If reservoir storage is less than 25,000 AF, the Technical Committee would be consulted to establish instream flow releases. Summer rearing flows were derived using information on conjunctive water operations for fishery habitat and releases for downstream agricultural demand, in combination with iterations of the hydrologic model to evaluate water supply availability constraints.
- Juvenile steelhead rearing flows between July 1 to August 31: release reservoir inflow or 3 cfs, whichever is greater. Summer flows between July 1 and August 31 were derived based on Lopez Reservoir water right permit conditions and opportunities for conjunction operations to meet fishery and downstream water deliveries.
- Manage reductions in reservoir releases below 100 cfs in accordance with an established ramping rate schedule shown in Table 4-1; and
- Manage increases in reservoir releases, to the extent practical, at a ramping rate not to exceed 10 cfs/hr to protect red-legged frogs.

Ramping rates for managed flows less than 100 cfs were developed from the observed flow recession within the creek prior to construction of Lopez Dam. Daily flow records were compiled for the Arroyo Grande stream gage for 1940-1950 to represent conditions within Arroyo Grande Creek prior to construction of Lopez Dam and major urban development and associated changes in land use practices within the region. Daily streamflow records were examined for January 1 through April 30 each year representing the period of greatest flow

fluctuations within the creek associated with precipitation and storm water runoff. Based on this analysis the following ramping rate schedule (Table 4-1) was developed for this HCP:

Table 4-1 RAMPING RATE SCHEDULE

Initial Reservoir Release Rate (cfs)	Maximum Ramping Rate Change in flow/day
75-100	20
50-74	8
35-49	5
20-34	3
19-Oct	1
9-May	1
<5	1

## 4.1.2 Passage Improvements at Arroyo Grande Gage

The stream gage at Arroyo Grande (Figure 3-2), owned and operated by the District, is approximately 7.5 miles downstream of dam. The gage impedes steelhead passage at low and moderate stream flow, although the presence of spawning steelhead upstream from the gage clearly demonstrates that the gage is not impassible to migrating fish under present conditions. Improving passage at the gage for migrating adult steelhead would improve access to suitable spawning and juvenile rearing areas over a wider range of flow conditions than currently possible. Passage improvements would reduce vulnerability of adult steelhead to illegal harvest (poaching) within the pool immediately downstream of the existing gage weir. Modifications to the site to facilitate adult and juvenile downstream migration would reduce stress and mortality during passage over the existing weir and plunge pool.

Based on the physical characteristics of the Arroyo Grande Creek stream gage it was determined that the structure would impede the up- and downstream migration of steelhead under moderately high-flow conditions, and may serve as a complete migration barrier under low-flow conditions. Consideration was given to the design and construction of a fish ladder as part of this HCP that would provide improved steelhead passage at the stream gage over a wider range of flow conditions. Based on a preliminary analysis of the cost and maintenance requirements for a fish ladder at the stream gage site, it was decided that the preferred alternative should include complete removal of the stream gage structure and rehabilitation of the stream channel to facilitate unimpeded up- and downstream migration of steelhead.

Although removal of the stream gage provides the best biological benefit for improving steelhead migration, removal of the stream gage will adversely affect the ability to monitor streamflows within Arroyo Grande Creek. Alternative streamflow measurement techniques would need to be developed to provide information on instream flows within the creek to help support continued measurement of hydrologic conditions occurring within the stream that would supplement streamflow measurements at the release structure from Lopez Dam.

Removal of the Arroyo Grande streamflow gage would require construction and demolition within the stream channel, and would be conducted during low-flow summer months. The incised channel and limited access at the site are elements that need to be factored into the permitting and planning for stream gage removal. Removal of the stream gage, however, represents a significant improvement in habitat conditions and migration opportunities for

steelhead within Arroyo Grande Creek, and will substantially improve migration opportunities as part of the HCP, when compared to existing conditions.

## 4.1.3 Conservation Account

The proposed alternative would establish a Conservation Account to fund non-flow habitat enhancement within the Arroyo Grande Creek channel and watershed to benefit steelhead and red-legged frogs. Lopez Dam adversely impacted the quantity and quality of habitat within Arroyo Grande Creek for steelhead spawning and juvenile rearing by blocking access for adult steelhead to upstream spawning and rearing habitat. Lopez Dam has also affected hydrologic conditions within the creek (e.g., flushing flows), and recruitment of gravel suitable for steelhead spawning from the upper watershed. The dam, reservoir operations, flow releases, and channel maintenance activities have also affected habitat for red-legged frogs. To address these impacts of reservoir operations on steelhead and red-legged frog habitat within Arroyo Grande Creek, the proposed project would establish a Conservation Account dedicated to habitat enhancement within the creek, and along channel margins. The Conservation Account would commit \$50,000 per year over the 20-year duration of the HCP for a total contribution of \$1,000,000.

Disbursements from the Conservation Account would be limited to projects benefiting steelhead and/or red-legged frog habitat within Arroyo Grande Creek watershed including staff time and other direct costs associated with managing projects implemented as part of this HCP and the fund itself. A Technical Committee, including representation by the District, U.S. Fish and Wildlife Service, National Marine Fisheries Service, and California Department of Fish and Game, would review proposed habitat enhancement projects each year, and recommend allocation of funds from the Conservation Account. The District would administer and manage contracts for habitat enhancement as part of the HCP. Projects would be evaluated based on anticipated cost, biological benefit for steelhead and/or red-legged frogs, and opportunities for cost sharing and participation by local stakeholders. Management and administration of the Conservation Account funds are discussed in detail in Section 7.

Non-flow habitat enhancement projects could include:

- Improved spawning gravel quality and availability through placing cleaned gravels within spawning areas, mechanical cleaning to reduce fine sediment accumulations within existing gravels, or placement of instream structures such as boulders and large woody debris to stabilize and enhance spawning gravels. Spawning gravel used as part of habitat enhancement would be sized from approximately 0.5 to 3-inch diameter, and would be washed and cleaned prior to placement within the creek. Gravel would be placed at approximately five locations within the creek, depending on access. Gravel would be placed within the creek to form spawning riffles approximately 20 feet wide, having gravel depths of 1 1.5 feet. Approximately 50 cubic yards of gravel would be placed at each site each year for a total spawning gravel augmentation of approximately 250 cubic yards per year. Gravel would be monitored as part of the adaptive management process to determine the proper placement and frequency of gravel augmentation within the creek;
- Improve quality and availability of juvenile steelhead rearing habitat through instream structures such as boulders and large woody debris (Figures 4-1 and 4-2) that promote development of additional pool and riffle areas and provide cover for rearing juveniles. Habitat improvement to create a higher frequency of holding pools within Arroyo Grande Creek would be constructed with a combination of timbers and

large woody debris, anchored within the creek to reduce the risk of debris accumulation at downstream road crossings and other structures, in combination with boulder placement. Creation of holding pools would benefit both steelhead and redlegged frog. Holding pools would be accompanied by increased instream cover and gravel deposits. One or two holding pool structures would be constructed each year during the first five years of implementation of the HCP, at an average estimated cost of approximately \$10,000, or more, per pool. Structures would subsequently be monitored to ensure adequate water depths, pool and habitat complexity, and ensure that instream structures did not result in an impediment to either up- or downstream migration of steelhead;

- Improve fish passage facilities within the creek, including modifications to the lowflow road crossing within the flood control section of the creek, modifications to culverts and/or construction of step pools to improve passage at Cecchetti Road; and consideration, if needed, to the replacement of existing culverts at Cecchetti Road with an arched road crossing and natural substrate grade;
- Environmental easements and right-of-way agreements for access to the stream along privately held lands to install and maintain habitat improvement projects, and to protect and improve stream corridor habitat;
- Improve stream corridor riparian vegetation through planting of native trees and under-story vegetation to provide greater stream shading, cover habitat, and stream bank erosion; and
- Improve stream corridor erosion control (e.g., maintenance of vegetated buffer zones, revegetation and plantings, etc.), to reduce point and non-point input of fine sediments that adversely impact steelhead spawning and juvenile rearing habitat.

In addition to habitat enhancement described above which focused on improving instream conditions for steelhead, allocations from the Conservation Account would be used to improve habitat conditions along Arroyo Grande Creek for red-legged frogs. Habitat improvement for red-legged frogs could include:

• The District currently operates a 37-acre terminal reservoir adjacent to the water treatment plant (Section 3.2) that receives water supplies from Lopez Reservoir. To improve water quality at the treatment plant, the District is considering bypassing the terminal reservoir and conveying water directly from Lopez Reservoir to the water treatment facility. Bypassing the terminal reservoir would require approvals from various agencies including the Department of Health Services.

Figure 4-1

Figure 4-2

If the District were to receive approvals for the direct diversion of water from Lopez Reservoir to the treatment plant, the terminal reservoir may not be required as part of the water supply facilities to meet service area demand. Under these conditions a commitment would be made as part of the HCP to operate and manage the terminal reservoir as a wetland to benefit red-legged frogs and other wildlife. Management of the Terminal Reservoir as wetland habitat, particularly to benefit red-legged frog, would require development and maintenance of suitable habitat areas for frogs, and consideration of predator (e.g., fish and bullfrog) control and management;

- Existing ponds at the base of the dam could be managed to improve habitat quality
  for red-legged frogs. These ponds provide excellent habitat except for the occurrence
  of bullfrogs and predatory fishes. As part of the seismic remediation project, predator
  control is being done in three of the ponds. Activities under the HCP would augment
  to existing efforts and provide long-term improvements in habitat conditions for redlegged frogs through habitat improvements and management including, but not
  limited to, predator management and control;
- At least two deep, backwater pools could be created along Arroyo Grande Creek. Deep pools in creeks, including those formed by beaver dams, provide red-legged frog breeding habitat and protect early life stages from high winter flows. This may be most beneficial in the reach between Talley Road and the dam access road with abundant overhanging cover, wider riparian borders, shallower banks, and close to known red-legged frog occurrences. If possible, pool habitat may also be created along Tar Springs Creek and other tributaries. Pools should be at least 3 to 4 feet deep and designed so they will not quickly fill with sediment. A biological monitor will be needed to oversee the construction of these pools to minimize the chances of red-legged frog being injured or killed;
- Riparian and emergent vegetation could be planted along the shoreline of the creek, and in areas adjacent to new ponds. This would enhance red-legged frog cover habitat and improve the reproductive potential for red-legged frogs along the creek. Upland habitat adjacent to the creek could also be improved by widening the riparian borders as much as possible;
- Arundo, tamarisk, cape ivy, and other nonnative plant species could be monitored and removed if they threaten habitat suitability. These plants can out-compete and ultimately replace native plants resulting in the loss of species diversity and wildlife habitat;
- The public program could encourage private landowners to develop and implement California Rangeland Water Quality Management Plans. The public education program could inform residents along the creek of the importance of avoiding chemical herbicides and pesticides, and of not removing riparian vegetation;
- Flow regimes in Arroyo Grande Creek could, to the extent possible, be regulated to mimic natural, seasonal flows. Management actions may include seasonally drawing down water levels in the late summer and fall to suppress nonnative aquatic predators, and basing real-time changes to flow releases on current environmental conditions (e.g., if it is raining, release more water);
- When increasing managed flows from the reservoir, especially peak flows, flows should be ramped up gradually (as specified in Section 4.1). When possible, ramping rates associated with increasing flow rates should not exceed 10 cfs/hour. At least in some years, water releases during red-legged frog breeding season (February to

April) should be timed to minimize scouring and stranding mortality (Kupferberg 1996).

- At least two new ponds adjacent to Arroyo Grande Creek to maximize habitat quality and availability for various red-legged frog lifestages, with:
  - A) Pond water depth at least three feet in at least one part of each pool or pond with pond water lasting until mid-August;
  - B) No more than 50 percent of the pond perimeter supporting woody plant species (e.g., willows);
  - C) At least 10 percent of the pond shoreline maintained as open habitat free of emergent vegetation;
  - D) Predatory species, including bullfrogs and crayfish, collected at the managed ponds will be permanently removed.

An expert in wetland ecology should oversee the creation of the new ponds. Although ponds can provide the highest-quality red-legged frog breeding habitat, they may be detrimental to frog populations if precautions are not taken to suppress predation. Ponds that attract red-legged frogs may also attract nonnative predators such as bullfrogs, crayfishes, and predatory fishes. If ponds dry too early in the season, red-legged frog eggs or tadpoles may desiccate. If water persists over the winter, nonnative predators may thrive.

Man-made ponds mimicking the natural seasonal water cycle are most beneficial. Red-legged frogs evolved in California's Mediterranean climate with wet winters and springs, and dry summers and falls, but most nonnative predators have not. Ponds should contain water for tadpole development at least until mid-August. Then, for predator control, ponds could be drained in late September or early October before the winter rains and remain dry for at least three days. The need for draining ponds each fall depends on whether nonnative predators are found during pond monitoring that year. Draining will reduce survival of red-legged frog predators requiring year-round water. Bullfrog eggs are laid in early summer and the majority of tadpoles do not transform until the following year. Draining will destroy bullfrog tadpoles, but adults will return once ponds refill (S. Sweet, pers. comm.). Large adult bullfrogs are major predators on red-legged frogs, and could be captured and dispatched when the ponds are being drained (S. Sweet pers. comm.). Bullfrogs are typically associated with large, deep ponds and small ponds a few meters across with considerable shallow, marshy areas would favor red-legged frogs.

New ponds should be less than 500 feet from Arroyo Grande Creek, so the creek is accessible for sheltering and dispersal. Intervening habitat could be well vegetated, preferably with riparian species, and contain no barrier to movement. Ponds should be as far as possible from predator source-areas. Resident bullfrogs quickly invade new habitats as far as 1,000 feet away. It would take longer to build up damaging numbers of bullfrogs within an area if the ponds were separated by 2 miles or more. Because raccoons are serious red-legged frog predators in many places, ponds should also be well away from urban areas and campgrounds, where there is usually a good supply of garbage or food.

The ideal pond has two main components: deep water for escape cover and shallow tadpole and juvenile rearing habitat. Deep-water escape areas should be more than three feet deep. Tadpole and juvenile rearing areas should be unshaded and shallow enough to warm quickly in the winter sun. Emergent vegetation should be established, and ponds should be planted with a combination of cattails, bulrush, spikerush, and willows. Clogging of deep habitats with vegetation would still support escape.

While grazing is consistent with pond management for red-legged frogs, special precautions could be taken for ponds sited in grazed areas. To prevent excessive trampling, the deepest portion of the pond could be fenced to keep cattle out without compromising the water source for livestock. Grazing can be an important tool in keeping shallow tadpole-rearing areas free of excessive vegetation that shades water and keeps it from heating up.

## 4.1.4 Best Management Practices (BMP) for Stream Maintenance and Vegetation Control

The proposed alternative includes implementation of Best Management Practices (BMPs) for stream corridor maintenance, sediment removal from the flood control channel, and vegetation control. Modification to vegetation control and maintenance would include provisions for mowing, application of aquatic herbicides, burning, and application of non-aquatic herbicides. Maintenance activities would also include consideration of retaining large woody debris within the creek channel to provide steelhead and red-legged frog cover habitat, if it does not impede flood control. Vegetation control and maintenance would be modified to minimize adverse impacts to red-legged frog and/or steelhead habitat, and to improve habitat quality and availability when possible.

#### 4.1.5 Public Education/Awareness

A public education/awareness program would be implemented as part of the proposed alternative using funds allocated from the Conservation Fund. The public education/awareness program would highlight habitat enhancement developed as part of the HCP, and provide information to local landowners and other stakeholders about improving instream habitat and environmental conditions for steelhead and red-legged frogs along Arroyo Grande Creek. Information would be presented on life history and identification for steelhead and red-legged frogs. A major purpose of the program would be to develop support among local landowners to provide access to the stream corridor to facilitate non-flow habitat enhancement environmental easements and activities to enhance habitat.

Public education programs would include materials for use in the science curriculum within local elementary, intermediate, and high schools. Public awareness programs would also include periodic tours of the creek to demonstrate habitat enhancement and solicit volunteer help from local sportsmen's organizations and interested stakeholder groups.

The District would prepare slides and make speakers available for presentations to local groups describing the HCP, benefits of habitat enhancement, methods for enhancing steelhead and red-legged frog habitat, and opportunities for stakeholder involvement. A short orientation will be prepared describing the HCP, identification of steelhead and red-legged frog habitat, and measures to minimize and avoid adverse effects for routine training and orientation of the District staff involved in Lopez Reservoir operations and Arroyo Grande Creek maintenance.

## 4.1.6 Priorities and Schedule of Implementation

The priorities and schedule of implementation of flow and non-flow conservation actions include:

- Implementation of the flow schedule 30 days after final approval of the HCP, to remain in effect throughout the HCP;
- Design and permitting for removal of the Arroyo Grande stream gage completed within two years of approval of the HCP. Removal of the stream gage would occur during the low-flow summer period in year three;

- Financial contribution (\$50,000) to the conservation account within eighteen months after approval of the final HCP. Subsequent contributions of \$50,000 would be made to the conservation account once per year;
- Financial contribution (\$50,000) to the monitoring account within eighteen months after approval of the final HCP. Subsequent contributions of \$50,000 would be made to the monitoring account once per year. Funding provided to the monitoring account would support field data collection and analyses designed to evaluate performance of the HCP actions, provide input to adaptive management decisions, monitor incidental take, and provide information in support of the design, construction, and operation of various actions implemented as part of the HCP to improve and enhance habitat conditions for steelhead and/or red-legged frogs;
- Non-flow habitat enhancement and conservation adaptively managed throughout the period of the HCP, based on performance monitoring. Priorities for the first five years of the HCP include:
  - A) Construction of fish passage improvements at the low-flow road crossing within the flood control section, and the culverts and road crossing at Cecchetti Road;
  - B) Solicit and where acceptable to willing landowners secure five environmental easements for access to private lands adjacent to the creek between Highway 101 and Biddle Park (Figure 4-3) to construct instream habitat improvement (Figures 4-1 and 4-2) and place/clean spawning gravels;
  - C) Spawning gravel placement within upstream reaches, with approximately 250 cubic yards per year dispersed among five sites between Biddle Park and Highway 101;
  - D) Construct two ponds for red-legged frog habitat;
  - E) In the first year after approval of the HCP, written protocols (Best Management Practices BMPs) for stream maintenance/vegetation control by the District along Arroyo Grande Creek will be developed using funds allocated from the Conservation Account and provided to CDFG, USFWS, and NOAA Fisheries for review and approval. Following approval of the BMPs the District would develop right-of-way easements for conducting work on private property within one year. No easements are required for implementing BMPs immediately after approval within the flood control channel. Best management practices for stream maintenance/ vegetation control will be implemented for District operations immediately after approval of the protocols and securing right-of-way easements;

Figure 4-3

- F) A public education/awareness program will be developed as funding becomes available within the Conservation Account after approval of the HCP. CDFG, USFWS, and NOAA Fisheries will be provided a draft copy of written material for the public awareness/education program, for review and comment;
- G) Solicit, and where acceptable to willing landowners, secure environmental easements to private lands along the creek channel to allow riparian planting and improve stream corridor erosion control during the decade of the HCP.

Following the initial phase of the HCP, conservation actions to be funded as financial resources become available within the Conservation Account will focus on:

- Solicit, and where acceptable to willing landowners secure additional environmental easements and right-of-way agreements with private property owners;
- Construction of additional instream habitat improvements;
- Continuation of spawning gravel replacement;
- Develop additional fishery habitat features within Lopez Reservoir, if water levels are low, to provide fishery habitat over a range of reservoir storage volumes to mitigate for increased reservoir elevation fluctuations attributable to implementation of the HCP;
- Contingent upon the necessary approvals and funding for a direct water diversion from Lopez Reservoir to the water treatment plant that allows the District to bypass the terminal reservoir, and upon funding for maintenance of the reservoir through the HCP Conservation Account, the District shall protect and maintain the 37-acre terminal reservoir as a managed wetland for the benefit of red-legged frogs and other wildlife. Management of the terminal reservoir as a wetland may require vegetation control and/or riparian planting, cover habitat, water level control, and other actions. Within two years of obtaining all necessary approvals and initiating direct diversion from Lopez Reservoir to the water treatment plant the District, as part of this HCP, would develop a proposed wetland management plan for the terminal reservoir for review and comment by the Technical Committee;
- Additional riparian planting and erosion control; and
- Maintenance of existing instream habitat improvement projects and fish passage facilities.

## 4.2 ALTERNATIVE 2: INSTREAM FLOW

An alternative was developed that exclusively used releases from Lopez Reservoir to provide greater instream flows in all water-year-types for spawning, egg incubation, and juvenile rearing, and provide increased passage opportunities for adult and juvenile steelhead migration between January and April. Benefits to red-legged frog habitat, if they occur, would be incidental to the flow schedule for steelhead. Increased minimum flows and periodic increased flows to benefit steelhead passage (e.g., 20 cfs) between January and April are not expected to adversely affect red-legged frog reproduction and would increase availability of slackwater habitat along the creek. Increased flows and associated habitat may, however, also increase survival of bullfrogs and predatory fish abundance within the creek.

The instream flow schedule would be managed independently of inflow or storage within Lopez Reservoir. Fishery releases would be managed conjunctively with reservoir releases to meet agricultural and municipal water demands. The alternative was not constrained by requirements to meet minimum storage within Lopez Reservoir, other than the 4,000 AF minimum pool dictated as a condition of the Davis-Grunsky contract between the State and District. The hydrologic operations model was used to evaluate the feasibility of operating Lopez Reservoir in accordance with the instream flow alternative using results of historic hydrologic patterns. Results of the feasibility analysis of the instream flow alternative, and the effects of the alternative on reservoir storage and operations, are documented in Section 5.2.

The instream flow schedule for steelhead contained in the alternative includes:

- Continuous instream flow release (baseflow) of 7 cfs from Lopez Reservoir yearround, to support instream habitat for steelhead spawning, egg incubation, and juvenile rearing;
- Increased frequency and duration of passage opportunities for adult and juvenile steelhead by releases from Lopez Reservoir of 20 cfs or greater during seven consecutive days in January, February, March, and April. If possible, passage flow releases would coincide with increased streamflow from runoff within the watershed. To the extent that naturally occurring streamflow meets the 20 cfs passage criteria, no additional releases would be required from Lopez Reservoir to meet requirements of an individual passage event. Releases from Lopez Reservoir would be required to supplement naturally occurring flows, both in magnitude and duration, to achieve the passage criteria;
- A 500 AF Fish Reserve Account would be maintained in Lopez Reservoir and used upon demand each year to supplement fisheries benefits; and
- Managed flow ramping rate (year-round; Table 4-2) would follow the ramping schedule described below:

Table 4-2 RAMPING RATE SCHEDULE

Initial Reservoir Release Rate (cfs)	Maximum Ramping Rate Change in Flow/Day
75-100	20
50-74	8
35-49	5
20-34	3
10-19	1
5-9	1
<5	1

The instream flow alternative would provide habitat benefits to steelhead through increased minimum streamflows in the absence of any additional non-flow conservation actions.

The flow schedule identified in Alternative 2 would be implemented 30 days after approval of the final HCP, to remain in effect throughout the HCP.

## 4.3 ALTERNATIVE 3: NON-FLOW PHYSICAL ACTIONS

An alternative was developed that would provide habitat benefits for steelhead and redlegged frog exclusively through non-flow physical actions, using a Conservation Account to fund non-flow habitat enhancement or provide the local cost-share, with additional funds from state, federal, or private grants, to implement a wider range of improvement actions. The Conservation Account would be funded at \$200,000 per year over the 20-year duration of the plan, for a total local contribution of \$4,000,000. Allocation of funds would be limited to non-flow habitat enhancement to benefit steelhead and/or red-legged frogs within Arroyo Grande Creek and watershed. Proposals for habitat enhancement would be solicited from state, federal, and local parties, including the District. A Technical Committee, with representatives from National Marine Fisheries Service, U.S. Fish and Wildlife Service, California Department of Fish and Game, and the District, would recommend allocation of funds from the Conservation Account. The District would be responsible for administration and contract management.

A wide range of non-flow habitat enhancement measures would be evaluated under this alternative. Selection of projects for funding would be based primarily on the costs and biological benefits for steelhead and/or red-legged frogs.

Non-flow habitat enhancement evaluated as part of this alternative include modifications to the Arroyo Grande Creek channel between Lopez Reservoir and Rodriguez Bridge, improvements in spawning gravel quality and availability, improvements in juvenile rearing habitat, and improvements in fish passage at various locations within the creek. Potential non-flow habitat enhancements are briefly discussed below.

## **4.3.1** Channel Modification in Upper Reach

Habitat within Arroyo Grande Creek immediately downstream of Lopez Dam was modified by borrow pits and changes in channel alignment during construction of Lopez Dam. The borrow pits are large, relatively deep pools (lacustrine habitat) with low water velocities and do not provide high-quality habitat for steelhead spawning or juvenile rearing. The borrow pits do provide habitat for predatory fish (e.g., largemouth bass), birds and bullfrogs (which prey on red-legged frogs).

Modifications to Arroyo Grande Creek within the upper reach at the abandoned trout hatchery also reduced habitat quality and availability for steelhead and/or red-legged frogs. Further downstream, at the DWR mitigation site, percolation of streamflow dewaters a portion of Arroyo Grande Creek at reservoir release rates less than approximately 5 cfs (Section 3.5).

The Lopez Dam Remedial Project includes the addition of two new pools for red-legged frogs as well as stream gravel enhancements for steelhead, both to occur on District property downstream of the dam.

Physical modifications within the upper reach of Arroyo Grande Creek can improve habitat quality and availability for steelhead and red-legged frogs. Physical modifications could include a separate stream channel to provide habitat suitable for steelhead spawning and juvenile rearing between the dam outlet and the DWR mitigation site. The stream channel could be equipped with flow control structures to allow some of the streamflow to stay within the channel, and some of the flow to pass into the borrow pits and remnants of the existing channel. Controlled releases from the stream to the borrow pits would continue to support wetlands and wildlife habitat within the pools and provide local ground-water recharge. The separate channel would parallel the existing Arroyo Grande Creek channel for 1,000-1,500 feet. Creating pool habitat along this section could also create potential breeding habitat for red-legged frogs. Creation of the channel would require environmental easements and right-of-way agreements along privately held lands, and would represent a major construction project. Development of a separate stream channel to provide habitat benefits to steelhead and red-legged frogs, would require detailed geologic, geomorphic, and hydraulic analyses to be compatible with baseflow

and peak flood flow events. Channel maintenance affected by sediment deposition and erosion and periodic inundation of the floodplain areas would need to be considered to insure long-term habitat benefits.

An alternative to a bypass channel would be an impassable barrier to upstream steelhead migration near the DWR mitigation site or Biddle Park. The passage barrier would prohibit steelhead access to the borrow pits, where there is poor spawning and juvenile rearing habitat. The passage barrier would restrict adults to downstream spawning areas where additional habitat enhancement to increase availability and quality of spawning and juvenile rearing habitat would be constructed. The steelhead passage barrier would eliminate access to approximately 6,500 feet of creek channel and borrow pit areas. Passage barriers to restrict steelhead access to existing habitat is counter to NOAA Fisheries policy guidance.

Channel modifications may be developed for the DWR mitigation site to reduce the frequency of stream dewatering at lower flows. These modifications may include changes to the width of the creek in the low-flow section and modifications to change local gravel permeability (e.g., installation of a clay layer beneath the existing gravel substrate). Surface flows within the area and localized percolation rates are also influenced by local ground-water pumping to meet irrigation demands. Non-flow alternatives to reduce ground-water pumping in the area may include a separate water supply pipeline from Lopez Reservoir to meet irrigation demand within the area downstream to approximately Biddle Park.

#### 4.3.2 Spawning Gravel Enhancement

The quality and availability of spawning gravel within Arroyo Grande Creek would be improved and enhanced by placing cleaned gravels within spawning areas, mechanical cleaning to reduce fine sediment accumulations within existing gravels, or placement of instream structures such as boulders and large woody debris to stabilize and enhance spawning gravel areas. Habitat surveys within the creek showed that spawning gravel availability was low (Section 3.5). In many areas, spawning gravel has been impaired by deposition and accumulation of fine sediments. Additional non-flow actions to benefit spawning gravel quality include expansion of vegetated riparian buffer zones and actions to reduce erosion.

#### 4.3.3 Juvenile Rearing Habitat Enhancement

Non-flow habitat actions to improve the quality and availability of juvenile steelhead rearing habitat include instream structures such as boulders and large woody debris to promote development of additional pool and riffle areas and provide additional cover for rearing juveniles.

#### 4.3.4 Passage Facilities

A number of passage impediments have been identified within Arroyo Grande Creek, affecting migration of steelhead. These passage impediments include the low-flow road crossing within the flood control section, culverts associated with the road crossing at Cecchetti Road and the Arroyo Grande Creek stream gage. Passage improvements at the Arroyo Grande Creek stream gage, implemented as part of this alternative, would include construction and operation of a fish ladder or similar passage facility. Improvements to fish passage at Cecchetti Road may include step pools downstream of existing culverts, modification to culverts to improve passage, or replacement of existing road crossings with an arched bridge and natural substrate grade.

Modifications to the low-flow road crossing can be made to improve steelhead passage at lower streamflows than under existing conditions.

#### 4.3.5 Priorities and Implementation Schedule

The priorities and implementation schedule for non-flow conservation actions as part of Alternative 3 would include:

- A feasibility study in the two years after final approval of the HCP evaluating engineering design, construction requirements, environmental easements and right-of-way agreements, environmental constraints, potential adverse environmental impacts, and requirements for environmental documentation/permitting for channel modifications within the upper reach of Arroyo Grande Creek. The feasibility study would include cost estimates for final design, permitting, and construction of channel modifications. Depending on the feasibility analysis, the cost, and the time required to complete design, permitting, and construction, channel modifications may take 3-5 years to complete;
- Spawning gravel and juvenile rearing habitat enhancement projects would be similar to those described for Alternative 1. These non-flow enhancement projects would require environmental easements and right-of-way agreements for access to Arroyo Grande Creek, and would be preferentially located in areas upstream of the Highway 101 Bridge. If a modified stream channel is constructed, non-flow habitat improvement projects would occur within the modified channel upstream of Rodriguez Bridge. The non-flow habitat improvement would include a minimum of 5 sites (depending upon environmental easements and access) where habitat enhancement projects similar to those shown in Figures 4-1 and 4-2 would be installed, in addition to spawning gravel placement in the creek;
- Passage improvement projects under this alternative would not be initiated until year five of the HCP. Selection of passage improvement projects would be based, in large part, on the cost of channel modifications within the upper reach and the non-flow habitat improvement projects implemented within the first five years. Remaining funds within the conservation account would be allocated for expenditure over years 5-20 of the HCP for:
  - A) Repair and maintenance of the modified channel, spawning gravel enhancement, and juvenile rearing habitat enhancement;
  - B) Construction of a fish passage facility at the Arroyo Grande stream gage; and
  - C) Improvements to fish passage at the low-flow road crossing within the flood control reach and road-crossing culverts at Cecchetti Road.

#### 4.4 ALTERNATIVE 4: STEELHEAD HATCHERY

In the past, a trout hatchery had been operated at Lopez Dam, where releases from Lopez Reservoir pass through a series of raceways used for rearing. The trout hatchery was removed as part of the Lopez Dam seismic remediation project. As an alternative for supporting steelhead within Arroyo Grande Creek, a steelhead hatchery could be re-established at the dam. The steelhead hatchery would use broodstock from the South-Central California Coast Steelhead Evolutionarily Significant Unit (ESU) to rebuild the steelhead population within Arroyo Grande Creek. The hatchery would operate as a supplementation to enhance recovery of wild (in-river) spawning steelhead within the creek, in accordance with genetic principles designed to maintain

genetic integrity and life history diversity of steelhead within the ESU. Juvenile steelhead produced within the hatchery could be released into Arroyo Grande Creek as fry or fingerlings, using the creek as rearing areas, or could be reared in the hatchery to yearling smolt stage and released into the creek for emigration to the ocean. Water for the hatchery would be provided from Lopez Reservoir. The hatchery would be managed to support runs of returning adult steelhead of approximately 200-500 fish. The capital, operating, and maintenance costs for the steelhead hatchery would be provided as part of this HCP.

Design of the hatchery would be initiated within 18 months following approval of the final HCP, and provided to CDFG, USFWS, and NOAA Fisheries for review and approval prior to initiating construction. An operations plan for the hatchery would be provided to resource agencies for review, covering brood stock selection, genetic testing, disease control, and juvenile out-planting strategies for hatchery operations. The total cost for the hatchery, including design, construction, operations, and maintenance will not exceed four million dollars over the 20-year duration of the HCP.

Following final approval of the engineering design and operating plan for the steelhead hatchery, environmental documentation, permitting, and solicitation of construction bids would occur. Construction of the hatchery would require approximately 1-2 years. Based on planning, design, and construction it is estimated that the hatchery would be operational within 5-7 years of approval of the final HCP. The steelhead hatchery would remain in service throughout the remainder of the HCP period.

#### 4.5 ALTERNATIVE 5: PASSAGE UPSTREAM OF LOPEZ DAM

Lopez Dam is an impassable barrier to upstream migration of adult steelhead, which eliminated access to upstream spawning and juvenile rearing habitat. As an alternative, opportunities were evaluated for re-establishing steelhead passage and access to these upstream habitats. Options include a fish ladder at Lopez Dam or a trapping facility and trucking operation to release steelhead upstream of the reservoir. The total cost for upstream passage facilities, including capital, operating, and maintenance costs would be expected to exceed \$4,000,000 over the period of the HCP.

#### 4.5.1 Fish Ladder

Construction of a fish ladder is an alternative for steelhead passage at Lopez Dam. The fish ladder would need to accommodate a vertical rise of approximately 166 feet from the existing stream surface to the crest of the dam and operate over a wide range of flows within Arroyo Grande Creek during the winter and spring steelhead passage period. The fish ladder would be designed in consultation with CDFG and NOAA Fisheries to meet passage design criteria. The fish ladder at Lopez Dam would be substantially higher than any existing ladder facility in California. As a result of the height and subsequent length of the passage facility, a number of resting pools would be required to accommodate upstream passage.

Assuming a 10 percent slope for the fish ladder, the facility would be approximately 1,700 feet or more in length. Because of the size and length of the fish ladder, and the range of flows to be accommodated, detailed engineering and seismic analyses would be required to ensure the facility is compatible with seismic stability requirements, integrity, and operations of Lopez Dam. The fish ladder operates to provide for steelhead passage only during the January-April period. The frequency of operation and the resulting passage flows through the fish ladder would be determined based upon reservoir storage elevation.

#### 4.5.2 Trap and Truck

The trap and truck operation would include construction of an adult steelhead capture facility within Arroyo Grande Creek. The adult capture facility would include a weir, fyke net, and live car adult steelhead holding area. Adult steelhead collection would occur near the DWR mitigation site or other suitable location where access to the creek and adult collection facility is possible for a transport truck. Adult steelhead collected in the trap would be transported upstream for release at the boat ramp within Lopez Reservoir. The adult steelhead trap and truck operation would operate each year between January and April.

Two options exist within the trap and truck strategy for the downstream migration of juvenile and/or adult steelhead. The first option is to allow the downstream migrants to pass through Lopez Reservoir and over the existing spillway or through the Dam outlet structure. Passage over the spillway would occur only in high flow years. The alternative would be to construct a second trapping location within the dominant tributary upstream of Lopez Reservoir. The trapping facility would include a weir, fyke net, and live car holding area for juveniles and adult steelhead collected during downstream migration. The downstream migrant trap would operate from February through May. Juvenile and adult steelhead collected at the downstream migrant trap would be transported to the downstream access location (e.g., immediately downstream of the adult trapping facility near the DWR mitigation site or other suitable location).

#### 4.5.3 Priorities and Schedule for Implementation

Priorities and schedule for implementation of Alternative 5 would include:

- An engineering feasibility study would be conducted in the two years after final approval of the HCP to evaluate the potential for a fish ladder at Lopez Dam. The feasibility study would consider design and construction of a fish ladder, structural support, flow requirements, preliminary construction costs, and an analysis of effects on seismic stability and operations of the existing dam and reservoir. The feasibility study would be performed in consultation with fish passage engineers from CDFG, USFWS, and NOAA Fisheries. The feasibility assessment would also consider constraints and potential success of the fish ladder in providing upstream and downstream steelhead passage;
- Based on the initial feasibility study, a decision would be made in year three regarding further engineering design and analysis of the fish passage option at Lopez Dam. If the feasibility study shows fish passage would be successful at the dam, a more detailed engineering design and analysis would be initiated. Prior to soliciting construction bids, the final engineering design for the fish passage facility would be provided to CDFG, USFWS, and NOAA Fisheries for review and approval. Construction of the fish passage facility would occur during the low-flow summer period and would require 1-2 years to complete. Initial operation of a fish ladder would be expected 5-7 years after HCP final approval, depending on reservoir storage and hydrology;
- The design of trap and truck operations including the trapping facility for upstream migrant steelhead, a decision regarding trapping of downstream migrant steelhead, and operating protocols and procedures for the trap and truck operation would be developed in the two years following approval of the HCP. Trapping facilities would be installed during the third year of the HCP and would operate throughout the HCP.

The trap and truck operation would be discontinued in the event that a fish ladder or passage facility is constructed at Lopez Dam.

#### 4.6 ALTERNATIVE 6: PARTICIPATE IN REGIONAL 10(A)(1)(B) PERMIT

As part of the proposed (preferred) alternative, the District developed an HCP including only steelhead and red-legged frogs within Arroyo Grande Creek downstream of Lopez Dam. An alternative would involve District participation within a comprehensive regional HCP, including a variety of watersheds within the County, and potentially throughout the South-Central California Coast ESU. Such a planning effort would consider fish passage barriers, instream flow schedules, modifications to enhance aquatic and terrestrial habitat, and modifications to routine maintenance activities to protect fish and wildlife species and their habitat. Since such a planning effort would be a large, complex, multi-faceted, multi-species effort, concern has been expressed regarding the schedule for completing a regional HCP and implementing comprehensive protective measures. There is also uncertainty about the success of developing such a comprehensive HCP and the necessary coordination and cooperation required among a diverse group of stakeholders and participants.

Based upon concerns about the long-term planning required to develop a comprehensive regional HCP, and the uncertainty associated with its implementation, participation in a regional 10(a)(1)(B) permit process was not identified as the preferred alternative. The elements within the proposed alternative, however, are compatible with, and complementary to, a more comprehensive regional HCP effort to promote steelhead and red-legged frog recovery along the Central Coast, should such a regional effort be implemented in the future.

Discussions would be initiated with parties and stakeholders involved in preparation of a regional HCP within one year following final approval of this HCP. Depending on the geographic scope, species, and complexity of covered activities in a regional HCP, the time required to complete a draft and final regional HCP is uncertain. Based on the anticipated complexity of such a planning process and document it is assumed that preparation, review, and final approval of a regional HCP may take five or more years to complete.

#### 4.7 ALTERNATIVE 7: NO ACTION ALTERNATIVE

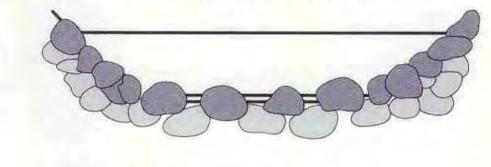
The No Action Alternative would involve continued operations of Lopez Reservoir and instream flow releases to Arroyo Grande Creek as in the past. During below average and dry years, streamflow at Arroyo Grande is reduced by reservoir operation and diversion in winter and spring, but augmented by releases from reservoir storage in summer. Figure 3-17 shows that, during dry years, streamflow at Arroyo Grande would diminish to near zero between June and August if Lopez Dam had not been constructed. With the Lopez Project in place, flow augmentation by releases from reservoir storage allows summer flow to be maintained at a higher and more stable rate than if the dam was not present. On average, total flow augmentation is about 500 acre-feet in a below average year and about 800 acre-feet in a dry year.

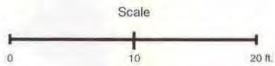
The No Action Alternative would result in continued passage impediment at the Arroyo Grande stream gage and incidental take of steelhead and red-legged frogs from flow fluctuations, lack of minimum baseflow, and loss of habitat quality and availability. The No Action Alternative would not provide financial support as a local cost share for modifying current operations to reduce fishery losses or opportunities for instream and red-legged frog habitat enhancement. The No Action Alternative would continue to result in losses and incidental take

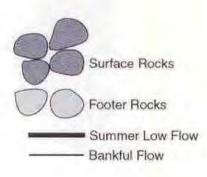
of steelhead and/or red-legged frogs. Under the No Action Alternative red-legged frogs may benefit by keeping the creek less perennial, which should decrease the predator population in some areas. However, there would be no opportunity for non-flow habitat enhancements.

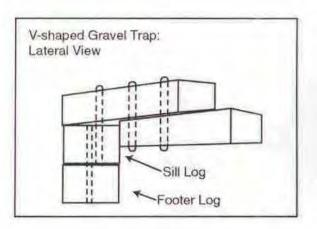
Since the No Action Alternative would not require changes in of Lopez Reservoir operations or releases to Arroyo Grande Creek or any further financial requirements for non-flow habitat enhancement, the No Action Alternative would be implemented immediately upon final approval of this HCP.

### Vortex Rock Weir (viewed from downstream)









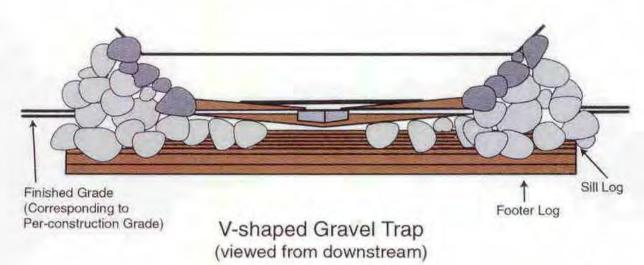




FIGURE 4-2 CROSS-SECTION VIEW OF STEELHEAD HABITAT ENHANCEMENT (NON-FLOW) ACTIONS DESIGNED TO IMPROVE SUMMER POOL HABITAT AND WINTER SPAWNING GLIDES WITHIN ARROYO GRANDE CREEK. (SOURCE: ALLEY 1997).

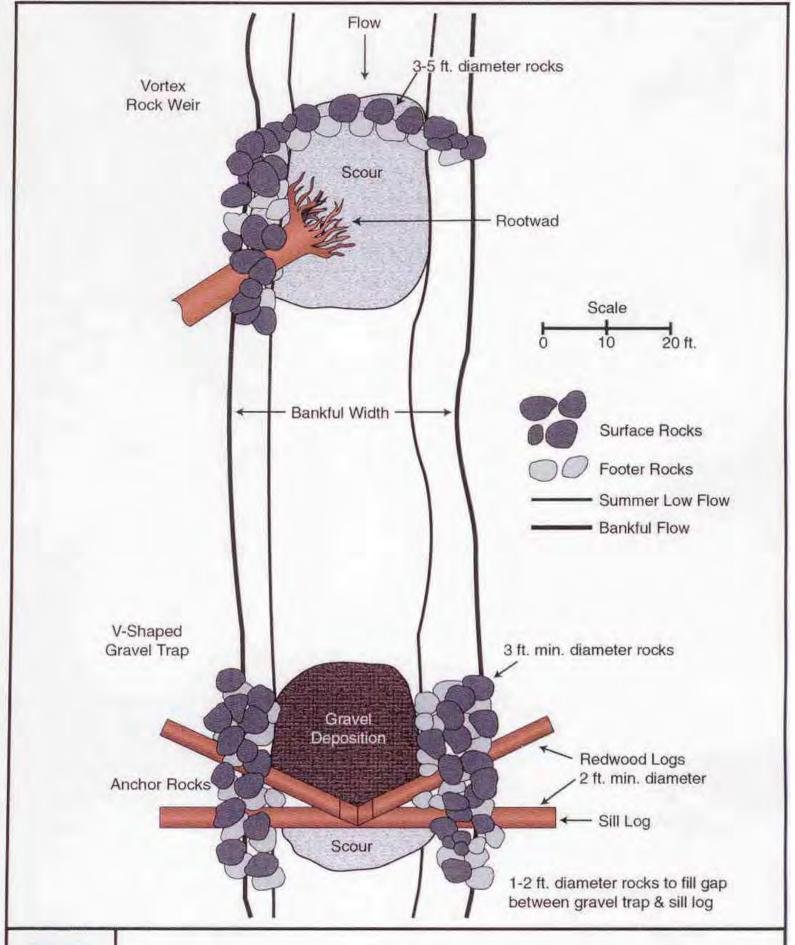




FIGURE 4-1 PLAN VIEW OF STEELHEAD HABITAT ENHANCEMENT (NON-FLOW) ACTIONS DESIGNED TO IMPROVE SUMMER POOL HABITAT AND WINTER SPAWNING GLIDES WITHIN ARROYO GRANDE CREEK. (SOURCE: ALLEY 1997).

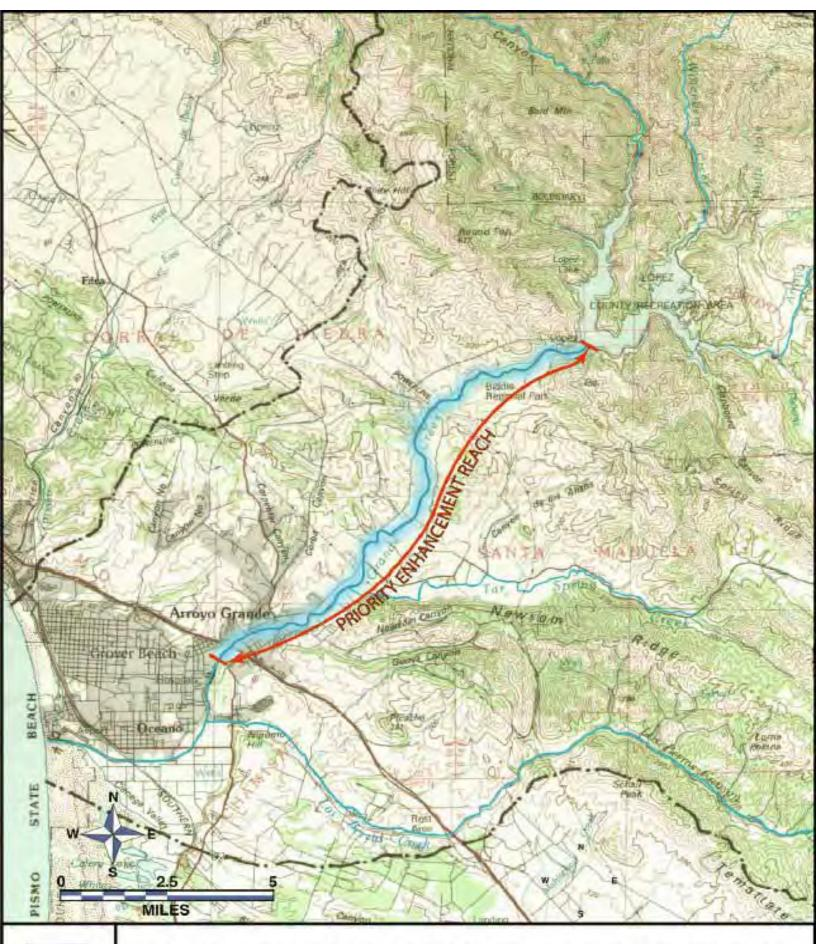




FIGURE 4-3 PRIORITY REACH FOR OBTAINING ENVIRONMENTAL EASEMENTS AND HABITAT ENHANCEMENT ACTIONS FOR STEELHEAD AND RED-LEGGED FROGS

Note: Scale is subject to inaccuracies through distortion in production.

- 1.0 FAKE LINE
- 2.0 FAKE LINE
- 3.0 FAKE LINE
- 4.0 FAKE LINE

# 5.0 EFFECTIVENESS AND FEASIBILITY, ENVIRONMENTAL CONSEQUENCES, AND INCIDENTAL TAKE ASSESSMENT FOR HCP ALTERNATIVES

#### 5.1 ALTERNATIVE 1: PROPOSED (PREFERRED) ACTION

The preferred alternative for the HCP includes instream flows and non-flow habitat enhancement to benefit steelhead and red-legged frogs. The alternative, presented in Section 4.1, includes the following instream flow schedule for steelhead:

- Spawning and egg incubation flows between January 1 April 30: release 6 cubic feet per second (cfs) if December 31 reservoir storage is greater than 30,000 AF. If reservoir storage is less than 30,000 AF, but greater than 25,000 AF, release 3 cfs or the average inflow over the previous 14 days, whichever is less. If reservoir storage is less than 25,000 AF, the Technical Committee would be consulted to establish instream flow releases;
- Steelhead passage and attraction flows between February 1 through April 30: consecutive five (5) day release of 20 cfs each month if reservoir storage is greater than 30,000 AF. If possible, passage flow releases would coincide with increased streamflow from runoff within the watershed. To the extent that naturally occurring streamflow at Lopez Dam (e.g., reservoir spill) meets the 20 cfs passage criteria, no additional releases would be required from Lopez Reservoir to meet requirements of an individual passage event. Releases from Lopez Reservoir may be required to supplement naturally occurring flows, both in magnitude and duration, to achieve the passage criteria;
- Juvenile steelhead rearing flows between May 1 to June 30 and September 1 to December 31: release 3 cfs if April 30 reservoir storage is greater than 30,000 AF. If reservoir storage is less than 30,000 AF, but greater than 25,000 AF, release 3 cfs or a flow equal to average inflow over the previous 14 days, whichever is less. If reservoir storage is less than 25,000 AF, the Technical Committee would be consulted to establish instream flow releases;
- Juvenile steelhead rearing flows between July 1 to August 31: release reservoir inflow or 3 cfs, whichever is greater.
- Manage reductions in reservoir releases below 100 cfs in accordance with an established ramping rate schedule;
- Manage increases in reservoir releases, to the extent practical, at a ramping rate not to exceed 10 cfs/hr to protect red-legged frogs.

The alternative also includes removal of the Arroyo Grande stream gage to improve adult and juvenile steelhead passage. In addition, a Conservation Account would be established to allocate funds each year to non-flow habitat enhancement projects, including improvements in passage at the low-flow road crossing and/or culvert road crossing at Cecchetti Road, spawning gravel augmentation and/or cleaning, construction of instream structures to improve habitat quality and availability for juvenile steelhead rearing and adult spawning, and securing environmental easements and right-of-way agreements along the Arroyo Grande Creek for channel maintenance in accordance with BMPs and habitat improvements. The Conservation

Account would also provide allocations to improve habitat quality and availability for red-legged frogs, including construction and operation of several instream and/or offstream pools, and the potential for dedicated management of the 37-acre terminal reservoir as wetland habitat. Stream maintenance and vegetation control along Arroyo Grande Creek by the District would be performed in accordance with Best Management Practices (BMPs) implemented through the HCP. A public education/awareness program would be implemented to provide information on habitat enhancement and opportunities for local landowners, public and private agencies and interested parties to contribute to habitat protection and improvement within Arroyo Grande Creek and watershed for red-legged frogs and steelhead.

#### **5.1.1** Effectiveness and Feasibility

The instream flow component of the proposed alternative was evaluated using the reservoir storage and hydrologic model developed as part of this HCP (Section 3.3). The model uses hydrologic data over the period 1969 through 2000 to simulate instream flow releases and resulting storage within Lopez Reservoir under baseline operating conditions and under the instream flow schedule in the proposed alternative. Baseline conditions assume no increase in agricultural demand (downstream releases). The baseline conditions further assume that municipal water delivery from Lopez Reservoir will remain at the contracted amount of 4,530 AF per year. Furthermore, baseline conditions assume no instream flow release requirements for fisheries.

Hydrologic modeling (Figure 5-1) of the instream flow schedule in the proposed alternative identified impacts to reservoir storage and water supplies. Under the assumed instream flow schedule, operated conjunctively with other downstream water demands from the Lopez Project, minimum storage levels within Lopez Reservoir would be approximately 12,600 AF under the HCP, therefore (1) Lopez Reservoir can meet municipal, agricultural, and environmental demands outlined in the proposed alternative throughout the 1969-2000 hydrologic period used in these analyses; (2) implementation of the proposed alternative instream flow schedule would impact reservoir storage and delay reservoir recharge to maximum levels, as compared to baseline conditions; and (3) minimum storage levels (12,600 AF) meet the operating criterion used in this HCP of a minimum 9,000 AF reservoir storage level (4,000 AF minimum pool, and 5,000 AF reserve storage). Therefore, implementation of the proposed instream flow schedule is feasible.

Although the alternative met the minimum reservoir storage criterion, and therefore was determined to be operationally feasible, results of the hydrologic model (Figure 5-1) showed that the HCP alternative would result in lower reservoir storage in many years when compared to current operations. The reduced storage would contribute to potential effects including (1) a reduction in the frequency and magnitude of reservoir spill; (2) reductions in water supply and supply reliability during drought; (3) adverse impacts on recreational boating on Lopez Reservoir (e.g., adverse affects on launch ramps and marina facilities resulting from lower lake levels, potential exposure of snags and other obstacles, reduced surface area and water depths, etc.);

Figure 5-1

(4) reduced habitat for warm-water fish species that support recreational angling within the reservoir; and (5) effects (both beneficial and adverse) on wildlife habitat and vegetation around the reservoir. Additional discussion of these potential adverse effects and identification of potential mitigation actions are presented in Appendix C.

Removal of the existing Arroyo Grande Creek stream gage is feasible. Access to the site would be difficult, adding to the cost of the facility removal and channel rehabilitation, but would not make it infeasible. Removal of the stream gage would eliminate an existing passage impediment and would provide better benefit to steelhead passage than other alternatives (e.g., a fish ladder).

Funding for the HCP Conservation Account by the District would be accomplished through incremental charges on Lopez Project water rates. The District would administer Conservation Account funds, with allocation recommendations by the Technical Committee, as discussed in Section 6. Funding of the account and allocation of funds for non-flow habitat enhancement is feasible for inclusion as part of the proposed alternative.

The feasibility of specific non-flow habitat enhancement projects has not been determined. In many cases habitat enhancement would be constructed in areas currently under private ownership. The District would need to secure environmental easements and right-of-way to selected project sites to construct and maintain habitat enhancement features. In addition, project-specific environmental documentation, permitting, and other approvals would be required before individual habitat enhancement projects may be implemented. The feasibility of individual habitat enhancement projects to improve conditions for steelhead or red-legged frogs would need to be determined on a project-specific basis.

Implementation of BMPs for stream maintenance and vegetation control is feasible. BMPs would be provided to state and federal resource agencies for review and comment prior to implementation as part of this HCP. Implementation of BMPs can be accomplished immediately after approval within the flood control channel, but would require right-of-way agreements for access to private lands.

Implementation of the public education/awareness program is feasible. The District would develop information and administer the public education/awareness program. Similar programs developed in other watersheds can serve as models for the Arroyo Grande Creek HCP education program. The public education/awareness program offers opportunities for the District and other interested parties (e.g., Salmon Enhancement Program) to work in partnership and forms a basis for securing additional funding for habitat enhancement projects that benefit fish and wildlife within the County.

Although various elements of the proposed alternative conservation strategy would result in impacts associated with reduced reservoir storage and water supply availability, temporary impacts associated with construction and maintenance of non-flow instream habitat enhancement projects and impacts to water rates charged by the District for water deliveries, the elements of the proposed alternative are considered to be feasible for implementation as part of this HCP.

#### **5.1.2** Environmental Consequences

The proposed alternative was designed to provide environmental benefits and enhanced habitat conditions for steelhead and red-legged frogs within Arroyo Grande Creek and watershed above recent historical baseline conditions (beginning in 1969 with completion and operation of Lopez Dam).

The proposed instream flow schedule will improve habitat quality and availability for migration of adult and juvenile steelhead, steelhead spawning and egg incubation, and juvenile rearing. A comparison of simulated baseline instream flows, and the instream flows estimated under the proposed alternative (Figure 5-2), shows the magnitude of flow augmentation within the creek. Increased instream flows, as shown in Figure 5-2, would improve habitat quality and availability for various lifestages of steelhead inhabiting Arroyo Grande Creek.

Frequency exceedence analyses for historical flows within Arroyo Grande Creek (as measured at the Arroyo Grande Creek stream gage), and corresponding instream flows under the proposed alternative (Figure 5-3) show the frequency and magnitude of flow augmentation resulting under this proposal. Reservoir releases under the proposed alternative would increase in instream flows over historical conditions over the range of flows from approximately 1-15 cfs. The frequency of exceedence of higher flows (greater than 20 cfs) would be similar under the proposed alternative and historical conditions (Figure 5-3). The increase in instream flows providing habitat for steelhead spawning, egg incubation, and juvenile rearing and increased flows for steelhead passage, would improve habitat conditions within Arroyo Grande Creek and be consistent with the objective of promoting recovery of steelhead.

Although not modeled, the change in Lopez Reservoir operations to include a ramping rate schedule for flow reductions below 100 cfs as part of the proposed alternative would reduce the risk of stranding steelhead within the creek.

Habitat mapping within Arroyo Grande Creek identified several passage impediments, including the Arroyo Grande stream gage (Figure 3-3). Removal of the stream gage and other passage improvements will facilitate adult steelhead migration upstream over a wider range of instream flows than under current conditions. Improving migration within the creek corridor is an environmental benefit of the proposed alternative.

Surveys also identified existing habitat conditions (e.g., spawning gravel quality and availability, availability of deeper pool habitat and cover for juvenile rearing), as factors affecting population abundance of steelhead within the creek. Non-flow habitat enhancement features have been identified to improve habitat quality and availability for steelhead and redlegged frogs. Construction of non-flow habitat enhancement projects would cause temporary (localized) environmental consequences from increased turbidity and suspended sediment. Timing of construction to coincide with low-flow summer periods combined with construction practices to reduce disruption of habitat and water quality impacts will minimize environmental consequences.

The BMPs would minimize adverse environmental consequences from stream maintenance and vegetation control by the District for the Lopez Project within Arroyo Grande Creek excluding the downstream flood control channel. Measures to improve habitat quality

Figure 5-2

Figure 5-3

within the creek (e.g., preservation of large woody debris, boulders, rootwads, etc.) can be integrated into creek maintenance to meet the District objectives for water supply conveyance and flood channel capacity, while also improving instream habitats that provide cover for juvenile steelhead and red-legged frogs.

Education of local landowners about enhancing habitat along the creek for steelhead and red-legged frogs will provide environmental benefits on privately held land and help the District secure environmental easements and right-of-way agreements to implement non-flow project elements as part of the HCP. Public education and awareness will broaden support for habitat enhancement along Arroyo Grande Creek and watershed among various stakeholders and interest groups (e.g., CDFG, NOAA Fisheries, USFWS, and Salmon Enhancement Project, etc.), and provide a collaborative foundation for developing applications for grants.

Results of recent surveys, conducted as part of this HCP, provide a basis for evaluating specific impacts to sensitive species and habitat areas around the periphery of Lopez Reservoir as a consequence of increased water level fluctuations and storage resulting from HCP actions. The effects of reservoir water level fluctuations, that occur with and without implementation of HCP actions (Figure 5-1), vary in magnitude based on hydrologic conditions affecting reservoir storage. Potential impacts and/or benefits to sensitive species habitat associated with water level fluctuations would vary depending on the magnitude and duration of reduced reservoir storage, site-specific topography, existing habitat conditions, and other factors. Results of the reservoir survey suggested that fluctuations in storage would likely benefit red-legged frog habitat at some sites, but may have little or no beneficial effect at other locations. Changes in habitat conditions around the reservoir periphery, as a function of various reservoir fluctuation conditions, were not quantitatively modeled. Actual effects on habitat quality and availability for red-legged frog and other species will vary based on future hydrologic conditions within the watershed over the period encompassed by the HCP.

No long-term adverse environmental consequences to sensitive or protected plant or other wildlife species would be expected to result from implementation of instream flow or non-flow project elements. As part of the planning and design of non-flow actions, site-specific surveys would be required to identify potential impacts to sensitive species and habitats within and immediately adjacent to Arroyo Grande Creek, and to develop appropriate avoidance and mitigation actions. Short-term, construction-related impacts may occur (e.g., disturbance and increased turbidity resulting from removal of the Arroyo Creek stream gage, etc.) that would need to be identified and avoidance/mitigation measures implemented on a project specific basis.

None of the known cultural resource sites along Arroyo Grande Creek would be adversely affected by increased flows identified in the proposed alternative (Section 3.10). Many of the known cultural resource and archeological sites along the drainage have been impacted or destroyed altogether by development in the area. Historic (pre-Lopez Dam) streamflows and floods would have damaged cultural resources in or near the floodplain along the creek corridor. Anticipated flows and fluctuations as part of the proposed alternative would have a less than significant impact on cultural resources (See Appendix C).

Site-specific cultural resource surveys may be required for environmental documentation and permitting for non-flow projects implemented as part of this HCP. If cultural resources are encountered, activities will be halted or modified to allow an archeologist to assess the resource.

Prehistoric archeological site indicators include chert and obsidian tools, tool manufacturer waste flakes, grinding implements such as mortars and pestles, and darkened soil containing aboriginal dietary debris such as bone fragments and shellfish remains. Historic site indicators include ceramics, glass, wood, bone, and metal remains.

If human remains are found in locations other than a dedicated cemetery, disturbance of the site or any nearby area suspected to overlie adjacent remains, would be halted until the San Luis Obispo County Coroner is notified and an appropriate course of action is determined. The County Coroner, upon recognizing remains of Native American origin, must contact the Native American Heritage Commission within 24 hours. To avoid adverse impacts of construction or maintenance activities associated with non-flow elements of this HCP, construction personnel would be instructed on the potential for discovery of cultural or human remains, and the need for timely reporting of such finds.

Additional environmental consequences associated with the proposed alternative include impacts to environmental conditions within Lopez Lake. As shown in Figure 5-1, the proposed alternative instream flow schedule will affect water storage within the reservoir and beneficial uses of the reservoir and water supplies. For example, lowered reservoir elevations could impact recreational boating and water skiing within the reservoir. Reduced reservoir surface elevation may affect spawning by warm water fish supporting local recreational angling (e.g., by dewatering nests) or adversely impact habitat for fish species within the reservoir. Extending boat ramps to accommodate lower water surface elevations or increasing availability of structural habitat in the reservoir at lower elevations for warm water fish may be required to mitigate environmental consequences associated with the proposed HCP alternative.

#### **5.1.3** Incidental Take Assessment

Operation of Lopez Dam flow releases to Arroyo Grande Creek, and non-flow habitat enhancement implemented by this HCP may cause incidental take of steelhead and/or red-legged frogs. The District operations and maintenance practices for the Lopez Project and the conservation strategy outlined in this HCP are identified as covered activities for incidental take of either steelhead or red-legged frogs. The Endangered Species Act includes Section 9 prohibitions against unauthorized incidental take of protected species. As part of this HCP, incidental take authorization would be issued by NOAA Fisheries and USFWS for covered activities. The estimated frequency and magnitude of incidental take of steelhead and red-legged frogs, associated with covered activities under this HCP, are summarized in Table 5-1.

#### 5.2 ALTERNATIVE 2: INSTREAM FLOW

Alternative 2 considered enhancing instream habitat within Arroyo Grande Creek exclusively through instream flows (Alternative 2; Section 4.2). The instream flow alternative assumed future agricultural demand would be the same as historical demand (e.g., no increase in

Table 5-1 (5 pages)

**Table 5-1 – page 2** 

**Table 5-1 (page 3)** 

**Table 5-1 (page 4)** 

**Table 5-1 (page 5)** 

releases from Lopez Reservoir to meet downstream agricultural demand above recent historical baseline conditions). It was also assumed that municipal water delivery in the future would remain at a constant amount of 4,530 acre-feet per year. The instream flows to support steelhead habitat within Arroyo Grande Creek under this alternative were:

- Continuous releases from Lopez Dam of 7 cfs year-round independent of water-year type or inflows to Lake Lopez;
- Between January 1 and April 30, releases from Lopez Dam for steelhead passage 20 cfs or greater for seven consecutive days in January, February, March, and April; and
- 500 AF held in storage within Lopez Reservoir, used for steelhead migration between January 1 and April 30 (adaptive management) each year when reservoir storage on December 31 is greater than 35,000 AF.

The alternative instream flow schedule was evaluated to determine operational feasibility based on Lopez Reservoir storage. Operational modeling compared reservoir storage under simulated operational conditions (between 1969 and 2000) for the baseline operational strategy (see Section 3.3) and for the instream flow alternative. Figure 5-4 shows that the instream flow alternative caused the reservoir to reach minimum pool (depleting all water within the reservoir available for release) in two of the years simulated. It was concluded that the instream flow alternative would not be feasible. As discussed in Section 4.1, the criterion used to evaluate operational feasibility of instream flow alternatives for the HCP was to not deplete reservoir storage below 9,000 AF (4,000 AF minimum pool, and 5,000 AF reserve storage), over the 1969-2000 hydrologic period. As discussed in Section 4.1, the minimum reservoir storage criterion (9000 AF) represents both the minimum storage required under the current Davis-Grunsky contract between the State and District, and a minimum reservation to meet municipal and agricultural demand under prolonged drought conditions that may be more severe than those represented in the 1969-2000 hydrologic record used in these analyses. The reduction in reservoir storage to minimum pool under the alternative would result in the District not meeting contractual demand for municipal water supplies and agreements for agricultural supplies, but would also result in curtailment of instream flow releases from the reservoir and associated impacts (e.g., dewatering part or all of Arroyo Grande Creek downstream of the dam) to steelhead, red-legged frogs, and other fish and wildlife. These severe conditions would not meet the goals and objectives of this HCP. Based on these results, it was concluded that the alternative is not feasible. Because the instream flow alternative did not meet the operational criterion for reservoir storage or water supply and biological objectives of the HCP, no further consideration was given to the instream flow alternative.

#### 5.3 ALTERNATIVE 3: NON-FLOW PHYSICAL ACTIONS

The non-flow alternative (Alternative 3: Section 4.3) was developed to provide habitat benefits to steelhead and red-legged frog exclusively through non-flow physical actions. The alternative would enhance habitat within Arroyo Grande Creek and watershed through physical

Figure 5-4

habitat enhancement measures, including channel modifications within the upper reach of Arroyo Grande Creek (creating a separate channel bypassing the gravel pit area and extending downstream to the vicinity of the dam access road). An alternative physical solution to exclude steelhead access to the gravel pits would be to install a passage barrier near the DWR mitigation site.

In addition, a variety of non-flow habitat enhancement measures would be implemented within Arroyo Grande Creek, including spawning gravel augmentation and/or cleaning, physical structures to improve habitat for juvenile rearing steelhead, construction of backwater pools and off-channel ponds to provide habitat for red-legged frogs and riparian planting along environmental easements. Passage improvements at the Arroyo Grande stream gage (e.g., construction of a fish ladder) and at other passage impediments within the creek (e.g., low-flow road crossing, culverts at Cecchetti Road and Biddle Park), would also be included in the non-flow measures. The non-flow alternative would not modify reservoir operations or instream flow releases to Arroyo Grande Creek.

The feasibility of the full array of non-flow habitat enhancement measures would depend on obtaining environmental easements and right-of-way agreements for access to private lands. For example, construction of a bypass channel to convey creek flow around the gravel pits would require an extensive environmental easement and right of way on private lands and disruption of existing wetland habitat. Access would be required on a long-term basis since the bypass channel could be altered, requiring maintenance and repair, by high flood flows and spill at the dam. The willingness of private landowners to enter into long-term environmental easements and right-of-way agreements with the District to provide access for habitat enhancement projects within Arroyo Grande Creek, and costs of obtaining the environmental easements, has not been determined.

Construction of a fish passage barrier near the DWR mitigation site (between Biddle Park and the dam access road) to exclude steelhead from areas of less suitable habitat (e.g., large pools in the gravel pit area, and the area near the DWR mitigation site where flow depletions increase the risk of redd dewatering and/or steelhead stranding), would eliminate approximately 6,500 feet of Arroyo Grande Creek corridor from use by steelhead. The area upstream of the exclusion barrier could, however, be further developed and managed as habitat for red-legged frogs and other wildlife.

Construction maintenance of non-flow habitat enhancement projects would result in localized temporary increases in turbidity and suspended sediment load within the creek. Adverse environmental consequences associated with construction and maintenance would be minimized by construction during low-flow summer periods, use of pre-washed gravels for spawning gravel enhancement projects, and other construction methods (e.g., temporary flow bypasses, bank erosion protection, etc.) applicable for habitat improvement projects.

Financing for the non-flow alternative would be provided through incremental rate increases for the District water supply deliveries. The District would administer the Conservation Account, with recommendations for allocations provided by the Technical Committee. Funding and administration of the non-flow alternative is considered to be feasible.

The non-flow alternative would avoid adverse environmental consequences from changes in reservoir storage elevations that would be comparable, under this alternative, with historical

baseline conditions. By avoiding additional releases from the reservoir for instream flow for steelhead, reservoir storage elevations would be maintained at higher levels (Figure 5-1), minimizing adverse consequences on water supply availability, recreational use of Lopez Lake for boating, water skiing, and recreational angling.

The non-flow alternative is technically feasible but benefits to steelhead are not as great as those associated with the combined instream flow and non-flow actions in the proposed alternative (Section 5.1). By providing increased instream flows under the proposed alternative, combined with non-flow habitat enhancement, the total area of improved steelhead habitat under the proposed alternative would be greater than the habitat provided under the non-flow alternative. Since the benefits to red-legged frogs primarily result from non-flow actions (e.g., development of off-stream ponds), environmental benefits to red-legged frogs would be generally comparable between the proposed alternative and the non-flow alternative.

#### 5.4 ALTERNATIVE 4: STEELHEAD HATCHERY

Alternative 4 includes a steelhead hatchery at Lopez Dam (Alternative 4; Section 4.4). Historically, a trout hatchery was operated at the dam, using water from Lopez Reservoir. Under Alternative 4, a steelhead hatchery would be constructed, including adult holding ponds, egg taking facilities, egg incubation facilities, and raceways for juvenile rearing. Adult steelhead returning to Arroyo Grande Creek would be collected in the hatchery for spawning and subsequent juvenile rearing. Steelhead fry and/or smolts would be released from the hatchery into Arroyo Grande Creek, and allowed to migrate downstream to the ocean. Design, construction, and operation of a steelhead hatchery downstream of Lopez Dam is technically feasible.

Although operation of the steelhead hatchery would produce juvenile steelhead, and presumably support a returning population of adult steelhead, the hatchery operation would not result in environmental benefit or habitat enhancement within Arroyo Grande Creek. The steelhead hatchery would provide no benefit to red-legged frogs or their habitat, or benefits for steelhead and other fish species spawning and rearing within the creek. Steelhead spawning and rearing within Arroyo Grande Creek would continue to be susceptible to incidental take as a result of the District water supply operations and releases from Lopez Reservoir. No additional protections or habitat enhancement would be provided to red-legged frogs.

There are genetic implications of salmonid hatchery operations, particularly within watersheds such as Arroyo Grande Creek where selection of adult brood stock would be extremely limited, and hatchery propagation practices have a greater effect on genetic selection. Furthermore, insufficient numbers of adult steelhead may return to Arroyo Grande Creek in a number of years to support hatchery operations, so broodstock and/or eggs would need to be imported to the hatchery from other watersheds.

A steelhead hatchery would not improve habitat within Arroyo Grande Creek or minimize adverse impacts to wild populations of steelhead or red-legged frogs. In addition, artificial propagation of protected fish and wildlife species is generally inconsistent with policies and directives of state and federal resource agencies.

As a result of these concerns, a steelhead hatchery was not recommended as the preferred alternative for this HCP. The steelhead hatchery would not provide environmental benefits greater than those for the proposed alternative.

#### 5.5 ALTERNATIVE 5: PASSAGE UPSTREAM OF LOPEZ DAM

Providing for up- and downstream passage of steelhead at Lopez Dam was considered as an alternative (Alternative 5; Section 4.5) through either (1) construction of a fish ladder; or (2) operation of a steelhead trap-and-truck operation. Lopez Dam is 166 feet high (dam crest to downstream toe height). This is approximately twice the height of the highest operating fish ladder in California, an 85-foot elevation ladder at San Clemente Dam on the Carmel River that has encountered operating difficulties. Assuming a 10 percent slope to the fish ladder, the facility would be approximately 1,660 feet (0.3 miles) in length. No fish ladder of comparable size has been identified, and there are concerns regarding the performance of such a ladder in successfully providing passage for adult and juvenile steelhead.

In the unlikely event that a ladder at Lopez Dam could provide upstream passage for adult steelhead, concern exists regarding the lack of suitable habitat for juvenile rearing in upstream portions of the watershed, and expected high levels of mortality for juvenile steelhead emigrating downstream through Lopez Lake. Warm water predatory fish species in Lopez Lake, such as large- and small-mouth bass, would prey on emigrating steelhead.

Because of the lack of proven success in operating a fish ladder of a size comparable to that required at Lopez Dam, and anticipated high levels of predation on juvenile steelhead emigrating through the reservoir, a fish ladder at Lopez Dam would not provide environmental benefits to steelhead greater than those identified for the proposed alternative. Furthermore, a fish ladder at Lopez Dam would provide no benefit to red-legged frogs, and may result in adverse impacts due to increased movement of warm water predatory fish species from the reservoir downstream into Arroyo Grande Creek, providing potential habitat for red-legged frogs. As a result, construction and operation of a fish ladder at Lopez Dam is not recommended for inclusion in this HCP.

A trap-and-truck operation for steelhead involves collection of adult steelhead within Arroyo Grande Creek for transport upstream and release into the watershed above Lopez Lake. Trapping and trucking of adult steelhead results in stress, increased susceptibility to disease, and trapping- or handling-related mortality. As with the fish ladder alternative, concerns exist regarding habitat for steelhead spawning and juvenile rearing within the upper portions of the Arroyo Grande Creek watershed, and the subsequent mortality of juvenile steelhead during downstream migration through the reservoir. Adult and juvenile emigrating steelhead would have to be trapped prior to entering Lake Lopez during their downstream migration, and subsequently trucked to a release location downstream in Arroyo Grande Creek, or would have to rely on reservoir spill events for downstream migration. Trapping and trucking of juvenile and adult downstream migrating steelhead would contribute to additional stress, increased susceptibility to disease, and handling and transport mortality. Allowing adult and juvenile steelhead to migrate downstream over the dam spillway during spill events would also result in substantial stress and potentially significant mortality to emigrating steelhead as a result of the height of the dam, and the configuration of the existing spillway. In addition, a trap-and-truck operation would provide no habitat benefits within Arroyo Grande Creek for steelhead, redlegged frogs, or other fish and wildlife species. As a result of these biological concerns the trapand-truck operation has not been recommended as a conservation action in this HCP.

#### 5.6 ALTERNATIVE 6: PARTICIPATE IN REGIONAL 10(A)(1)(B) PERMIT

Participation in a regional habitat conservation planning effort was considered as an alternative (Alternative 6; Section 4.6). Participation by the District in a regional HCP would require a substantially longer time to implement and would not achieve short-term benefits of the proposed alternative. Modifications to instream flow for migration, spawning and egg incubation, and juvenile rearing of steelhead would be delayed for an undetermined period until the regional HCP was implemented. Habitat enhancement activities for steelhead and red-legged frogs would be delayed, resulting in an incremental increase in environmental impacts when compared with the proposed alternative. Implementation of the preferred alternative presented in this HCP would be expected to be compatible and complementary to actions undertaken s part of a broader regional HCP planning effort.

#### 5.7 ALTERNATIVE 7: NO ACTION ALTERNATIVE

The No-Action Alternative (Alternative 7; Section 4.7) would avoid temporary, localized impacts associated with removal of the Arroyo Grande stream gage and construction activity at other locations and modifications to instream habitat to benefit steelhead and red-legged frogs. The No-Action Alternative would continue to threaten incidental take of steelhead and red-legged frogs as a result of District operations and maintenance of Lopez Dam and the Arroyo Grande flood control channel and releases to Arroyo Grande Creek, resulting in exposure of District and staff to significant civil and criminal penalties. Environmental conditions under the No-Action Alternative would detract from species recovery efforts and would not achieve the basic project goal of providing improved environmental conditions. Avoiding the risk of incidental take for non-authorized (covered) activities by the District would result in additional operating constraints limiting the availability and reliability of water supplies within the service area. Impacts to steelhead, red-legged frogs and other fish and wildlife resources under the No-Action Alternative would be greater than under the proposed alternative.

The primary benefits to red-legged frogs of maintaining the existing conditions (No Action Alternative) would be inhibiting the reproductive success of bullfrogs by drying out the lower portions of the creek. Other alternatives that sustain year-round flows would promote bullfrog populations. It is uncertain whether mitigation measures to offset this favorable condition for bullfrogs would be effective.

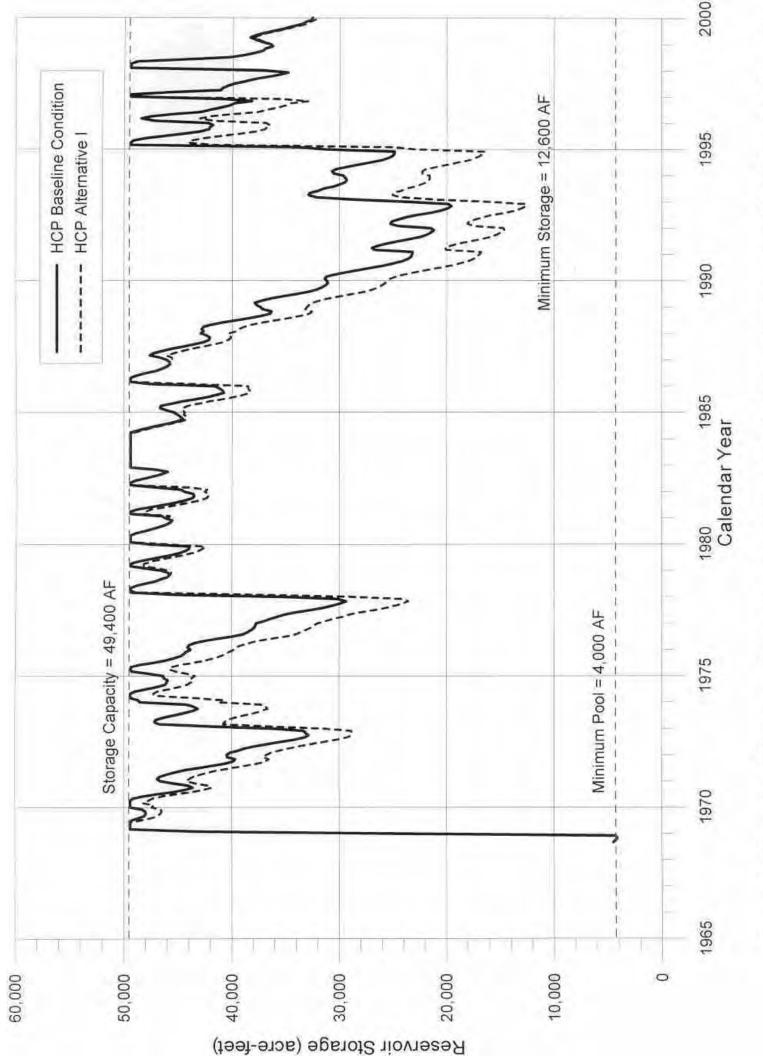


Figure 5-1 Results of Reservoir Operation Model Simulation for Proposed Alternative 1 and Baseline Condition

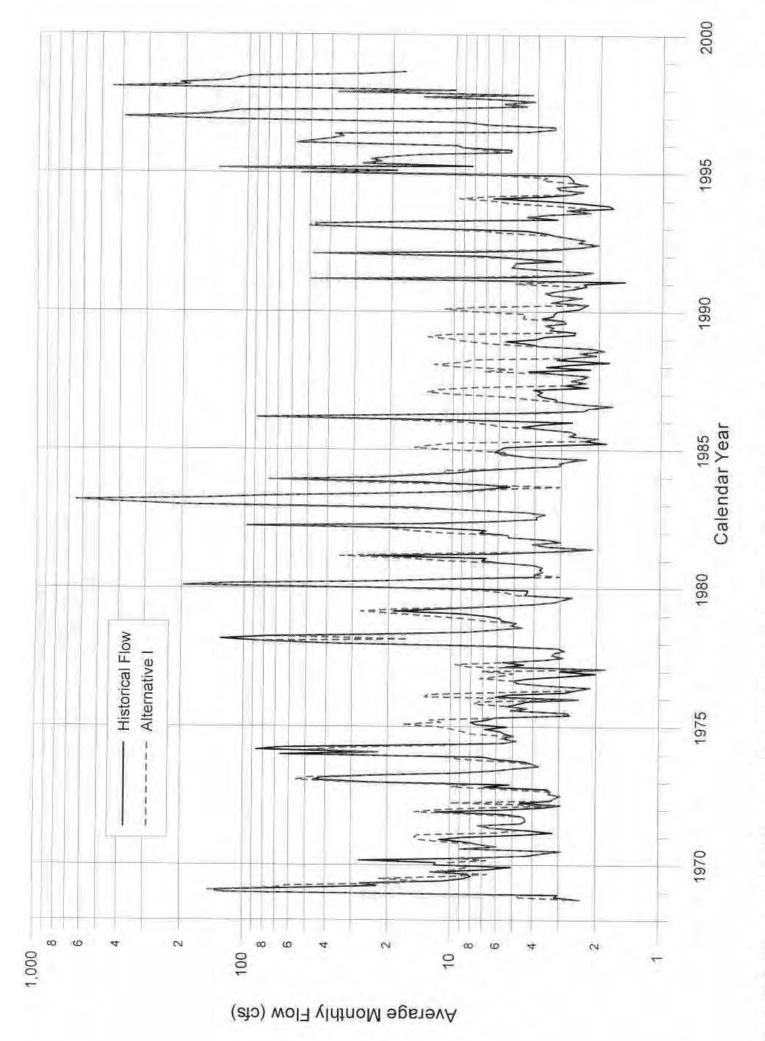


Figure 5-2 Comparison of Average Monthly Flows at Arroyo Grande Gage under the Proposed Alternative 1 and Historical Flows

Figure 5-3 Flow Duration Exceedance Analysis Comparing the Proposed Alternative 1 and Historical Flows in Arroyo Grande Creek

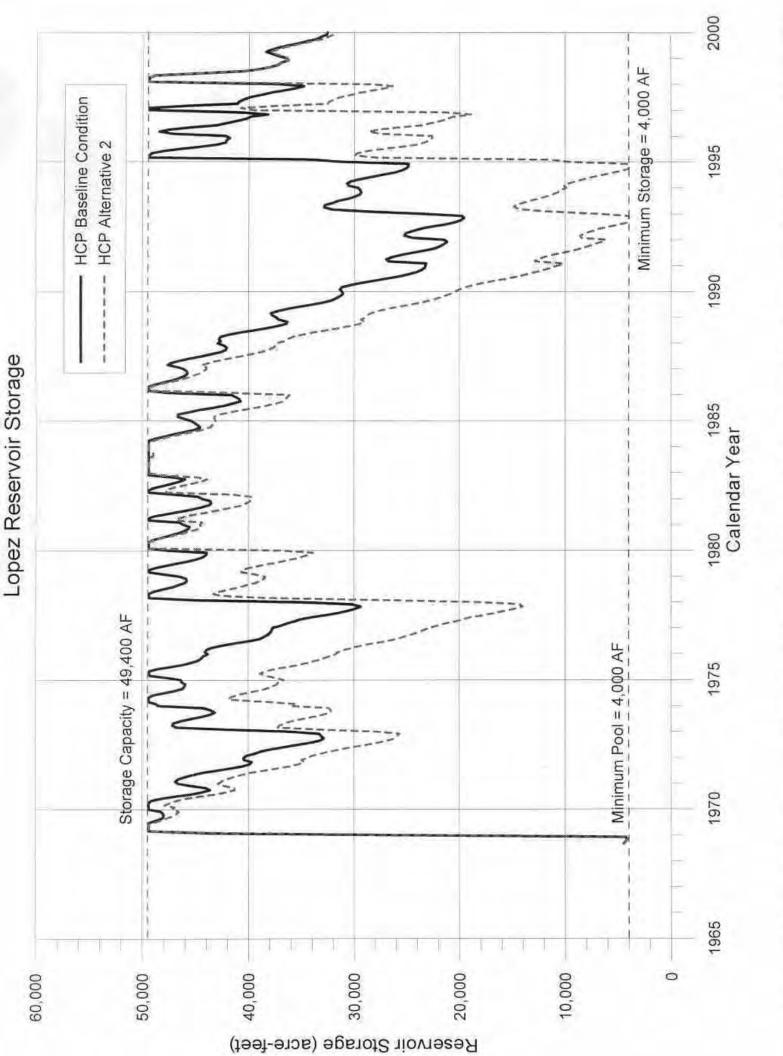


Figure 5-4 Results of Reservoir Operation Model Simulation of the Instream Flow Alternative 2 and Baseline Conditions

## 6.0 HABITAT CONSERVATION PLAN/MEASURES TO AVOID, MINIMIZE AND MITIGATE IMPACTS

#### 6.1 IMPLEMENTATION OF THE FIVE POINT POLICY

The U.S. Fish and Wildlife Service and National Marine Fisheries Service have a five-point policy for HCPs. The five-point policy addresses (1) biological goals for species covered by an HCP, (2) adaptive management, (3) monitoring, (4) permit duration, and (5) public participation. These elements of the five-point policy were used in developing this HCP, as discussed below.

#### **6.2** BIOLOGICAL GOALS AND OBJECTIVES

The biological goals and objectives of this HCP are to minimize and mitigate authorized incidental take from activities included in the HCP on covered species. The HCP includes a conservation program to avoid, minimize, and mitigate adverse effects on covered species. The HCP includes biological goals and objectives based on conservation needs of the covered species and their habitat.

The objectives of the HCP are to (1) reduce mortality and enhance habitat for steelhead and red-legged frogs, identified for protection under the Endangered Species Act, and (2) promote recovery of steelhead and red-legged frogs. The HCP identifies management actions to:

- Minimize and avoid adverse impacts that would jeopardize species;
- Minimize and avoid indirect impacts on species from increased predation, and impacts to wetland/riparian vegetation and instream habitat;
- Provide habitat enhancement to compensate for unavoidable losses; and
- Implement actions to protect covered species and promote their recovery.

#### Specific objectives of the HCP are:

- Use managed releases from Lopez Reservoir to (1) enhance instream habitat for steelhead, (2) reduce or avoid adverse impacts from dewatering steelhead habitat, and (3) reduce or avoid adverse impacts of instream flows on red-legged frog habitat;
- Implement habitat improvement and actions to reduce or avoid impacts and enhance environmental conditions to benefit steelhead and/or red-legged frogs;
- Reduce or avoid adverse impacts of operations and maintenance under the direct authority of the District.

Conservation strategies to enhance red-legged frog habitat while allowing increased flows for steelhead include:

• Creation of deep pools in Arroyo Grande Creek to allow red-legged frog refuge from fast flows:

- Creation of side pools and ponds adjacent to the main channel that are unaffected by diminished late season flows; and
- Protection of existing red-legged frog breeding ponds.

#### 6.3 ADAPTIVE MANAGEMENT AND THE TECHNICAL COMMITTEE

Adaptive management provides flexibility to modify conservation actions as new information becomes available. The HCP uses adaptive management to account for new information from biological monitoring conducted under the HCP and information collected in the region by other investigators. The adaptive management strategy includes priorities and program adjustments to respond to new information on risk of adverse effects on covered species, uncertainty, and alternative methods to avoid, minimize, or mitigate adverse effects on covered species. A Technical Committee will provide scientific guidance in evaluating monitoring, reviewing and revising priorities, identifying actions to protect covered species and improve and enhance habitat conditions in Arroyo Grande Creek and the adjacent watershed, and provide recommendations to the District regarding funding of management actions under the HCP. This will allow the program to respond to new scientific information over the 20-year duration of the HCP; allow flexibility in implementing measures to protect covered species; avoid, minimize, and mitigate adverse impacts; and address uncertainty and changing conditions in Arroyo Grande Creek. The role of adaptive management and the Technical Committee in the Arroyo Grande Creek HCP is described below.

#### **6.3.1** Adaptive Management

The HCP will be adaptively managed to reflect new scientific, engineering and technical information that becomes available over the 20-year period of this HCP. The HCP can also be adaptively managed to reflect changing priorities for State and federal funding and availability of funds to augment financial resources committed by the District under this plan (Section 7). The proposed actions in this HCP were designed to be flexible for modification as new information becomes available. In addition, the program incorporates an annual review of priorities and activities to reflect new information from scientific investigations by CDFG, USFWS, NOAA Fisheries, or others.

#### **6.3.2** Technical Committee

#### **General Responsibility/Composition**

The HCP Technical Committee (TC) will address implementation and performance evaluations of actions developed through this HCP. Participants in the Technical Committee will include representatives of the U.S. Fish and Wildlife Service, National Marine Fisheries Service (Southwest Region), California Department of Fish and Game, and the District.

The Technical Committee will evaluate, on an annual basis, performance in achieving biological goals and objectives of the HCP. The District will prepare an annual technical report (Section 6.4) to provide input to the Technical Committee for performance evaluation and recommended modifications to the HCP program, including identification of priority actions for

funding. The Technical Committee will provide technical review of pertinent information and identification and evaluation of environmental restoration activities. The Technical Committee will review scientific information from monitoring programs, recommend actions to be implemented under the HCP, recommend funding priorities, and assist in securing additional State and federal funds for habitat enhancement. At the discretion of the Technical Committee, reports, data, or recommendations for actions may be provided to technical experts in State and federal agencies, academia, or private industry for independent peer review and comment. Recommendations for specific HCP actions will be based on the best available scientific information at the time, and will be by consensus among Technical Committee participants. In evaluating alternative actions the Technical Committee must consider the biological benefits, capital, operating and maintenance costs, and schedule for implementing specific projects.

# **Dispute Resolution**

The Technical Committee will consider projects implemented under the HCP based on engineering feasibility, operational reliability, cost, biological benefit, and potential adverse impacts to District facilities and their safe and reliable operations. If disagreements among Technical Committee members on projects to be implemented or funding allocations cannot be resolved at the technical level, Technical Committee members may request review of recommendations at a policy-level (Regional Manager/Director) by each participating agency. Each resource agency shall retain authority for recommendations regarding those species the agency is charged with protecting. Implementation of recommendations will be at the discretion of the District, as described below.

#### **Specific Tasks/Review Process**

The Technical Committee will meet yearly to review HCP implementation and new scientific information, and consider actions to be funded by the program. The Technical Committee will also meet, as needed, to address concerns such as take of a covered or non-covered species, changed or unforeseen circumstances or other events warranting immediate attention. The District will implement Technical Committee recommendations provided (1) the modification does not adversely impact operations or water deliveries; (2) the cost of improvements, operation, and maintenance does not exceed the cumulative total of \$1,000,000 over the life of the HCP; and (3) the cost does not exceed the District's annual conservation funding obligation described in Section 7.2 below.

The Technical Committee will also review refinements to the HCP in response to (1) listing of new species in the geographic area of the HCP that are vulnerable to incidental take from activities covered under the HCP, (2) formal recovery plans adopted for covered species, or (3) substantial population declines (related to activities covered under this HCP) by a species not covered by the HCP. The Technical Committee will use the best available scientific and commercial information to evaluate alternatives, refinements, and recommended amendments to the HCP.

The Technical Committee shall, based on the best available scientific and commercial information, recommend measures to accomplish conservation and enhancement objectives of

the HCP. Consideration of actions recommended by the Technical Committee would be based on new scientific information that becomes available during the period of the HCP, results of monitoring and evaluation of the effectiveness of various actions, response to changed and unforeseen circumstances, and consistency with established engineering practices and safe, reliable operation of District facilities.

Selection of actions for implementation will be based on: (1) impacts of modifications to Lopez Project operations and maintenance, (2) biological benefits to covered species, and (3) availability of state, federal, and local funds. Identification, evaluation, and funding of actions to be implemented will be a cooperative effort involving State and federal agencies and the District. Priorities for actions will be evaluated annually based on current funding, advancements in technology and biological knowledge, coordination with other actions, and HCP priorities.

Under adaptive management, mitigation activities under this HCP will be monitored to determine if they are producing the desired results. If monitoring results suggest changes or modifications to the conservation strategy are required, the modifications can be implemented as part of the HCP. In addition, uncertainty currently exists regarding design and implementation of several actions considered as part of this HCP, including design and location of habitat enhancement sites. Results of monitoring and additional engineering and biological analyses regarding elements of the conservation strategy will be evaluated as part of the adaptive management of this HCP. The adaptive management process in the conservation strategy for the HCP is consistent with guidelines in the Endangered Species Habitat Conservation Planning Handbook (USFWS and NMFS 1996).

#### 6.4 MONITORING AND REPORTS

Monitoring is essential to an HCP, providing information on achieving biological goals and objectives, and information for adaptive management to adjust and refine conservation measures. Monitoring will be performed throughout the HCP, to document compliance with operating constraints included in the conservation measures. If deemed appropriate by the Technical Committee, funds in the Conservation Account may be used for specific monitoring projects associated with this HCP. The information will support adaptive management of conservation measures implemented under the HCP and assessment of the relative contribution of the measures in achieving HCP biological goals and objectives.

## 6.4.1 Monitoring and Acquisition of Scientific Information

Monitoring will provide information on performance of management actions and scientific information to identify future management actions. Monitoring will also evaluate performance of the HCP in meeting overall biological goals and objectives.

Fish and wildlife surveys have been conducted in San Luis Obispo County and surrounding areas by California Department of Fish and Game, U.S. Fish and Wildlife Service, National Marine Fisheries Service, and other private and public entities. Data from these studies provide information on regional status of the covered species, for use in developing recovery plans.

Monitoring in Arroyo Grande Creek for this HCP will provide data on environmental conditions in the creek, and the status of covered species and their habitat. HCP monitoring will include (1) baseline monitoring of the creek, and (2) project-specific monitoring of flow and non-flow actions implemented under the HCP. Baseline monitoring includes continued collection of data on releases from Lopez Reservoir, and information on water quality (e.g., temperature) in Lopez Reservoir and Arroyo Grande Creek.

Project-specific performance monitoring will be based on objectives and characteristics of each individual project. This might involve evaluating the performance of instream structures to improve juvenile steelhead cover habitat and provide additional pools, and quality and use of spawning gravel enhancements. Site-specific monitoring will be identified for individual HCP activities, specifying biological objectives and design characteristics of each individual project, data collection methods, experimental design and statistical analysis to evaluate project performance, and permitting requirements for data collection. A brief example of elements of monitoring for red-legged frog and performance of habitat enhancement projects is presented in Section 6.4.2.

Information from regional monitoring programs and monitoring conducted specifically for the HCP will be used by the Technical Committee to evaluate priorities for actions under the adaptive management element of the HCP, and overall performance of the HCP. Monitoring in Arroyo Grande Creek will provide information on incidental take and the performance of the program for avoiding and minimizing adverse effects on steelhead and red-legged frogs. Monitoring results will be used by the Technical Committee to modify the HCP in response to changed or unforeseen circumstances.

# 6.4.2 California Red-Legged Frog Monitoring Program and Adaptive Management

This monitoring program was designed 1) to evaluate the effectiveness of the HCP actions in improving and perpetuating red-legged frog populations within the HCP area; and 2) to identify changes to the HCP program that may be needed. An analysis of the effectiveness of the habitat enhancement measures will be conducted throughout HCP implementation, in consultation with the USFWS and other participants in the Technical Committee.

The red-legged frog monitoring program has been designed to:

- Determine red-legged frog occurrence, relative abundance, and habitat conditions within the HCP area,
- Identify relationships that may exist between habitat conditions and population status, and
- Determine occupancy of nonnative red-legged frog predators and efficacy of predator control measures.

Focused field surveys should include the following actions:

Conduct red-legged frog breeding assessments at all newly created and modified
pools and ponds. These assessments should consist of field surveys in late February
to early March for breeding adults at night and egg masses during the day, and field

- surveys in May for larvae. Timing of the surveys should be adjusted to reflect rainfall patterns;
- Record water levels at new or modified pools and ponds during the field surveys, and periodically during June, July, and August. This would provide a record of water depth in breeding ponds to evaluate the potential for reproductive success;
- Collect occurrence and abundance data on bullfrogs and other nonnative predators at all newly created and modified pools and ponds;
- Conduct surveys at existing ponds to establish baseline conditions prior to modifications:
- Monitor water velocity in pools developed as red-legged frog habitat within Arroyo Grande Creek; and
- Monitor the composition and abundance of riparian and aquatic vegetation at each new and modified site.

The effectiveness of the conservation measures would be evaluated against the performance criteria. Results would be evaluated as part of the adaptive management process.

One of the overall goals of this HCP is to enhance, restore, and create habitat for redlegged frog to ensure that self-sustaining populations are maintained. Performance criteria provide a benchmark for measuring compliance with and effectiveness of approved habitat conservation plans. In general, performance criteria may include elements such as:

- Ponded water depth should be at least 3 feet in at least one part of each pool or pond; ponded water should remain until mid-August;
- No more than 50 percent of the pond perimeter should support woody plant species (e.g., willows);
- At least 10 percent of the pond shoreline should be maintained as open habitat and free of emergent vegetation; and
- Predatory species, including bullfrogs and crayfish, collected at the managed ponds will be permanently removed.

# 6.4.3 Reports

The District will prepare an annual letter report documenting the annual review and recommendations by the Technical Committee on funding priorities and allocations from the HCP account, and the current status of HCP account contributions and expenditures (Section 7.0). The annual report, submitted to each participating State and federal resource agency, will include:

 Biological monitoring results obtained as part of this HCP and relevant results from other organizations describing changes in population abundance or geographic distribution of covered species, or other scientific information relevant to adaptive management of the HCP;

- A summary of key issues, conclusions, and recommendations of the Technical Committee on funding allocations, including discussion of agreement and disagreement on funding priorities among Technical Committee members;
- Status of design, construction, and performance monitoring of projects implemented under the HCP;
- Recommended modifications or refinements to the HCP based on performance monitoring, compliance with operational criteria, incidental take, or changed or unforeseen circumstances;
- Summary of District contributions to the HCP account and expenditures including
  allocations for approved projects, services-in-kind, commitments and expenditures of
  grant funds secured from cost-sharing programs, and annual and cumulative
  contributions and expenditures; and
- A status report on grant applications and proposals for funding augmentation.

A draft annual report will be submitted to the Technical Committee for review and comment by February 15 each year. The Technical Committee will have three weeks to review the draft and provide written comments. The District will distribute the final annual report to State and federal resource agencies, and other interested parties, by March 15 of each year.

#### 6.5 PERMIT DURATION

A variety of factors affect the permit duration, including the duration of proposed activities, and expected effects on covered species and their habitat. Additional considerations include the extent of scientific and commercial data available for developing the HCP; the time needed to implement and achieve benefits of the conservation program; the extent that the HCP incorporates adaptive management; and the uncertainty about the ability of the conservation program to achieve biological goals and objectives. Adaptive management of the HCP allows flexibility to refine the program to respond to new information and circumstances arising during the program.

Based on these factors, a permit duration of 20 years was selected for this HCP. The 20-year permit period will not begin until final approval of the HCP, but it is anticipated that the period would extend from approximately 2005 to 2025.

#### 6.6 PUBLIC PARTICIPATION

Public participation in review and comment on the draft HCP, and associated environmental documentation prepared in compliance with NEPA and CEQA, is necessary. Public review provides valuable input for revision of the HCP prior to formal approval. In developing the HCP, technical assistance was provided by federal resource agencies (USFWS and NOAA Fisheries) and by the California Department of Fish and Game (a non-federal resource agency). The draft HCP has been made available for public review and comment. Local landowners and other interested parties in the geographic area of the HCP have been contacted with an announcement of availability of the draft HCP for review. In compliance with NEPA and CEQA, draft environmental documentation was also made available for public review and comment. All public and agency comments on the HCP must be submitted in writing.

# 7.0 FUNDING

Implementation of the HCP provides direct funding for habitat improvement for steelhead and red-legged frogs. The District also commits to working with State and federal agencies to secure additional funding. The District will provide technical information on engineering and operations, and capital and maintenance cost data, for proposals and applications for additional funding.

Financial commitments by the District under this HCP include funding of a Monitoring Account, HCP Conservation Account, and Changed Circumstances Account, as described below.

#### 7.1 MONITORING ACCOUNT

Monitoring the performance of project elements implemented under this HCP, and overall performance of the HCP in enhancing habitat for steelhead and red-legged frogs, is an integral part of the program. As part of this HCP, the District will commit \$50,000 per year, or equivalent in-kind services, over the 20-year duration of the HCP, for monitoring and performance evaluation in Arroyo Grande Creek. The financial commitment to the Monitoring Account will support (1) water quality/temperature and hydrologic monitoring in Arroyo Grande Creek, (2) monitoring of species abundance, geographic distribution, habitat use, habitat condition, and sources of mortality to steelhead and red-legged frogs, (3) monitoring of incidental take for covered species, (4) monitoring and performance evaluations for habitat enhancement actions implemented under this HCP, and (5) compilation of monitoring results from other watersheds in the region useful for evaluating the status and trends of covered species. The HCP monitoring will be reviewed by the Technical Committee on an annual basis, and summarized in an annual monitoring report to the Technical Committee for use in evaluating priorities and refinements to the program.

# 7.2 CONSERVATION ACCOUNT

Conservation Account funds will be placed in an interest-bearing account specifically designated for implementation of the HCP. Cumulative total financial commitment by the District to the Conservation Account would not exceed \$1,000,000. Funds allocated to the Conservation Account by the District will be \$50,000 per year for 20 years, less the District's services in-kind.

In-kind services, such as compilation and analysis of Lopez Project operational data or engineering support in feasibility analysis of alternatives, would be charged against the Conservation Account at the District's cost. In-kind services shall not include services provided by the District in its representative capacity to the Technical Committee. In-kind services would be performed only after prior authorization by the Technical Committee in accordance with a specific request for services and a not-to-exceed budget for allocation of funds from the Conservation Account.

The \$50,000 per year Conservation Account funding allocation included as part of the HCP, representing a cumulative total of \$1,000,000 over 20 years, was considered adequate to

provide habitat improvement and protection of steelhead and red-legged frogs in Arroyo Grande Creek.

Funding contributed by the District to the Conservation Account would be allocated as part of this HCP in the following priorities:

- Habitat improvements or actions to reduce and avoid impacts and enhance environmental conditions to benefit steelhead and red-legged frogs inside the HCP boundaries; and
- Off-site habitat improvements in cooperation with other water users, interest groups, State and federal agencies that would benefit the covered species.

The Technical Committee will identify and evaluate protective measures and habitat enhancement as part of this HCP. The HCP does not preclude allocation of Conservation Account funds for monitoring and scientific investigation. The scope of activities allowed by this HCP is broadly defined to provide flexibility for the Technical Committee in evaluating future alternatives. In addition to the general priorities for evaluating actions under the HCP, the Technical Committee should consider biological benefits of a proposed action relative to its cost. Priority should be given to activities producing the greatest net positive environmental benefit for available funding from the local cost-share allocated by the District, in combination with funding augmentation through State and/or federal sources.

Technical Committee members will help develop grant applications and proposals and provide letters of support to assist the District in securing additional funding for activities conducted under the HCP. Any grant funds received would be used to augment the District's financial commitment to the HCP and would not reduce or modify the responsibility of the District to the actions outlined in this HCP. Funds from the HCP Conservation Account may be used as the local cost-share and matching funds for grant funds.

The Conservation Account principal of \$1,000,000 and all interest accrued by the account will be available for allocation to conservation measures under this HCP. If funds are not fully appropriated for conservation measures at completion of the 20-year HCP, the funds will be allocated towards future conservation projects by consent of the parties, or the HCP will be amended to extend the termination date. A primary benefit of the HCP is a secure and reliable funding source for habitat enhancement in Arroyo Grande Creek. Availability of money from the Conservation Account should accelerate projects to protect and conserve covered species and other fish and wildlife resources.

#### 7.3 CHANGED CIRCUMSTANCES ACCOUNT

Habitat conditions and/or the status and distribution of red-legged frogs or steelhead are vulnerable to changed circumstances, as described in Section 8. Circumstances assumed during development of the HCP may change over the 20-year duration of the HCP, affecting performance of individual elements of the HCP, the status of covered species, or the importance of various habitat enhancements and protective actions. For example, an extreme high flow event may damage pool structures important to steelhead or red-legged frog or create a passage barrier. Creation of a passage barrier would be a changed circumstance requiring immediate action to return the stream channel to full operation. To accommodate such changed

circumstances, the HCP establishes a Changed Circumstance Account. The funding obligation for changed circumstances by the District would be limited to a maximum of \$100,000 per event. The \$100,000 ceiling on the District's commitment to fund modifications or repairs to structures or facilities in response to changed circumstances adversely affecting biological protection provided under this HCP is based on the likely maximum cost for emergency repairs and maintenance to fish passage facilities and habitat enhancement projects implemented under the HCP.

If money is allocated from the account to address changed circumstances adversely affecting biological performance of the HCP, the District will replenish the revolving Changed Circumstance Account to the \$100,000 limit. The \$100,000 Changed Circumstance Account will be maintained throughout the duration of the HCP. At the completion of the HCP period, the principal and all accrued interest from the Changed Circumstance Account will revert to the District.

Costs for repairs to Lopez Dam or any element of this HCP resulting from catastrophic damage exceeding the \$100,000 limit are considered unforeseen circumstances, as discussed in Section 8.

#### 7.4 SOURCE OF FUNDS

Funds committed by the District would be generated through increased charges for water deliveries to customers. The increased charges will provide a reliable and secure source of funding for the Monitoring Account, the Conservation Account, and the Changed Circumstances Account to meet District obligations for financial support of the HCP.

#### 7.5 OPERATION AND MAINTENANCE

Costs associated with operation and maintenance of Lopez Reservoir, the replacement of Arroyo Grande Stream gage with alternative flow monitoring technology, or other District facilities in Arroyo Grande Creek, will be the responsibility of the District. The cost for operation and maintenance of District facilities is not included as part of this HCP. The cost for operation and maintenance of habitat improvements implemented under the HCP is part of the allocation of funds from the HCP Conservation Account.

#### 7.6 INSURANCE COVERAGE

In addition to the HCP accounts, the District will maintain insurance for repair and replacement of major facilities, such as those associated with Lopez Reservoir and the outlet structure, in the event of major damage or catastrophe. Major damage to the dam, reservoir, or other District facilities from catastrophic events (e.g., major earthquakes, floods, fires, etc.) impairing the ability to achieve biological goals of the HCP and exceeding the \$100,000 limit of the Changed Circumstance Account are considered unforeseen circumstances.

### 7.7 ADMINISTRATION OF ACCOUNTS BY SAN LUIS OBISPO DISTRICT

The District will administer the Monitoring, Conservation and Changed Circumstances accounts in a manner consistent with the administration of other Lopez Project accounts.

Allocations from the Conservation Account will be made by the District based on recommendations of the Technical Committee. The District will deposit the \$50,000 per year annual contribution to the Conservation Account each year over the 20-year duration of the HCP. The District will also administer the Changed Circumstances Account. If disbursements are made from the Changed Circumstances Account under this HCP, the District will deposit sufficient funds in the Changed Circumstances Account in the year of withdrawal to maintain a minimum account balance of \$100,000. The Technical Committee will be provided with an accounting of deposits (including services-in-kind) and withdrawals from all three HCP accounts once per year. Funds in the HCP Conservation Account will not be available for District activities not directly related to obligations and requirements of the HCP. Conservation Account funds are for design, implementation, and maintenance of habitat enhancement projects identified by the Technical Committee. The Technical Committee may also allocate Conservation Account funds to supplement the Monitoring Account in amounts not exceeding \$20,000 in any year. Funds from Conservation or Changed Circumstances accounts will not be used for Lopez Project operations, maintenance or repair, unless specifically authorized and allocated by the Technical Committee.

# 8.0 PLAN IMPLEMENTATION, UNFORESEEN CIRCUMSTANCES

Implementation of the HCP will be in accordance with terms and conditions in the Implementation Agreement in Appendix B. The HCP will include incidental take permit authorization for the covered species (steelhead and red-legged frogs). The HCP may be amended if additional species are listed under State or federal Endangered Species Acts that occur in Arroyo Grande Creek and would be affected by Lopez Reservoir operations. This HCP was developed with technical assistance from the U.S. Fish and Wildlife Service and National Marine Fisheries Service regarding compliance with the Federal Endangered Species Act, and the California Department of Fish and Game regarding compliance with the California Endangered Species Act. Incidental take authorizations issued under this HCP and associated Implementation Agreement will be under the authority of State and federal resource agencies responsible for each covered species. Commitments by the District and assurances by State and federal resource agencies are included in the Implementation Agreement. Assurances incorporated in the HCP are consistent with the "No Surprises Rule," and will be in effect for the 20-year period covered by this HCP.

#### 8.1 PLAN IMPLEMENTATION - INCIDENTAL TAKE PERMIT AUTHORIZATION

Implementation of the HCP includes authorization of incidental take associated with Lopez Project operations and maintenance. Estimates of incidental take are summarized in Table 5-1. The actual magnitude of take may vary within and among years in response to changes in population abundance over the duration of the HCP. For example, species recovery will lead to greater densities and greater estimates of the absolute number of an individual species. The proportion of the available population taken will vary in response to changes in operations among years and other biological parameters. As a result, there is no way to establish specific numerical incidental take estimates without expensive biological monitoring of regional population abundance and dynamics of each species each year, extensive field monitoring of annual indices of population abundance or reproductive success, and detailed monitoring in Arroyo Grande Creek of the numbers of each species actually taken.

The HCP includes guidelines for best management practices to avoid, minimize, and mitigate adverse impacts to covered species and their habitat. Thus, as part of the HCP it is proposed that incidental take of species protected under State and federal Endangered Species Acts be authorized under the following conditions:

- Instream flow releases from Lopez Reservoir will comply with the flow schedule and operational criteria in Section 4.1 for the proposed (preferred) action;
- The Arroyo Grande Stream gage will be removed and the channel grade restored to provide up- and downstream passage for steelhead;
- Activities authorized under this HCP do not result in levels of incidental take above those in Table 5-1;
- Operations and maintenance in Arroyo Grande Creek are consistent with best management practices, as outlined in this HCP, to avoid, minimize, and mitigate adverse impacts to steelhead and red-legged frogs and their habitat;

 Monitoring, Conservation, and Changed Circumstances accounts are fully funded by the District as identified in this HCP, and allocations from the accounts are consistent with providing protection and habitat enhancement for covered species based on recommendations of the Technical Committee.

If Lopez Reservoir operations, streamflows, habitat enhancement and protection actions, and maintenance activities in Arroyo Grande Creek conform with conditions outlined above, incidental take of covered species (steelhead and red-legged frogs) will be authorized in compliance with the terms and conditions of this HCP and the associated incidental take permit.

# 8.2 Unforeseen & Changed Circumstances – Assurances (No Surprises)

# **8.2.1** Introduction and Summary

**Effective Period.** This HCP is intended to be in effect for a period of 20 years. The parties recognize that changes can and will occur during that period and wish to describe the means for addressing those changes.

**Adaptive Management.** The discussion of changed circumstances in this section reflects present scientific knowledge. The parties anticipate that, as they gain greater insight into the needs of species inhabiting the area covered by this HCP, they will modify the ways in which they implement this HCP. The process of incorporating new information into management actions through the duration of the HCP is called adaptive management and is a cornerstone of the HCP.

**Non-Triggering Events.** The HCP identifies events and/or changes in populations (non-triggering events) that do not constitute changed circumstances. As described below, these events are anticipated by the HCP and do not require action by the parties.

**Changed Circumstances.** This HCP identifies two types of changed circumstances: (1) local events, which are reasonably foreseeable events in the Lopez Project service area affecting the ability to comply with HCP assumptions about District activities; and (2) regional events, which are reasonably foreseeable events affecting the viability of a covered species in the wild and generally reflecting population-wide conditions.

**Local Events.** In the case of local events, the District will take certain steps immediately to respond to the changed circumstance. After taking those steps, the District will report its actions to the Technical Committee.

**Regional Events.** In the case of regional events, the District will promptly convene the Technical Committee to determine the most appropriate response to the changed circumstance. Implementation of the response will occur as quickly as possible, given the availability of funding. Any response to changed circumstances involving modification of Lopez Project operations will only be implemented with the consent of the District.

**Unforeseen Events.** The HCP treats all other significant changes in physical or biological conditions as unforeseen circumstances, as defined by the ESA and implementing regulations. Unforeseen circumstances will generally be treated in the same way as changed

circumstances for regional events, except that responsibility for additional mitigation actions will lie with federal or state governments.

## **8.2.2** Non-Triggering Events

**Distinction from Changed Circumstances.** The parties recognize that many different circumstances may occur during the term of the HCP. The parties designed the HCP to manage much of that variability within the range of normal operations. It is only when variability exceeds certain levels (defined as changed circumstances) that the parties will be required to take actions out of the ordinary.

## **Normal Variability**

Variability in District Operations. There are a number of sources of variability associated with Lopez Project operations, including, but not limited to, varying water demands based on water year type, prolonged drought, cropping patterns, changes in urban and agricultural development and use, etc.

Variability in Covered Species Populations. The populations of covered species normally vary from year to year within certain ranges. It is not always possible to define the limits of normal variability for a specified population. Analysis of population data over time, however, will permit the Technical Committee to identify sharp declines or increases in a population in a short time or sustained population trends over a long period. In either case, biological data can be used to indicate that a population may be experiencing circumstances outside the normal range of variability.

**Envelope of Normal Conditions.** The HCP is based on a number of assumptions regarding District operations and status of populations of covered species. As long as District operations and populations of covered species remain within the range of normal variability (e.g., District operations remain within the envelope of previous operations described in the HCP and populations of covered species do not show noticeable trends), normal implementation of the HCP can proceed.

**Normal Implementation**. Normal implementation of the HCP involves normal operation and maintenance of the Lopez Project and implementation of the HCP adaptive management program using the \$1,000,000 fund for habitat improvements in the HCP Conservation Account.

## **8.2.3** Changed Circumstances

#### **Triggering Events**

**Local Events.** Events may occur that interfere with the District's ability to satisfy assumptions upon which the HCP is based. Examples include natural disasters like fire, earthquakes, or flooding, or inadequate implementation of operation and maintenance procedures or best management practices.

**Earthquake.** Any earthquake causing \$100,000 or less in damages to projects implemented under the HCP will be treated as a changed circumstance.

**Flooding.** Any flooding causing \$100,000 or less in damages to projects implemented under the HCP will be treated as a changed circumstance

# Failure to Comply with Operational Procedures or Best Management Practices

A major portion of the implementation of this HCP is the requirement that the District comply with instream flows and reservoir releases and best management maintenance practices in Arroyo Grande Creek. Since the District will train personnel on appropriate management techniques to implement this HCP and protect covered species, it is not anticipated that District personnel will inadvertently undertake actions leading to take of listed species.

# **Regional Events**

A major category of changed circumstances involves population changes resulting from changes in geographic distribution of the species (e.g., increase or decrease in distributional range), changes in abundance (e.g., dramatic increases in population abundance and delisting, or substantial reductions in population abundance, which may or may not be reflected in a new listing or a change in listing status from threatened to endangered), or changes in factors affecting survival (e.g., epidemic disease, parasitic infestation, toxicity, substantial reduction in habitat quality and availability). Many of these changes in population status are outside the direct control of the District. A change in the status of a population affects the fundamental assumptions used to develop and evaluate appropriate levels of incidental take protection in this HCP and so is considered a changed circumstance.

**Determination of Changed Circumstances.** If one or more parties believe certain phenomena constitute a changed circumstance, those parties will provide the Technical Committee with results of monitoring and analyses that clearly demonstrate significant change in abundance, geographical distribution, or other population-level characteristic of a covered species. The Technical Committee shall meet promptly to consider the analyses (and any contrary data in the scientific literature) and determine, based on the best available scientific and commercial data and a scientific consensus, whether or not a changed circumstance exists. The Technical Committee shall not act without data and analyses clearly demonstrating a changed circumstance.

**Classes of Regional Events.** Potential regional events include natural events, disease-parasite epidemics, introduced species, and unexpected increases or decreases in species abundance.

# **Natural Events (e.g., fire, flooding, drought)**

Damage from fire adversely impacting conservation measures implemented under this HCP would be a changed circumstance within the \$100,000 limit established for the Changed Circumstances Account (see Section 7). Flood damage within the \$100,000 limit would be a changed circumstance. Drought conditions are a changed circumstance within the limits

established by the Changed Circumstance Account. Water diversions shall occur at the levels permitted under the District's water right permits, licenses, and contracts, unless otherwise agreed by the District.

#### Disease/Parasites

Fish and wildlife populations are susceptible to epidemic disease and parasite infestation that may result in increased mortality, reduced health and condition, or reduced reproductive success. Epidemic disease, for example, may substantially impact a regional population reducing its ability to compensate for incremental mortality associated with Lopez Project operations and reduce resilience to cumulative adverse impacts affecting the species directly or indirectly through changes in prey availability or habitat conditions. Changes in population dynamics of a covered species as a consequence of disease or parasite infestation are a changed circumstance.

# **Introduced Species/Increased Competition**

Effects of species introduced in the future are a regional changed circumstance.

# **Sharp and Unexpected Declines or Increases in Populations**

The geographic distribution and abundance of covered species may change over the course of the HCP, as compared to conditions used for evaluating incidental take under the HCP. If covered species increase in abundance substantially over the period of the HCP, their population would be more able to withstand incremental mortality associated with Lopez Project operations. In addition, if a population increases in abundance, more incidental take may occur, although the population consequences of the resulting take may be reduced. In contrast, a substantial decline in abundance of a covered species on a regional basis will contribute to greater adverse impacts from incidental take. At reduced population levels a species may be less able to withstand incremental mortality, and population consequences of incidental take may be greater. Changes in distribution of a covered species can also increase or decrease their vulnerability as compared to the conditions used to estimate incidental take. Regional changes in population abundance or distribution of the covered species included in this HCP are a changed circumstance.

#### Responses

#### Local Events

**Disruption in Streamflow.** Disruption of releases from Lopez Reservoir may result from planned and unplanned activities, and represent a changed circumstance.

Planned activities resulting in flow disruption include scheduled repairs, inspections, or maintenance of valves and other components of the Lopez Reservoir outlet structure. Under these planned conditions, the District will notify the Technical Committee at least 60 days in advance of the outage, and provide information describing the schedule for the planned outage,

duration of the outage, anticipated magnitude of streamflow reduction, and mitigation actions such as (1) installation of temporary facilities to provide water from Lopez Reservoir to Arroyo Grande Creek, and (2) fish rescue operations to reduce impacts to steelhead from stranding and dewatering. The Technical Committee will have 14 days to review and comment on the proposed plan and provide recommendations to the District for modifications to the proposed activity or mitigation measures.

Disruption of releases by unplanned activities may result from blockage of valves or outlet works by debris. Throughout the HCP period, the District will conduct inspections and maintenance to reduce the risk of unplanned outages. If unplanned outages disrupt releases to Arroyo Grande Creek, the District will immediately implement emergency response measures including removal of debris, maintenance or repair of facilities, or other actions necessary to resume reservoir releases. The District will also implement a fish rescue operation in Arroyo Grande Creek to relocate steelhead vulnerable to stranding and dewatering by the unplanned outage. As part of the HCP, the District will provide a draft protocol for fish rescue operations to the Technical Committee for review and comment within six months of final approval of the HCP. The District will provide equipment and train staff in procedures to respond to disruptions in releases.

Damage to Fish Passage Facilities. Changed circumstances, associated with debris loading or high flows, may damage or block fish passage facilities. As part of the HCP, the District would perform inspections and remove accumulated debris from fish passage facilities such as the culverts at Cecchetti Road. Scheduled maintenance or repairs to fish passage facilities would be planned for non-migratory summer months (e.g., June - September). In the event of unscheduled disruption or impairment of fish passage operations, such as blockage by large woody debris, the District will remove the blockage and make necessary emergency repairs. Maintenance or repair of passage facilities would not occur if they resulted in jeopardy to the safety of District personnel or equipment. In the event of unplanned emergency repairs and response to changed circumstances, the District would notify the Technical Committee within five days after identification and resolution of the problem

**Fire.** Fire damage along Arroyo Grande Creek that removes riparian vegetation and increases the risk of channel erosion is a changed circumstance. Under such conditions, the District will contribute to emergency stabilization of the channel area, deploying hay bales or taking other actions to reduce erosion and sediment deposition in the creek. The District will also contribute to revegetation of the fire-damaged area by hydroseeding or planting native grasses, shrubs, and trees. The ability of the District to respond to changed circumstances affecting Arroyo Grande Creek depends on the willingness of private landowners to provide access to the creek corridor. If a changed circumstance results from fire, the Technical Committee will be consulted about actions to be implemented as part of changed circumstances.

**Flood.** Floods may cause local changed circumstances, affecting debris load, damaging outlet structures, valves, and fish passage facilities, and altering habitat in the creek. If floods damage habitat enhancement constructed in Arroyo Grande Creek under this HCP (e.g., spawning gravels, new pools, additional cover habitat) flood damage to these structural elements of the HCP would be considered part of routine operations and maintenance. Therefore, repairs of flood damage would be accomplished with funds from the Conservation Account.

**Earthquake/Landslide.** Earthquake and/or landslides within the Arroyo Grande Creek watershed may cause local changed circumstances, affecting instream flows within the creek. If an earthquake damaged the Lopez Dam outlet works or a landslide obstructed flows within the creek, it would impact the ability to successfully implement actions under this HCP. If a changed (\$100,000 or less) or unforeseen circumstance results from either an earthquake or landslide, the Technical Committee will be consulted about appropriate actions in response to these events.

**Reporting.** The District will report to the Technical Committee within 10 business days of a local triggering event. The report will include a brief description of the event, actions implemented by the District, and recommendations for additional actions requiring consideration by the Technical Committee.

**Regional Events.** In response to a regional event the District will convene the Technical Committee within 5 business days of being notified of (or recognizing) a triggering event. Using the best available scientific and commercial data, the Technical Committee will determine, on a consensus basis, the most appropriate response to the triggering event and develop an implementation strategy. If there is no consensus on the approach, the parties shall use the dispute resolution process established in the HCP. An appropriate response is one benefiting covered species in the HCP area. The parties will attempt to implement the following agreed-upon response at the earliest possible date:

- The parties will jointly seek funding from federal and State sources;
- The \$100,000 Changed Circumstances Account will be made available to the Technical Committee for use in responding to the trigger events;
- To facilitate a prompt response, and upon appropriation of matching federal and State funds under then-existing programs, the District will advance the Conservation Account up to \$100,000 toward the costs of implementation if funds are available, over and above the \$50,000 contribution for that year. In this way, the District's Conservation Account funding for one year could total a maximum of \$150,000;
- These advances shall count towards the District's obligation to provide \$1,000,000 over the life of the HCP. This contribution shall be in addition to any insurance proceeds;
- The increase in funding can be used by the Technical Committee to accelerate
  implementation of restoration actions including, but not limited to, an accelerated
  schedule for implementing habitat improvement, purchase or lease of lands for
  increasing availability of specific types of habitat, an increase in the rate of
  installation of vegetation plantings, or other modifications to improve availability and
  quality of specific types of habitat; and
- The District shall have the option of reducing annual contributions to the Conservation Account by up to \$50,000 per year for up to two years after advancing funds for a response to changed circumstances.

Any response to changed circumstances involving modification of Lopez Project operations will only be implemented if (1) there is Technical Committee consensus that such

modification is necessary to respond to the changed circumstance and (2) the District consents to the proposed response.

#### **8.2.4** Unforeseen Circumstances

#### Definition

All significant changes in physical or biological conditions that are not changed circumstances are unforeseen circumstances, as defined by the ESA and implementing regulations. Unforeseen circumstances include, but are not limited to fire, earthquake, flooding, civil disorder or other act of God causing damage in excess of \$100,000 to projects and facilities integral to the HCP Conservation Strategy.

# Response

**Notification of Technical Committee.** The District will convene the Technical Committee within five business days of being notified of (or recognizing) an unforeseen circumstance. In the event that one or more resource agency participants in the Technical Committee are unable to meet within the five-day period (e.g., as a result of catastrophe, emergency actions, or other causes), the District and responding agencies will have unilateral authority to identify and implement actions under this HCP.

**Filing for Insurance Coverage.** If possible, the District will file for insurance to cover damage from the unforeseen circumstance within 20 days of being notified of (or recognizing) an unforeseen circumstance.

**Determination of Response.** Using the best available scientific and commercial data, the Technical Committee will determine, by consensus, the appropriate response to the unforeseen circumstance and will develop an implementation strategy. If there is no consensus on the approach, the parties shall use the dispute resolution process established in the HCP. An appropriate response is one benefiting covered species within the HCP geographic boundaries.

**Implementation.** The parties will attempt to implement the following agreed-upon response at the earliest possible date:

- The parties will jointly seek funding from appropriate federal and State sources;
- To facilitate a prompt response, and upon appropriation of matching federal and State funds under then-existing programs, the District will advance up to \$100,000 toward the costs of implementation if funds are available, over and above the \$50,000 Conservation Account contribution for that year. In this way, the District's funding amount for one year could total \$150,000;
- These advances shall count towards the District's obligation to provide \$1,000,000 over the life of the HCP. This contribution shall be in addition to any insurance proceeds;
- The increase in funding can be used by the Technical Committee to accelerate implementation of restoration actions including, but not limited to, an accelerated schedule for implementing habitat improvements, purchase or lease of lands for

- increasing availability of specific types of habitat, an increase in the rate of installation of vegetation plantings or other modifications to improve availability and quality of specific types of habitat; and
- The District shall have the option to reduce annual contributions to the Conservation Account by up to \$50,000 per year for up to two years after advancing funds for a response to unforeseen circumstances.

**No Surprises.** The Technical Committee will have broad discretion in recommending funding allocation under this HCP to address unforeseen circumstances affecting covered species, including allocating funds to projects outside the designated HCP geographic area, as long as the fund allocation is consistent with the best available scientific information, provides biological benefits to covered species, and does not modify or increase District responsibility or obligations under this HCP. Specifically, any response to an unforeseen circumstance involving modification of Lopez Project operations will only be implemented if:

- There is Technical Committee consensus that such modification is necessary to respond to the unforeseen circumstance;
- The District consents to the proposed response, and
- The Technical Committee determines that additional land, water or financial compensation or restrictions on the use of land, water, or other natural resources are needed to respond to the unforeseen circumstance, and it will be the responsibility of the State or federal governments to provide such land, water, financial compensation, or other natural resources. The response to an unforeseen circumstance shall not include any limitations on water use without the express consent of the District.

# 9.0 REPORT PREPARATION AND AGENCY CONSULTATION

Communication and consultation with interested parties and stakeholders associated with the project included:

- Local landowners;
- Agricultural interests using groundwater for irrigation;
- Municipal water users;
- California Sportfishing Protection Alliance (CalSPA);
- California Native Plant Society;
- Cal Trout;
- Urban Creeks Council;
- Audubon Society;
- Natural Heritage Institute;
- Recreational businesses (e.g., sport fishing, water-skiing, boating within the reservoir); and
- Those affected by flood control operations influenced by actions considered or evaluated as part of the HCP.

# 10.0 REFERENCES

- Alley, D.W. 1996. Management Concerns Regarding Streamflow Releases from Lopez Reservoir on Arroyo Grande Creek, San Luis Obispo County, California, as They Relate to California Red-legged Frog and Southwestern Arroyo Toad. Prepared for San Luis Obispo County Engineering Department.
- Alley, D.W. 1997. Assessment of Juvenile Steelhead Habitat and Fish Densities in Arroyo Grande Creek, San Luis Obispo County, California, 1996. Prepared for Kronick, Moskovitz, Tiedemann and Girard. April 1997.
- Alley, D.W., B.M. Mori, and A. Assuegued. 1997. Biotic Assessment and Identification of Areas Subject to U.S. Army Corps of Engineers Jurisdiction fro Bank Stabilization of the Lopez Dam Outlet Channel and Installation of Stream Gages in the Outlet Channel and at Cecchetti Road Crossing of Arroyo Grande Creek, San Luis Obispo County, California. Prepared for San Luis Obispo County Engineering Department.
- Applied EarthWorks, Inc. 1998. Appendix B. Results of a Limited Phase-1 Cultural Resources Study Proposed Lopez Dam Remediation Project San Luis Obispo County, California. Prepared for Science Applications International, Inc. On file with San Luis Obispo County.
- Blackburn, Thomas C. 1975. December's Child: A Book of Chumash Oral Narratives. University of California Press, Berkeley.
- Bury, R.B. and J. A. Whelan. 1984. Ecology and management of the bullfrog. U.S. Fish and Wildlife Service Resource Publication 155. 23 pp.
- California Department of Fish and Game (CDFG). 2000. Stream Survey, Arroyo Grande Creek, October 12-22, 1999.
- California Natural Diversity Database (CNDDB). 1999. CDFG's California Natural Diversity Data Base records for Arroyo Grande Creek HCP project vicinity (10 miles radius).
- California Sportfishing Protection Alliance (CalSPA). February 1994. Complaint regarding Arroyo Grande Creek; Lopez Dam; San Luis Obispo County Flood Control and Water Conservation District; Permit 12814 (Application 18375); Complaint by William L'Hommedieu; Comments by California Sportfishing Protection Alliance.
- Desautels, R. 1967. Lopez Dam Report. On file, Central Coast Information Center, California Historical Resources File System, University of California, Santa Barbara.

- EDAW, Inc. San Francisco and Boyle Engineering Corp. August 1998. Master Water Plan.
  Prepared for San Luis Obispo County Flood Control and Water Conservation District Water
  Resources Advisory Committee.
- Erlandson, Jon M. 1993. Cultural Setting. In Archaeological Investigations at CA-SBA-1731: A Transitional Middle-to-Late Period Site on the Santa Barbara Channel, pp. 19-27. Dames and Moore, Santa Barbara, California. Prepared for Exxon.
- Gibson, Robert O. 1983. Inventory of Archaeological Values, Lopez Lake Recreation Area, San Luis Obispo County, CA. Prepared for Operations Coordinator, Lopez Lake Park.
- Gibson, Robert O. 1991. The Chumash Indians of North America. Chelsea House, New York.
- Gibson, Robert O. 1997. Results of Archival records Search and Phase One Surface Survey fro the San Luis Obispo Arroyo Grande Creek Bank Stabilization and Improvements, San Luis Obispo County, California. Prepared for San Luis Obispo Engineering Department.
- Grant, C. 1966. The Rock Paintings of the Chumash. University of California Press.
- Greenwood, Roberta S. 1978. Obisipeño and Prizemen Chumash. In California, edited by R.F. Heizer, pp. 520-523. Handbook of North American Indians, Vol. 8, W.C. Sturtevant general editor, Smithsonian Institution, Washington, D.C.
- Hanson Environmental, Inc., Walnut Creek, California: unpublished data.
- Hayes and Jennings. 1988. "Habitat correlates of distribution of California Red-Legged Frog (*Rana aurora draytonii*) and the foothill yellow-legged frog (*Rana boylii*): implications for management, "pages 144-158 in Proceedings of the Symposium on the Management of Amphibians, Reptiles and Small Mammals in North America, USDA Forest Service General Technical Report RM-166.
- Hayes and Krempels. 1986. "Vocal sac variation among frogs of the genus *Rana* from western North America" Copiea 1986(4):927-936.
- Hayes and Tennant. 1985. "Diet and feeding behavior of the California Red-Legged Frog *Rana aurora draytonii* (Ranidae)" The Southwestern Naturalist 30(4):601-605
- Hayes and Miyamoto, 1984 "Biochemical, behavioral and body size differences between *Rana aurora aurora* and *R. a. draytonii*" Copiea 1984(4):1018-1022.
- Hickman, J.C. 1993. The Jepson Manual: Higher Plants of California. University of California Press, Berkeley, California. 1400 p.
- Holland, R.F. 1986. Preliminary Descriptions of the Terrestrial Natural Communities of California. Non-Game Heritage Division, The Resource Agency, Department of Fish and Game. Sacramento, CA.

- Hoover, R. L. 1977. Ethnohistoric Salinan Acculturation. Ethnohistory 24:261-268.
- Hudson, Travis, and Thomas C. Blackburn. 1982. The Material Culture of the Chumash Interaction Sphere, Vol. 1: Food Procurement and Transportation. Ballena Press Anthropological Papers No. 25. Ballena Press, Los Altos, California.
- Hudson, Travis, Janice Timbrook, and Melissa Rempe. 1978. Tomol: Chumash Watercraft as Described in the Ethnographic Notes of John P. Harrington. Ballena Press Anthropological Papers No.9, Los Altos.
- Hudson, D.T., and E. Underhay. 1978. Crystals in the Sky: An Intellectual Odyssey Involving Chumash Astronomy, Cosmology, and Rock Art. Ballena Press Anthropological Papers 10. Socorro.
- Jennings et al. 1992. "A Petition to the USFWS to place the California Red-Legged Frog (Rana aurora draytonii) and the western pond turtle (Clemmys marmorata) on the list of endangered and threatened wildlife and plants"
- Jennings and Hayes. 1990. "Status of the California Red-Legged Frog *Rana aurora draytonii* in the Pescadero Marsh Preserve" Report prepared for the California Department of Parks and Recreation
- Jennings. 1988. "Natural history and decline of native ranids in California" in Proceedings of the conference on California herpetology, Southwestern Herpetologists Society Special Publication (4):1-143, pg. 61
- Jennings and Hayes. 1985. "Pre-1900 over harvest of California Red-Legged Frog (*Rana aurora draytonii*): The inducement for bullfrog (*Rana catesbeiana*) introduction," Herpetologica 41 (1):94-103
- Jennings, M.R., M.P. Hayes, and D.C. Holland. 1992. A petition to the U.S. Fish and Wildlife Service to place the California red-legged frog (*Rana aurora draytonii*) and the western pond turtle (*Clemmys marmoratea*) on the list of endangered and threatened wildlife and plants. 21 pp.
- Jennings, M.R. and M.P. Hayes. 1994. Decline of native ranids in the desert southwest. *In* P.R. Brown and J.W. Wright, eds. Proceedings of the Conference on the Herpetology of the North American Deserts. Southwestern Association of Herpetologists Special Publ. 5. Los Angeles, CA. In press.
- Johnson, John. 1988. Chumash social Organization: An Ethnohistoric Perspective. Ph.D. dissertation, Department of Anthropology, University of California.

- King, Chester. 1982. The Evolution of Chumash Society: A Comparative Study of Artifacts Used in Social System Maintenance in the Santa Barbara Channel Before A.D. 1804. Ph.D dissertation, University of California, Davis.
- King, Chester. 1984. Ethnohistoric Background. In Archaeological Investigations on the San Antonio Terrace, Vandenberg Air Force Base, California, in Connection with MX Facilities. Appendix I. Chambers Consultants and Planners, Stanton, California.
- King, Chester. 1990. Evolution of Chumash Society. Garland, New York.
- Kroeber, A.L. 1953. Handbook of the Indians of California. California Book Company, Berkeley.
- Kupferberg, S. 1996. "Hydrologic and Geomorphic Factors Affecting Conservation of a River-Breeding Frog." Ecological Applications 6(No. 4): pp. 1332-1344.
- Landberg, Leif. 1965. The Chumash Indians of Southern California. Southwest Museum Papers No. 19. Los Angeles.
- Moratto, Michael J. 1982. California Archaeology. Academic Press, New York.
- National Trails and National Inventory of Rivers. Presidential directive, August 2, 1979
- Pilling, A. 1955. Relationships of Prehistoric Cultures of Coastal Monterey County, California. Kroeber Anthropological Society Papers 12:70-87.
- Rathbun et al. 1991. "Status of declining aquatic reptiles, amphibians, and fishes in the lower Santa Rosa Creek, Cambria, CA"
- Rathbun, G.B., M.R. Jennings, T.G. Murphey, and N.R. Siepel. 1993. Status and ecology of sensitive aquatic vertebrates in lower San Simeon and Pico Creeks, San Luis Obispo County, California. Final Report prepared for California Department of Parks and Recreation, San Simeon Region, by U.S. Fish and Wildlife Service, San Simeon, Calif. 103 pp.
- Rogers, David Banks. 1929. Prehistoric Man of the Santa Barbara Coast. Santa Barbara Museum of Natural History, Santa Barbara.
- Science Applications International Corporation (SAIC). 1998. Lopez Dam Remediation Project Environmental Constraints Analysis. Consultants Report prepared for San Luis Obispo County Environmental Coordinators Office. Santa Barbara, CA.
- Science Applications International Corporation (SAIC). 2000. Biological Assessment for Lopez Dam Remediation Project Effects on Steelhead. Consultants Report prepared for County of San Luis Obispo.

- Science Applications International Corporation (SAIC). 2000. Lopez Dam Seismic Remediation EIR. Prepared for County of San Luis Obispo, Department of Planning & Building, Environmental Division. SCH #99051106:ED95-007, C940006E.
- Scott, N. Biological Resources Division, USGS, San Simeon, CA. pers comm.
- Skinner and Pavlik. 1994. California Native Plant Society's Inventory of Rare and Endangered Vascular Plants of California. 1999. Electronic Version. CNPS Special Publication No. 5., Sacramento, CA.
- Smith, Hobart M. and Edmund D. Brodie 1982 REPTILES OF NORTH AMERICA: A Guide to Field Identification. Golden Press, New York. 240 pp. Cited in Alley 1997.
- Stebbins. 1985. "A field guide to western reptiles and amphibians" Houghton Mifflin, Boston, MA.
- Stetson Engineers Inc., San Rafael, California: unpublished data.
- Storer. 1925. "A synopsis of the amphibia of California" University of California Publications in Zoology 27:1-342
- Sweet, S.S. 1993. Second report on the biology and status of the arroyo toad (*Bufo microscaphus californicus*) in the Los Padres National Forest of Southern California. University of California, Santa Barbara. 73 pp.
- U.S. Fish and Wildlife Service (USFWS). 2000. Draft Recovery Plan for the California red-legged frog (*Rana aurora draytonii*). U.S. Fish and Wildlife Service, Portland, Oregon. 258 pp.
- U.S. Fish and Wildlife Service. May 1996. Endangered and Threatened Wildlife and Plants; Proposed Endangered Status for the California Red-Legged Frog; Final Rule. Federal Register 61(101):25813-25833.
- U.S. Fish and Wildlife Service. February 18, 1997. "Guidance on site assessment and field surveys for California Red-Legged Frog." Appendix. California Red Legged-Frog ecology and distribution, p. 2.
- U.S. Fish and Wildlife Service and National Marine Fisheries Service. November 1996. Habitat Conservation Planning and Incidental Take Permit Processing Handbook.
- Wallace, William. 1953. A Suggested Chronology for Southern California Coastal Archaeology. Southwest Journal of Anthropology 11:214-230.
- Wallace, W. and E. Taylor. 1958. Archaeological Investigations in the Arroyo Grande Creek Watershed, San Luis Obispo County. Prepared for the U.S.D.I. National Park Service, Contract No. 1410343237.

Warren, Claude N. 1966. Cultural Tradition and Ecological Adaptation on the Southern California Coast. In Archaic Prehistory in the Western United States, edited by C. Irwin-Williams, pp. 1-14. Eastern New Mexico University Contributions in Anthropology 1(3).

Wright and Wright. 1949. "Handbook of frogs and toads of the United States and Canada" Comstock Publishing Company, Inc. Ithaca NY.

# **Appendix A**

**Arroyo Grande Creek Water Quality and Air and Water Temperature Monitoring** 

Table A-1. Summary of diel water quality monitoring results for Arroyo Grande Creek.

July 28-29, 1999.										
	Samp	Sample Time	Water Tem	Water Temperature (C)	Dissolved O	Dissolved Oxygen (mg/l)	Hd	1	Electrical Conductivity (µs/cm)	uctivity (µs/cm)
Location	Morning	Evening	Morning	Evening	Morning	Evening	Morning Evening	Evening	Morning	Evening
Outlet Weir	445	1835	8 91	27.0	0.0	101	20	70	777	677
Oditer well	242	7007	10.0	0.71	1.1	10.1	2.0	0.4	000	/00
Beaver Pond	425	1815	17.0	20.4	9.9	16.5	8.4	8.9	673	640
Biddle Park	457	1850	15.6	19.8	7.1	8.1	7.9	8.0	723	722
Cecchetti Road	512	1905	14.9	18.3	7.8	9.2	8.2	7.2	851	847
City Hall	535	1925	14.9	18.3	10.0	9.6	8.3	8.4	1041	1043
Highway 1 Bridge	920	1940	15.1	18.5	6.3	6.5	8.2	8.3	1090	1063
22nd Street	602	1950	15.1	19.8	3.5	5.4	7.9	8.2	1057	1043
Ocean Lagoon	620	2005	16.1	20.4	2.4	8.2	7.8	8.3	1211	1184
September 24-25, 1999.	F. 1									
	Samp	Sample Time	Water Tem	Water Temperature (C)	Dissolved O	Dissolved Oxygen (mg/l)	Hd		Electrical Conductivity (µs/cm)	uctivity (µs/cm)
Location	Morning	Evening	Morning	Evening	Morning	Evening	Morning Evening	Evening	Morning	Evening
Outlet Weir	525	1815	19.2	19.2	8.5	9.2	8.5	4.	629	632
Beaver Pond	540	1850	18.8	20.8	7.0	11.2	8.1	8.7	631	622
Biddle Park	920	1900	16.5	18.8	7.7	7.5	7.8	7.9	711	712
Cecchetti Road	615	1910	16	17.9	6.8	9.8	8.2	8.2	829	826
City Hall	1	,	1	1	1	,	`	,	1	1
Highway 1 Bridge	640	1930	15.8	16.7	8.9	9.9	8.2	8.3	1008	086
22nd Street	645	1940	15.7	17.0	4.8	5.8	7.9	8.0	1001	1000
Ocean Lagoon	200	1950	15.9	17.6	3.3	5.6	7.8	8.1	1109	1106

October 19-20, 1999										
	Sampl	Sample Time	Water Temperature (	perature (C)	Dissolved O	Dissolved Oxygen (mg/l)	Hd		Electrical Cond	uctivity (µs/cm)
Location	Morning Evening	Evening	Morning	Evening	Morning	Evening	Morning	ning Evening	Morning	Evening
Outlet Weir	530	1840	17.5	17.9	12.7	9.7	4.8	4.4	638	637
Beaver Pond	545	1825	16.0	18.4	11.6	12.5	8.5	8.6	639	634
Biddle Park	557	1815	15.3	17.1	8.7	9.5	7.8	7.8	733	733
Cecchetti Road	615	1805	13.6	16.3	11.0	10.8	8.2	8.2	845	842
City Hall <sup>(1)</sup>	1	1	1	1	1	1	1	1	1	/
Highway 1 Bridge	630	1750	11.5	14.8	8.5	7.3	8.2	8.3	1117	1032
22nd Street	635	1740	12.0	15.8	6.5	7.3	7.9	8.1	1033	1078
Ocean Lagoon	029	1715	12.3	18.4	4.9	8.3	7.9	8.3	1193	1164

Table A-1. Summary of diel water quality monitoring results for Arroyo Grande Creek - Continued.

January 19-20, 2000.										
Location	Sampl	Sample Time	Water Tem	Water Temperature (C)	Dissolved Oxygen (mg/l)	cygen (mg/l)	Morning	pH Pvening	Electrical Condi	activity (µs/cm)
	0	S. C. C.	Summer	9	9	Simple	Smirani	Summara	Sumour	Evening
Outlet Weir	637	1725	11.1	11.3	10.5	12.4	8.3	8.1	099	199
Beaver Pond	059	1740	11.3	12.4	8.4	10.1	8.1	8.3	999	199
Biddle Park	200	1755	13.6	14.4	10.4	8.2	7.8	7.9	669	669
Cecchetti Road	210	1805	14.6	15.5	8.4	8.5	8.1	8.1	802	802
Gauging Station(2)	730	1820	14.4	14.8	8.8	9.2	8.2	8.3	940	943
Highway 1 Bridge		1840	14.3	14.9	8.4	9.8	8.2	8.3	1007	096
22nd Street		1850	14.3	14.9	8.1	8.7	8.1	8.3	1013	953
Ocean Lagoon	808	1900	13.8	14.8	6.3	7.9	9.8	8.1	1518	1480

April 19, 2000.								The second second	
Location	Sampl Morning	Sample Time ning Evening	Water Temp Morning	Water Temperature (C) Morning Evening	Dissolved O	Dissolved Oxygen (mg/l) Morning Evening	pH Morning Evening	Electrical Conductivity ()  Morning Eveni	fuctivity (μs/cm) Evening
			3				3		
Outlet Weir	240		15.1		8.8		8.3	632	
Beaver Pond	009		13.8		5.6		8.4	637	
Biddle Park	612		13.8		7.3		7.7	677	
Cecchetti Road	625		13.1		9.2		8.0	944	
Gauging Station	647		12.6		6.6		8.0	1120	
Highway 1 Bridge			12.2		7.8		8.3	1069	
22nd Street	710		12.3		10.2		8.3	1064	
Ocean Lagoon	725		13.7		5.9		7.5	792	

July 22-23, 2000.		+								
	Sample 7	e Time	Water Tem	perature (C)	Dissolved O	(I/gm) nagyxC	d	Н	Electrical Cond	uctivity (µs/cm)
Location	Morning	Evening	MIGHING	Evening	Morning	Evening	Morning	Evening	Morning	Evening
Outlet Weir	535	2005	20.7	20.6	7.8	8.2	no data	9.8	580	286
Beaver Pond	549	2000	18.7	21.4	5.8	7.2	8.2	9.8	589	578
Biddle Park	009	1950	16.3	18.0	6.1	4.2	9.7	9.7	733	784
Cecchetti Road	615	1939	14.9	18.3	8.7	5.8	8.1	8.2	905	905
Gauging Station	629	1925	191	18.4	80.00	5.6	8.2	8.3	1151	1167
Highway 1 Bridge	642	1911	14.9	18.7	9.2	5.3	8.3	8.4	1213	1197
22nd Street	159	1904	14.5	21.9	6.5	5.4	8.1	8.5	1212	1109
Ocean Lagoon	708	1845	16.4	24.0	2.2	7.6	7.8	8.7	1341	1167

<sup>O)</sup>Construction activity precluded access.

<sup>O)</sup>Arroyo Grande location relocated from City Hall to the gauging station.

<sup>O)</sup>Meter failure.

Table A-2. Analytic results of Arroyo Grande Creek water quality survey, July 29, 1999.

Constituent	Units	Detection Limit	AGC 1	AGC 2	AGC 3	AGC
Specific conductance	mS/cm	0.0000	730	870	1100	1200
Metals						
Arsenic	mg/L	0.0050	0.0053	ND	0.0077	ND
Cadmium	mg/L	0.0020	ND	0.0033	ND	ND
Chromium	mg/L	0.0020	ND	ND	ND	ND
		0.0050	ND	ND	ND	ND
Copper	mg/L	CN 401-201	ND	ND	ND	ND
Lead	mg/L	0.0050		-	7.7	
Nickel	mg/L	0.0050	ND	ND	ND ND	ND
Silver	mg/L	0.0050	ND	ND	- 125	ND
Zinc	mg/L	0.0100	ND	ND	ND	ND
Mercury	mg/L	0.0002	ND	ND	ND	ND
Total dissolved solids						
TDS	mg/L	10	480	650	770	860
Organochlorine Pesticides						
Aldrin	mg/L	0.0800	ND	ND	ND	ND
Dieldrin	mg/L	0.0600	ND	ND	ND	ND
Endrin aldehyde	mg/L	0.2000	ND	ND	ND	ND
Endrin	mg/L	0.4000	ND	ND	ND	ND
Heptachlor	mg/L	0.0600	ND	ND	ND	ND
Heptachlor epoxide	mg/L	0.1000	ND	ND	ND	ND
4,4' - DDT	mg/L	0.2000	ND	ND	ND	ND
4,4' - DDE	mg/L	0.0800	ND	ND	ND	ND
4,4' - DDD	mg/L	0.1000	ND	ND	ND	ND
Endosulfan I	mg/L	0.1000	ND	ND	ND	ND
Endosulfan II	mg/L	0.1000	ND	ND	ND	ND
alpha-BHC	mg/L	0.0600	ND	ND	ND	ND
beta-BHC	mg/L	0.0600	ND	ND	ND	ND
gamma-BHC (Lindane)	mg/L	0.0600	ND	ND	ND	ND
delta-BHC	mg/L	0.0600	ND	ND	ND	ND
Endosulfan sulfate	mg/L	0.2000	ND	ND	ND	ND
		0.2000	ND	ND	ND	ND
4,4'-Methoxychlor	mg/L	1,0000	ND	ND	ND	ND
Toxaphene Chlordane	mg/L mg/L	1,0000	ND	ND	ND	ND
at a recept						
Surrogate(s) 2,4,5,6-Tetrachloro-m-xyl	%	62 - 123	78.5	83	79.5	79.6
Decachlorobiphenyl	%	56 - 136	75.7	71.5	76.8	78.1
Decacinorooiphenyi	70	30 - 130	13.1	11.3	70.0	70.1
Total Oil & Grease	mg/L	1.0000	ND	ND	ND	ND
Para Maria da Nigoro	W-10	0 5000	KITS	NID	ATP	ATTY
Fotal Kjeldahl Nitrogen	mg/L	0.5000	ND	ND	ND	ND
Fotal Organic Nitrogen	mg/L	0.5000	ND	ND	ND	ND
Ammonia	mg/L	0.5000	ND	ND	ND	ND
Hardness	mg/L	1.0000	327	411	496	547
Phosphorus as P	mg/L	0.0100	0.38	0.23	0.26	0.33
pH		0.0000	8.56	8.64	8.48	8.54
Chlorinated Herbicides			V			
Dicamba	mg/L	1.0000	ND	ND	ND	ND
Dichlorprop	mg/L	5.0000	ND	ND	ND	ND
2,4-D	mg/L	10	ND	ND	ND	ND
MCPA	mg/L	100	ND	ND	ND	ND
2,4,5-TP (Silvex)	mg/L	1.0000	ND	ND	ND	ND
2,4,5-T	mg/L	1.0000	ND	ND	ND	ND
Dinoseb	mg/L	1.0000	ND	ND	ND	ND
2,4-DB	mg/L	10	ND	ND	ND	ND

Table A-3. Analytic results of Arroyo Grande Creek water quality survey, October 20, 1999.

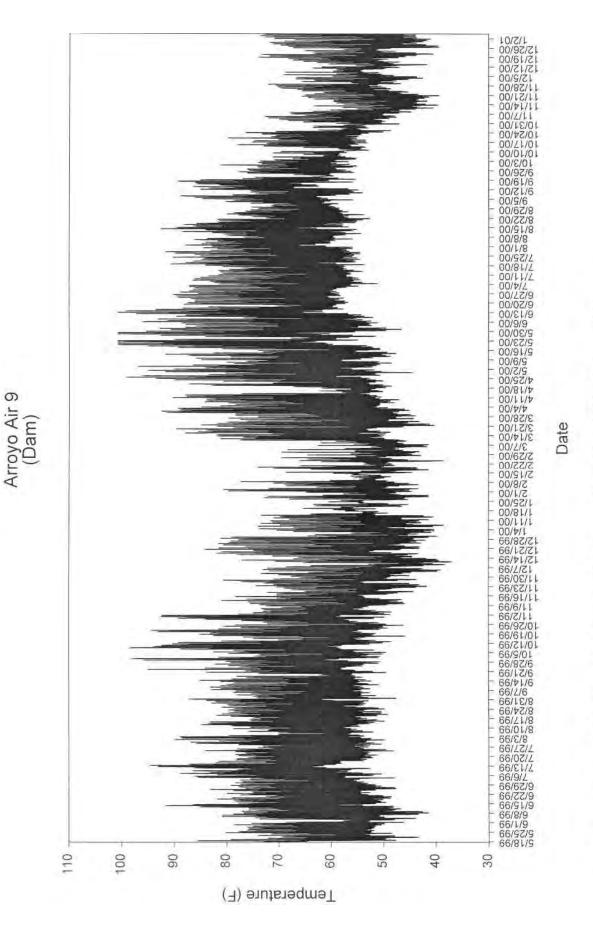
Constituent	Units	Detection Limit	AGC 3.1	AGC 4
Specific conductance	mS/cm	0.0000	1000	1200
Metals				
Arsenic	mg/L	0.0050	ND	ND
Cadmium	mg/L	0.0020	ND	ND
Chromium	mg/L	0.0050	ND	ND
Copper	mg/L	0.0050	ND	ND
Lead	mg/L	0.0050	ND	ND
Nickel	mg/L	0.0050	ND	ND
Silver	mg/L	0.0050	ND	ND
Zinc				77.
Mercury	mg/L mg/L	0.0100	0.019 ND	ND
		37770	5.5	
Total dissolved solids TDS	mg/L	10	840	1300
	mg/L	10	040	1300
Organochlorine Pesticides	200 mg 197	0.0005	577	400
Aldrin	mg/L	0.0800	ND	ND
Dieldrin	mg/L	0.0600	ND	ND
Endrin aldehyde	mg/L	0.2000	ND	ND
Endrin	mg/L	0.4000	ND	ND
Heptachlor	mg/L	0.0600	ND	ND
Heptachlor epoxide	mg/L	0.1000	ND	ND
4,4' - DDT	mg/L	0.2000	ND	ND
4,4' - DDE	mg/L	0.0800	ND	ND
4,4' - DDD	mg/L	0.1000	ND	ND
Endosulfan I	mg/L	0.1000	ND	ND
Endosulfan II	mg/L	0.1000	ND	ND
alpha-BHC	mg/L	0.0600	ND	ND
beta-BHC	mg/L	0.0600	ND	ND
gamma-BHC (Lindane)	mg/L	0.0600	ND	ND
delta-BHC	mg/L mg/L	0.0600	ND	
Endosulfan sulfate		41212		ND
	mg/L	0.2000	ND	ND
4,4'-Methoxychlor	mg/L	0.2000	ND	ND
Toxaphene Chlordane	mg/L mg/L	1.0000	ND ND	ND ND
Chlordane	mg/L	1.0000	No	MU
Surrogate(s)				
2,4,5,6-Tetrachloro-m-xylene	%	62 - 123	95	101.3
Decachlorobiphenyl	%	56 - 136	98	98.9
otal Oil & Grease (Petroleum)	mg/L	1.0000	ND	ND
mmonia	/ī	0.5000	ND	NTO
lardness	mg/L	1.0000	500	ND
	mg/L			577
otal Phosphorous	mg/L	0.0100	0.25	0.25
otal Kjeldahl Nitrogen	mg/L	0.5000	2.2	4.1
'otal Organic Nitrogen H	mg/L mg/L	0.5000	2.Z 8.39	8.11
		7,7740		
Chlorinated Herbicides		£ 0000	NTS	NTS
Dalapon	mg/L	5.0000	ND	ND
Dicamba	mg/L	0.5000	ND	ND
MCPP	mg/L	250	ND	ND
MCPA	mg/L	250	ND	ND
Dichlorprop	mg/L	1.0000	ND	ND
2,4-D	mg/L	1.0000	ND	ND
2,4,5-TP	mg/L	0.5000	ND	ND
2,4,5-T	mg/L	0.5000	ND	ND
2,4-DB	mg/L	1.0000	ND	ND
Dinoseb	mg/L	0.5000	ND	ND
Surrogate: 2,3-D	% Rec	45-116	63.5	71.7

Table A-4. Analytic results of Arroyo Grande Creek water quality survey, April 19, 2000.

Constituent	Units	Detection Limit	AGC 3.1	AGC 4	
Specific conductance	mS/cm	0.0000	1100	790	
Metals					
Arsenic	mg/L	0.0050	0.0064	0.0059	
Cadmium	mg/L	0.0020	ND	ND	
Chromium	mg/L	0.0050	ND	ND	
Copper	mg/L	0.0050	0.0069	0.0062	
Lead	mg/L	0.0050	ND	ND	
Nickel	mg/L	0.0050	0.011	0.0097	
Silver	mg/L	0.0050	ND	ND	
Zinc	mg/L	0.0100	0.011	0.015	
Mercury	mg/L	0.0002	ND	ND	
Total dissolved solids					
TDS	mg/L	10	800	530	
Organochlorine Pesticides					
Aldrin	mg/L	0.0800	ND	ND	
Dieldrin	mg/L	0.0600	ND	ND	
Endrin aldehyde	mg/L	0.2000	ND	ND	
Endrin	mg/L	0.4000	ND	ND	
Heptachlor	mg/L	0.0600	ND	ND	
Heptachlor epoxide	mg/L	0.1000	ND	ND	
4,4' - DDT	mg/L	0.2000	ND	ND	
4,4' - DDE	mg/L	0.0800	ND	ND	
4,4' - DDD	mg/L	0.1000	ND	ND	
Endosulfan I	mg/L	0.1000	ND	ND	
Endosulfan II	mg/L	0.1000	ND	ND	
alpha-BHC	mg/L	0.0600	ND	ND	
beta-BHC	mg/L	0.0600	ND	ND	
gamma-BHC (Lindane)	mg/L	0.0600	ND	ND	
delta-BHC	mg/L	0.0600	ND	ND	
Endosulfan sulfate	mg/L	0.2000	ND	ND	
4,4'-Methoxychlor	mg/L	0.2000	ND	ND	
Toxaphene Chlordane	mg/L mg/L	1.0000	ND ND	ND ND	
0 4/3					
Surrogate(s) 2,4,5,6-Tetrachloro-m-xyl	9/0	62 - 123	90.7	93	
Decachlorobiphenyl	%	56 - 136	91.4	100.8	
Total Oil & Grease (Petroleu	mg/L	1.0000	1.4	ND	
Ammonia	mall.	0.5000	ND	ND	
	mg/L		3.5	-	
Hardness	mg/L	1.0000	519	254	
Total Phosphorous Total Kjeldahl Nitrogen	mg/L	0.0100	0.36 ND	1.3	
Total Organic Nitrogen	mg/L mg/L	0.5000	ND	ND	
pH	mg/L	0.0000	8.2	7.0	
Oblavianta d Unibididas					
Chlorinated Herbicides  Dalapon	mg/L	5.0000			
Dicamba	mg/L	0.5000	ND	ND	
MCPP	mg/L	250	TO	ND	
MCPA	mg/L	250	ND	ND	
Dichlorprop	mg/L	1.0000	ND	ND	
2,4-D	mg/L	1.0000	ND	ND	
2,4,5-TP	mg/L	0.5000	ND	ND	
2,4,5-T	mg/L	0.5000	ND	ND	
2,4-DB	mg/L	1.0000	ND	ND	
	mg/L	0.5000	ND	ND	
Dinoseb	11119/11	0.5000		1417	

Table A-5. Arroyo Grande Creek water quality survey, August 9, 2000.

Constituent	Units	Detection Limit	AGC 3.1	AGC 4
Specific conductance	mS/cm	0.0000	880	1100
Metals				
Arsenic	mg/L	0.0050	ND	0.0077
Cadmium	mg/L	0.0020	ND	ND
Chromium	mg/L	0.0050	ND	ND
Copper	mg/L	0.0050	ND	0.0062
Lead	mg/L	0.0050	ND	ND
Nickel	mg/L	0.0050	ND	ND
Silver		0.0050		
Zinc	mg/L		ND	ND
Mercury	mg/L mg/L	0.0100	ND ND	0.039 ND
Total discount colle				
Total dissolved solids TDS	mg/L	10	720	990
Organochlorine Pesticides				
Aldrin	me/I	0.0800	ND	MIT
Dieldrin	mg/L			ND
	mg/L	0.0600	ND	ND
Endrin aldehyde	mg/L	0.2000	ND	ND
Endrin	mg/L	0.4000	ND	ND
Heptachlor	mg/L	0.0600	ND	ND
Heptachlor epoxide	mg/L	0.1000	ND	ND
4,4' - DDT	mg/L	0.2000	ND	ND
4,4' - DDE	mg/L	0.0800	ND	ND
4,4' - DDD	mg/L	0.1000	ND	ND
Endosulfan I	mg/L	0.1000	ND	ND
Endosulfan II	mg/L	0.1000	ND	ND
alpha-BHC	mg/L	0.0600	ND	ND
beta-BHC	mg/L	0.0600	ND	ND
gamma-BHC (Lindane)	mg/L	0.0600	ND	ND
delta-BHC	mg/L	0.0600	ND	ND
Endosulfan sulfate	mg/L	0.2000	ND	ND
4,4'-Methoxychlor	mg/L	0.2000	ND	ND
Toxaphene			D. 1753	5.05
Chlordane	mg/L mg/L	1.0000	ND ND	ND ND
Surrogate(s)				
2,4,5,6-Tetrachloro-m-xyl	0/	en 122	100	022
Decachlorobiphenyl	%	62 - 123 56 - 136	108 97.2	86.6 53.2
Total Oil & Grease (Petroleu	mg/L	1.0000	ND	ND
San			110	110
Ammonia	mg/L	0.5000	ND	ND
Hardness	mg/L	1.0000	539	623
Total Phosphorous	mg/L	0.0100	0.3	0.8
Total Kjeldahl Nitrogen	mg/L	0.5000	ND	ND
Total Organic Nitrogen	mg/L	0.5000	ND	ND
H	mg/L	0.0000	8.3	8.5
Chlorinated Herbicides				
Dalapon	mg/L	5.0000	ND	ND
Dicamba	mg/L	0.5000	ND	ND
MCPP	mg/L	250	ND	ND
MCPA	mg/L	250	ND	ND
Dichlorprop	mg/L	1.0000	ND	ND
2,4-D	mg/L	1.0000	ND	ND
and the second s	Section 1981	0.5000	ND	ND
2.4.5-TP				-
2,4,5-TP 2,4,5-T	mg/L mg/L			ND
2,4,5-T	mg/L	0.5000	ND	ND
				ND ND



Air temperature measured at Lopez Dam, May 1999 - January 2001. Figure A-1.

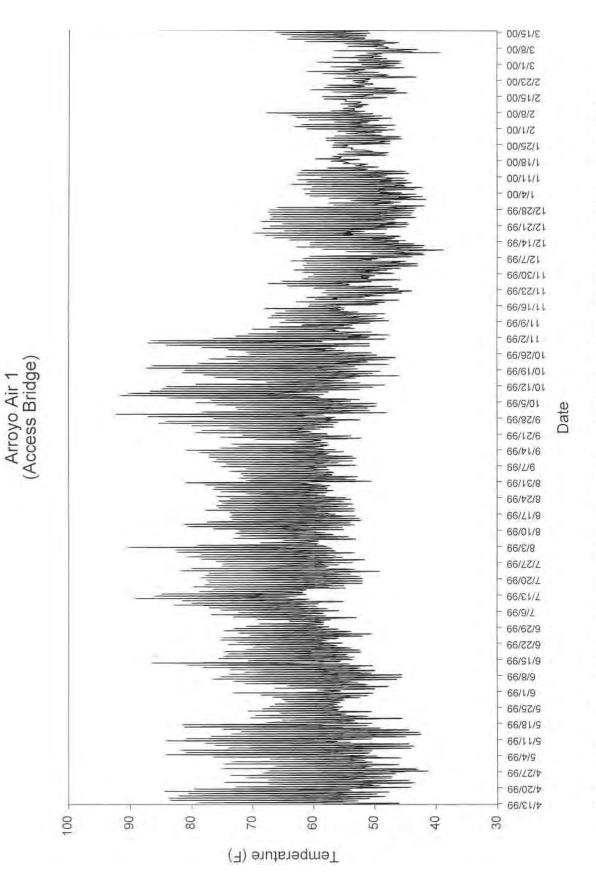
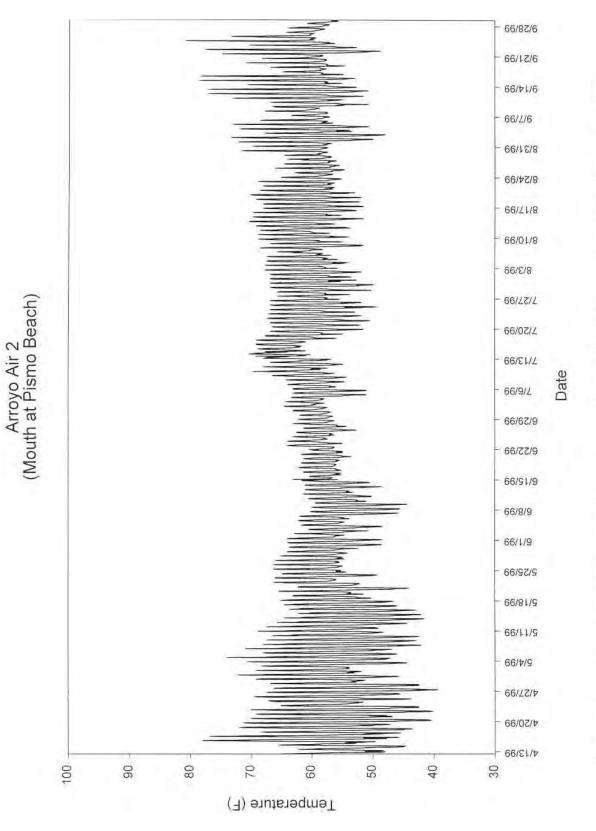
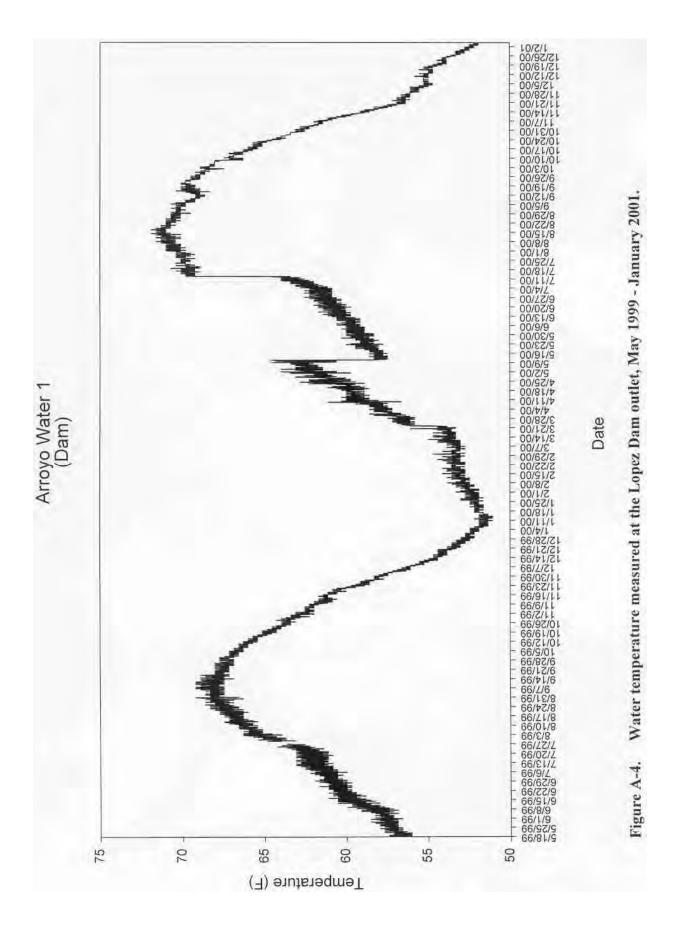
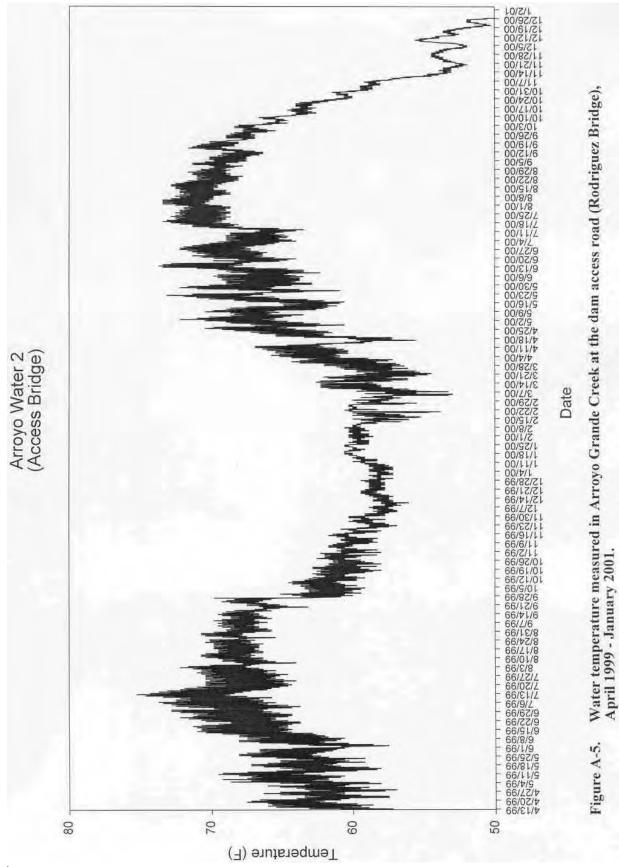


Figure A-2. Air temperature measured at the dam access road (Rodriguez Bridge), April 1999 - March 2000.

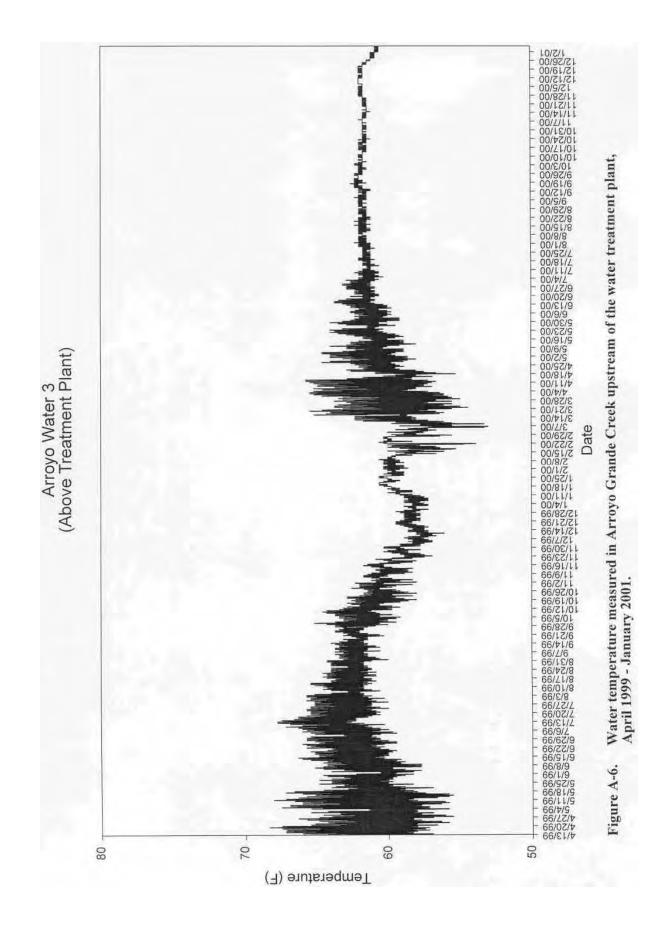


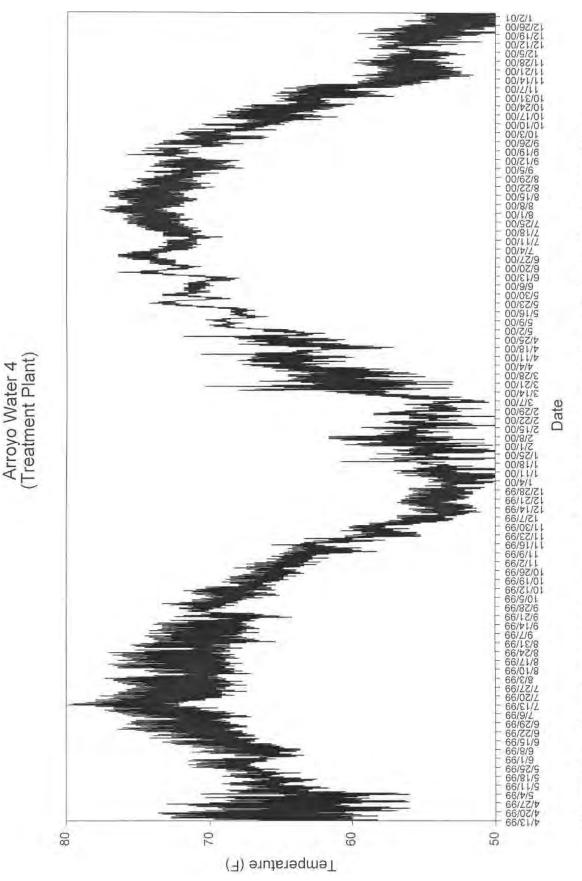
Air temperature measured at the Arroyo Grande Creek lagoon, April 1999 - September 1999.



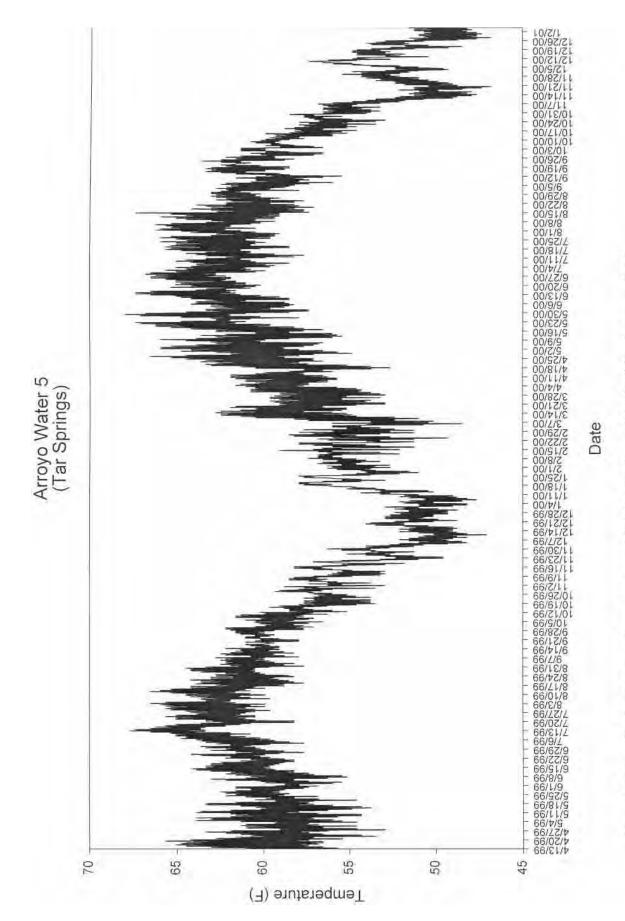


\

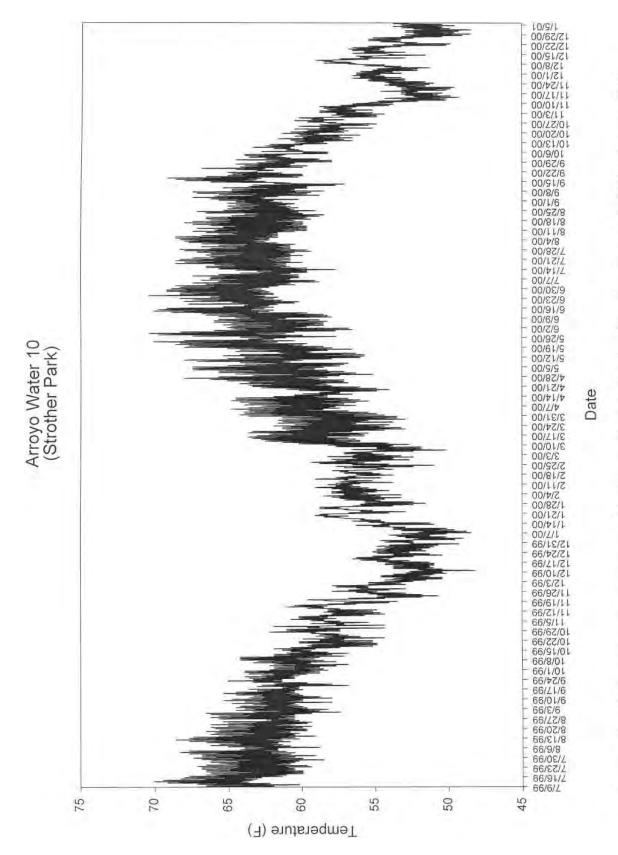




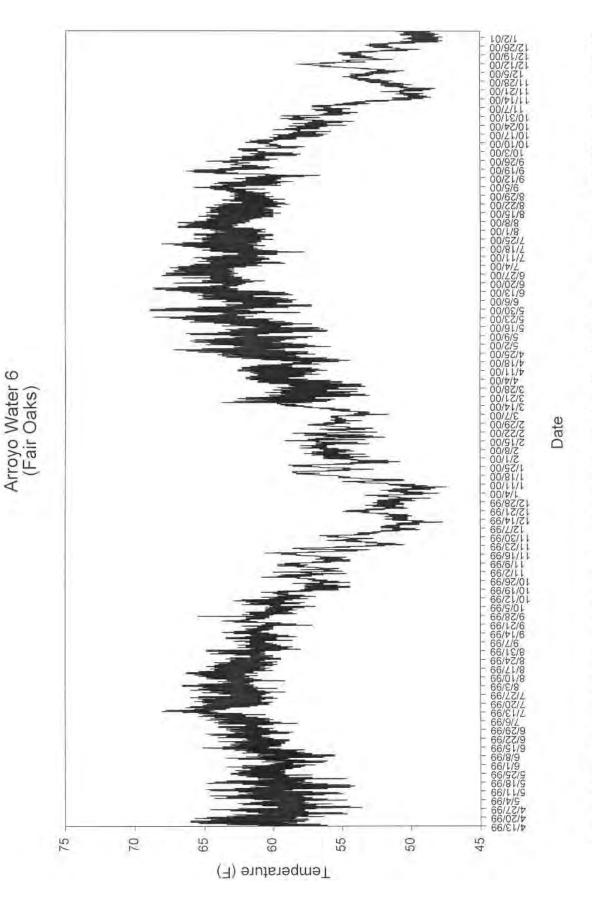
Water temperature measured in the water treatment plant outfall, April 1999 - January 2001. Figure A-7.



Water temperature measured in Tar Springs, April 1999 - January 2001. Figure A-8.



Water temperature measured in Arroyo Grande Creek at Strother Park, July 1999 - January 2001. Figure A-9.



Water temperature measured in Arroyo Grande Creek at Fair Oaks Boulevard, April 1999 - January 2001.

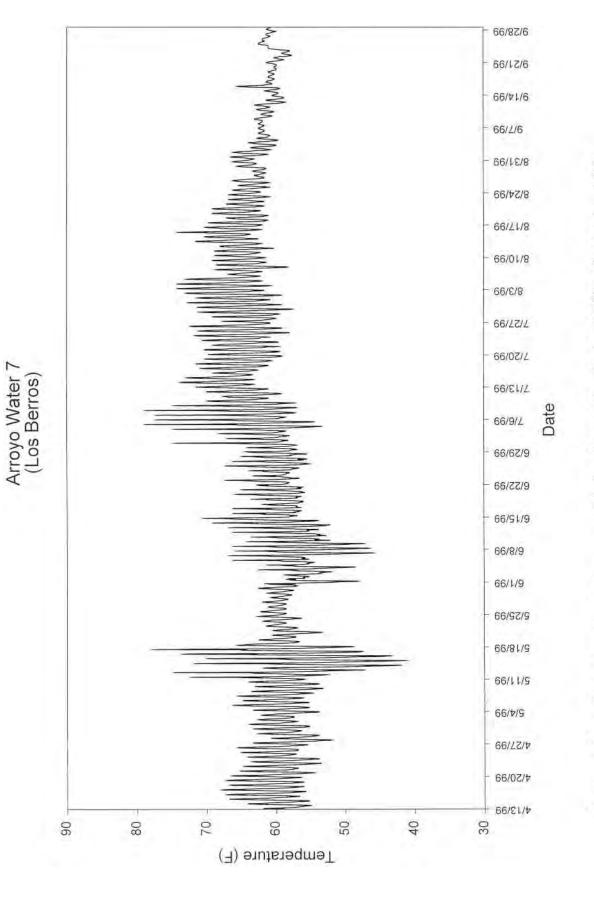
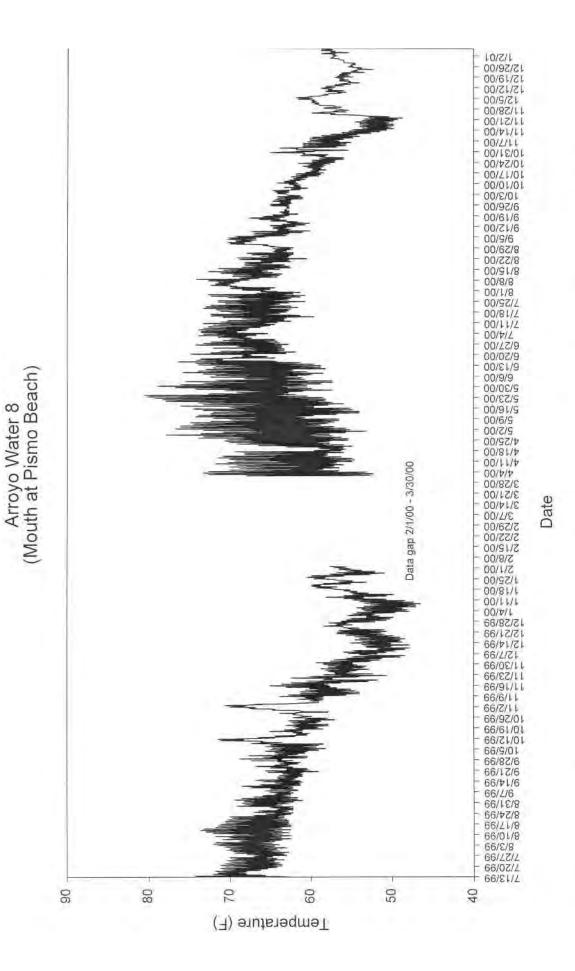


Figure A-11. Water temperature measured in Los Berros Creck, April 1999 - September 1999.



Water temperature measured in Arroyo Grande Creek lagoon, July 1999 - January 2001. Figure A-12.

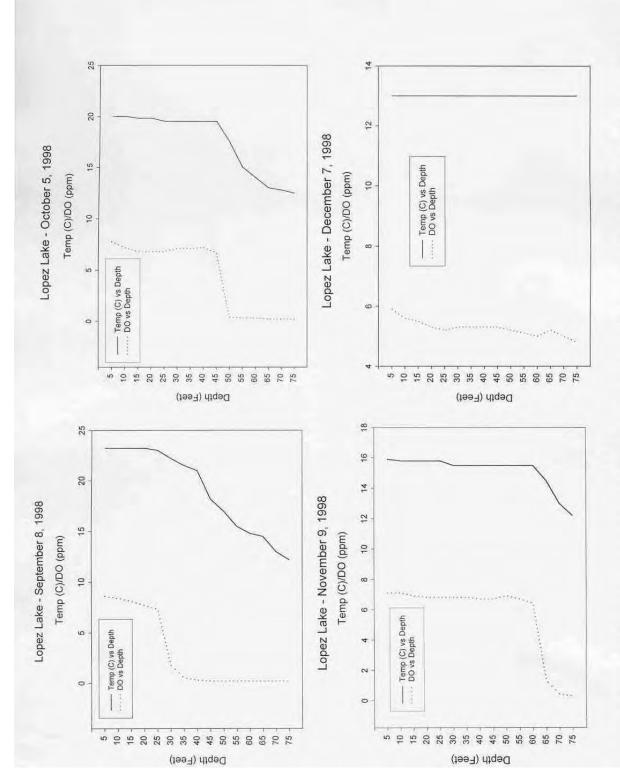


Figure A-13. Water temperatures and dissolved oxygen profiles measured within Lopez Lake, September 1998-August 1999.

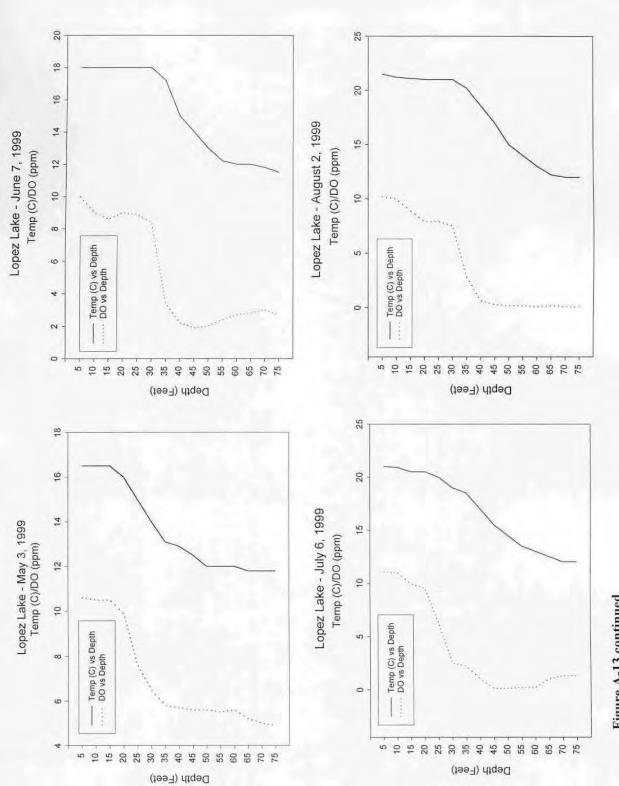
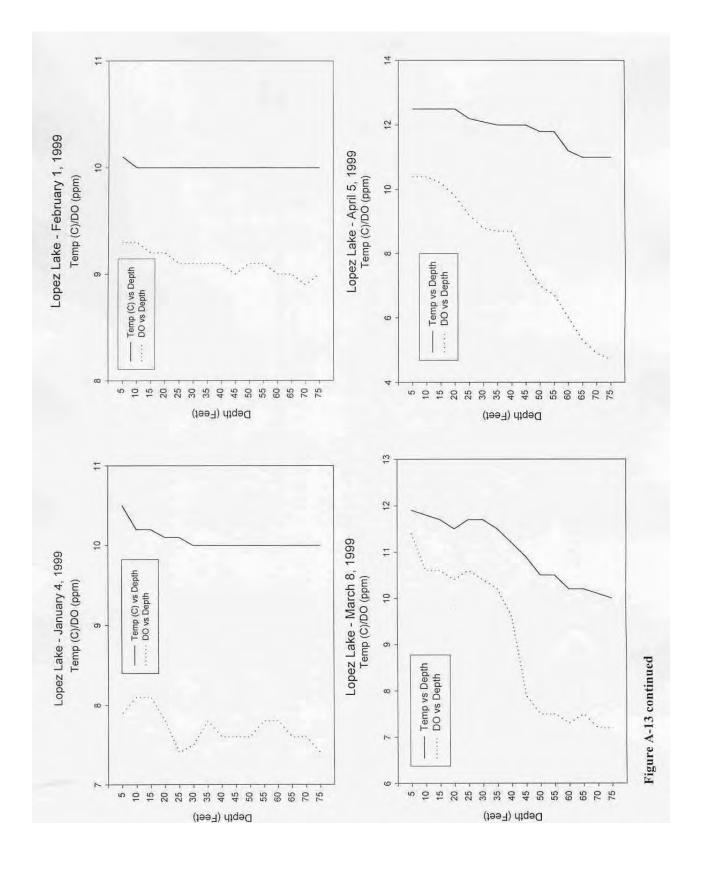


Figure A-13 continued



#### IMPLEMENTING AGREEMENT

#### by and between

#### SAN LUIS OBISPO FLOOD CONTROL AND WATER CONSERVATION DISTRICT ZONE 3.

### THE U.S. FISH AND WILDLIFE SERVICE and THE NATIONAL MARINE FISHERIES SERVICE,

and

#### THE CALIFORNIA DEPARTMENT OF FISH AND GAME

TO ESTABLISH A MITIGATION PROGRAM FOR STEELHEAD AND CALIFORNIA RED-LEGGED FROGS AND THEIR ASSOCIATED HABITATS AT ARROYO GRANDE CREEK, DOWNSTREAM OF LOPEZ DAM OF THE LOPEZ PROJECT, SAN LUIS OBISPO COUNTY, CALIFORNIA.

This Implementing Agreement ("Agreement"), made and entered into as of the \_\_\_ day of \_\_\_, 2004, by and among SAN LUIS OBISPO FLOOD CONTROL AND WATER CONSERVATION DISTRICT ZONE 3 ("the District"), the UNITED STATES FISH AND WILDLIFE SERVICE ("FWS") and the NATIONAL OCEANIC AND ATMOSPHERIC ADMINISTRATION, FISHERIES SERVICE ("NOAAF") (collectively, "the Services"), and the CALIFORNIA DEPARTMENT OF FISH AND GAME ("DFG"), hereinafter collectively called the "Parties," defines the Parties' roles and responsibilities and provides a common understanding of action that will be undertaken to minimize and mitigate the effects on the subject species and their associated habitats at Arroyo Grande Creek, downstream of Lopez Dam, in San Luis Obispo County, California.

### 1.0 RECITALS

This Agreement is entered into with regard to the following facts:

WHEREAS, the operation of the Lopez Project, as described in Section 1.0 of the "Arroyo Grande Habitat Conservation Plan (HCP) and Environmental Assessment/ Initial Study (EA/IS) For the Protection of Steelhead and California Red-Legged Frogs" ("the HCP"), has been determined to affect the quality and availability of habitat in Arroyo Grande Creek downstream of Lopez Dam, for the federally-listed anadromous steelhead (*Oncorhynchus mykiss*) and California red-legged frogs (*Rana aurora draytonii*); and,

WHEREAS, neither steelhead nor California red-legged frogs are currently listed for protection under the California Endangered Species Act, but are identified as species of special concern and may be listed by the DFG in the future; and,

WHEREAS, because of the overlap and concurrent jurisdiction of the Services and the

DFG over the subject species, the District lacks assurances that compliance with requirements imposed by any one of the regulatory agencies will be timely and will satisfy requirements that may be imposed by any other agency; and,

**WHEREAS**, the District seeks assurances from the Services and the DFG that, as long as the terms of the HCP and any incidental take permit issued pursuant to the HCP and this Agreement are fully and faithfully performed, no additional conservation and mitigation measures will be required except as provided for in this Agreement or as may be required by law; and,

**WHEREAS**, the District has developed a series of measures described in the HCP, to minimize and mitigate the effects of the operation of the Lopez Project upon the subject species and their associated habitats; and,

**THEREFORE**, the Parties hereto do hereby understand and agree as follows:

#### 2.0 **DEFINITIONS**

The following terms as used in this Agreement shall have the meanings set forth below:

- 2.1 The term "Permit," or "Permits," shall mean such incidental take permit(s) respectively issued by the Services to the District pursuant to Section 10(a)(1)(B) of the Endangered Species Act ("ESA"), and by DFG pursuant to Section 2081 of the California Endangered Species Act ("CESA").
- 2.2 The term "Permit Area" shall mean the approximately 13-mile reach of Arroyo Grande Creek downstream from Lopez Dam to its confluence with the Pacific Ocean, in San Luis Obispo County, California; including the riparian lands along Arroyo Grande Creek that support ecological processes associated with habitat for the subject steelhead and red-legged frogs, and that have been designated as critical habitat by NOAAF for steelhead and by FWS for California red-legged frogs in the Arroyo Grande Creek watershed. The Permit Area is depicted in Figure 1-1 of the HCP.
- **2.3** The term "Permittee" shall mean the District.
- 2.4 The term "Conservation Plan" shall mean the HCP prepared in connection with the proposed (preferred) action described at Section 4.0 of the HCP.
- 2.5 The term "Plan Species" shall mean the species adequately covered in the HCP and identified in Section 1.0 of this Agreement. The term "adequately covered," as used herein, is defined by 50 CFR § 17.3 (2003) to mean, "with respect to species listed pursuant to Section 4 of the ESA, that a proposed conservation plan has satisfied the permit issuance criteria under Section 10(a)(2)(B) of the ESA for the species covered by the plan, and, with respect to unlisted species, that a proposed conservation plan has satisfied the permit issuance criteria under Section 10(a)(2)(B) of the ESA that would otherwise apply if the unlisted species covered by the plan were actually listed."
- **2.6** [Intentionally omitted.]
- 2.7 The term "unforeseen circumstances" means any significant, unanticipated adverse change in the status of the Plan Species or in their habitats; or any significant unanticipated adverse change in impacts of the project or in other

factors upon which the HCP is based. The term "unforeseen circumstances" as defined in this Agreement is intended to have the same meaning as "extraordinary circumstances" as used in the FWS "No Surprises" policy.

#### 3.0 HABITAT CONSERVATION PLAN

Pursuant to the provisions of Section l0(a)(l)(B) of the ESA and Section 2081 of the CESA, the Permittee has prepared a HCP and submitted it to the Services and DFG, with a request that the Services and DFG respectively issue a Permit to allow the Plan Species to be incidentally taken within the Permit Area as depicted and described in Figure 1-1 of the HCP. The HCP proposes a mitigation program for the Plan Species and their habitats.

#### 4.0 <u>INCORPORATION OF HCP</u>

The HCP and each of its provisions are intended to be, and by this reference are, incorporated herein. In the event of any direct contradiction between the terms of this Agreement and the HCP, the terms of this Agreement shall control. In all other cases, the terms of this Agreement and the terms of the HCP shall be interpreted to be supplementary to each other.

#### 5.0 LEGAL REQUIREMENTS

In order to fulfill the requirements that will allow the Services and DFG to respectively issue Permits to the District, the HCP sets forth measures that are intended to ensure that any take occurring within the Permit Area will be incidental; that the impacts of the take will, to the maximum extent practicable, be minimized and mitigated; that procedures to deal with unforeseen circumstances will be provided; that adequate funding for the HCP will be provided; and that the take will not appreciably reduce the likelihood of the survival and recovery of the Plan Species in the wild (with respect to a Permit issued by the Services) and the Plan Species' capability to survive and reproduce (with respect to a Permit issued by DFG).

#### 6.0 COOPERATIVE EFFORT

In order that each of the legal requirements as set forth in Paragraph 5.0 hereof are fulfilled, each of the Parties to this Agreement must perform certain specific tasks as more particularly set forth in the HCP. The HCP thus describes a cooperative program by Federal, State and County agencies to mitigate the effects of the Lopez Project operations on the Plan Species.

#### 7.0 TERMS USED

Terms defined and utilized in the HCP, the ESA and the CESA shall have the same meaning when utilized in this Agreement, except as specifically noted.

#### 8.0 PURPOSES

The purposes of this Agreement are:

- **8.1** To ensure implementation of each of the terms of the HCP;
- **8.2** To further the conservation of the Plan Species and their associated habitats

- during implementation of the HCP;
- **8.3** To contractually bind each Party to fulfill and faithfully perform the obligations, responsibilities, and tasks assigned to it under the terms of the HCP and this Agreement;
- **8.4** To describe remedies and recourse should any Party fail to perform its obligations, responsibilities, and tasks as set forth in this Agreement; and,
- As stated in Paragraph 12.3.a. hereof, to provide assurances to the Permittee that as long as the terms of the HCP and the Permit issued pursuant to the HCP and this Agreement are fully and faithfully performed, no additional conservation and mitigation measures will be required except as provided for in this Agreement or as may be required by subsequently enacted statute.

#### **9.0 TERM**

9. <u>Stated Term.</u> This Agreement shall become effective on the date that the Services and the DFG issue the Permits requested in the HCP and shall remain in full force and effect for a period of 20 years, or until termination of the Permit, whichever occurs sooner. The 20-year permit period will not begin until final approval of the HCP and issuance of the Permits.

#### 10.0 FUNDING

- 10.1 The Permittee will provide direct funding, or equivalent in-kind services, for habitat improvement under the HCP, in accordance with Section 7.0 of the HCP. The Permittee should notify the Services and the DFG if the Permittee's funding resources have materially changed, including a discussion of the nature of the change, from the information provided in Section 7.0 of the HCP.
- 10.2 The Permittee shall further ensure that funding is available to meet its obligations under this Agreement, the Permits and the HCP, through designated accounts described in Sections 7.1 (Monitoring Account), 7.2 (Conservation Account), and 7.3 (Changed Circumstances Account) of the HCP. The designated accounts shall be solely designated for their respective purposes, and shall be in the amounts specified in HCP, and shall be maintained for the 20-year duration of the HCP.
  - a. Monitoring Account. The District will commit \$50,000 per year, or the equivalent value of in-kind services, over the 20-year duration of the HCP, for monitoring and performance evaluation in Arroyo Grande Creek. The HCP monitoring will be reviewed on an annual basis by the Technical Committee, as described in Section 6.3.2 of the HCP, consisting of representatives from FWS, NOAAF (Southwest Region), DFG, and the District ("the Technical Committee"), and summarized in annual monitoring reports for use in evaluating priorities and refinements in the program.
  - b. Conservation Account. Conservation Account funds will be placed in an interest-bearing account specifically designated for implementation of the HCP. Cumulative total financial commitment by the District to the Conservation Account will not exceed \$1,000,000. Funds allocated to the Conservation Account by the District will be \$50,000 per year for 20

years, less the value of the District's in-kind services. The Technical Committee will identify and evaluate protective measures and habitat enhancement as part of the HCP. The Technical Committee shall consider biological benefits of the proposed action relative to its costs. Priority shall be given to activities producing the greatest net positive environmental benefit for available funding from the local cost-share allocated by the District, in combination with funding augmentation through State and/or Federal sources. Technical Committee members will help develop grant applications and proposals and provide letters of support to assist the District in securing additional funding for activities conducted under the HCP. Any grant funds will be used to augment the District's financial commitment to the HCP and will not reduce or modify responsibility of the District to the actions outlined in the HCP. The Conservation Account principal of \$1,000,000 and all interest accrued by the account will be available for allocation to conservation measures under the HCP. If funds are not fully appropriated for conservation measures at completion of the 20-year HCP period, the funds will be allocated toward future conservation projects by consent of the parties, or the HCP will be amended to extend the termination date. The cost for operation and maintenance of habitat improvements implemented under the HCP shall be part of the allocation of funds from the Conservation Account.

c. Changed Circumstances Account. The funding obligation for changed circumstances, as described in Section 7.3 of the HCP, shall be limited to a maximum \$100,000 per event. If money is allocated from the account to address changed circumstances adversely affecting the biological performance of the HCP, the District will replenish the revolving Changed Circumstances Account to the \$100,000 limit. The \$100,000 Changed Circumstances Account will be maintained throughout the duration of the HCP. At completion of the HCP period, the principal and all accrued interest from the Changed Circumstances Account will revert to the District. Cost for repairs to Lopez dam or any element of the HCP resulting from catastrophic damage exceeding the \$100,000 limit are considered unforeseen circumstances, as discussed in Section 8 of the HCP.

# 11.0 RESPONSIBILITIES OF THE PARTIES IN MITIGATION PROGRAM IMPLEMENTATION AND MONITORING RESPONSIBILITIES OF THE PERMITTEE

- **11.1** Responsibilities of the Permittee.
  - a. The HCP will be properly functioning if the terms of the Agreement have been or are being fully implemented.
  - b. The Permittee shall undertake all activities set forth in the HCP in order to meet the terms of the HCP and comply with the Permit, including adaptive management procedures described in subparagraph (c) below.
  - c. As set forth in Section 6.3 of the HCP, the HCP uses adaptive management to account for new information from biological monitoring conducted under the HCP and information collected in the region by other investigators. The adaptive management strategy includes priorities and

program adjustments to respond to new information on risk of adverse effects on the Plan Species, uncertainty, and alternative methods to avoid, minimize, or mitigate adverse effects on the Plan Species. A Technical Committee, as described in Section 6.3.2 of the HCP, consisting of representatives from FWS, NOAAF (Southwest Region), DFG, and the District, will provide scientific guidance in evaluating, monitoring, reviewing and revising priorities, identifying actions to protect the Plan Species, and improve and enhance habitat conditions in Arroyo Grande Creek and the adjacent watershed, and provide recommendations to the District regarding funding of management actions under the HCP.

d. The Permittee shall prepare and submit an annual report documenting the annual review and recommendations by the Technical Committee on funding priorities and allocations from the designated accounts described in Paragraph 10 above, and the current status of account contributions and expenditures. The annual report will be submitted to each participating State and Federal resource agency, and will include biological monitoring results obtained as part of the HCP and relevant results from other organizations describing changes in population abundance or geographic distribution of the Plan Species, or other scientific information relevant to adaptive management of the HCP; a summary of key issues, conclusions, and recommendations of the Technical Committee on funding allocations, including discussion of agreement and disagreement on funding priorities among Technical Committee members; status of design, construction, and performance monitoring of projects implemented under the HCP; recommended modifications or refinements to the HCP based on performance monitoring, compliance with operational criteria, incidental take, or changed and unforeseen circumstances; a summary of District contributions to the HCP account and expenditures including allocations for approved projects, services-in-kind, commitments, and expenditures of grant funds secured from cost-sharing programs, and annual and cumulative contributions and expenditures; and a status report on grant applications and proposals for funding augmentation.

The Permittee will distribute the final annual report to State and Federal agencies, and other interested parties, by March 15 of each year.

e. Environmental Review. Operation of the Lopez Project in accordance with the proposed (preferred) action as described in Section 4 of the HCP is an action subject to CEQA review. The District has completed in an Initial Study addressing the proposed (preferred) action pursuant to CEQA guidelines, that accompanies the HCP.

#### **11.2** Responsibilities of the Services.

- a. The Services shall cooperate and provide, to the extent funding is available, technical assistance to the Permittee and other assistance as may otherwise be necessary to assist the Permittee in undertaking all activities set forth in the HCP in order to meet the terms of the HCP and comply with the Permit as set forth below. Nothing in this Agreement shall require the Services to act in a manner contrary to the requirements of the Anti-Deficiency Act.
  - 1) The Services shall assist the Permittee and DFG in the establishment of appropriate methods for surveying, trapping, releasing, monitoring,

and/or implementing other actions necessary to minimize any adverse impacts to the Plan Species and their associated habitats, as described in Section 5.1 of the HCP:

- 2) The Services shall assist the Permittee with processing any permits necessary to authorize designated project biologist(s) to undertake live trapping, collection, handling, marking, monitoring, and/or other necessary actions specified in Section 5.1 of the HCP;
- 3) The Services shall maintain open communication with the Permittee to assist in the implementation of and compliance with the HCP;
- 4) The Services shall review and provide timely comments on all reports required to be submitted to the Services under the HCP and this Agreement.
- 5)The Services shall fulfill responsibilities and provide assistance as Technical Committee members, as more particularly described in the HCP, including assisting with developing grant applications and proposals, and providing letters of support to assist the District in securing additional funding for activities conducted under the HCP.
- b. After issuance of a Permit under the ESA, the Services shall monitor the implementation thereof, including each of the terms of this Agreement and the HCP in order to ensure compliance with the Permit, the HCP and this Agreement.
- c. Environmental Review. Issuance of a Section 10(a)(1)(B) Permit to the Permittee by the Services is an action subject to NEPA review. [The Services are the co-lead agencies under NEPA and have prepared an environmental assessment addressing the Section 10(a)(1)(B) Permit that accompanies the HCP.]

#### **11.3** Responsibilities of the DFG.

- a. The DFG shall cooperate and provide, to the extent funding is available, technical assistance to the Permittee and other assistance as may otherwise be necessary to assist the Permittee in undertaking all activities set forth in the HCP in order to meet the terms of the HCP and comply with the Permit as set forth below.
  - 1) The DFG shall assist the Permittee and the Services in the establishment of appropriate methods for surveying, trapping, releasing, monitoring, and/or implementing other actions necessary to minimize any adverse impacts to the Plan Species and their associated habitats, as described in Section 5.1 of the HCP:
  - 2) The DFG shall assist the Permittee with processing any permits necessary to authorize designated project biologist(s) to undertake live trapping, collection, handling, marking, monitoring, and/or other necessary actions specified in Section 5.1 of the HCP;
  - 3) The DFG shall maintain open communication with the Permittee to assist in the implementation of and compliance with the HCP;

- 4) The DFG shall review and provide timely comments on all reports required to be submitted to the DFG under the HCP and this Agreement.
- 5) The DFG shall fulfill responsibilities and provide assistance as Technical Committee members, as more particularly described in the HCP, including assisting with developing grant applications and proposals, and providing letters of support to assist the District in securing additional funding for activities conducted under the HCP.

b. After issuance of a Permit under CESA, the DFG shall monitor the implementation thereof, including each of the terms of this Agreement and the HCP in order to ensure compliance with the Permit, the HCP and this Agreement.

#### 12.0 REMEDIES AND ENFORCEMENT

#### 12.1 REMEDIES IN GENERAL

Except as set forth below, each Party shall have all remedies otherwise available to enforce the terms of this Agreement, the Permit, and the HCP, and to seek remedies for any breach hereof, subject to the following:

#### a. <u>No Monetary Damages</u>

No Party shall be liable in monetary damages to any other Party for any breach of this Agreement, any performance or failure to perform a mandatory or discretionary obligation imposed by this Agreement or any other cause of action arising from this Agreement. Notwithstanding the foregoing:

#### (1) Retain Liability

Except as provided by the Permits issued in connection with the HCP, each Party shall retain whatever liability it would otherwise possess for its present and future acts or failure to act in the absence of this Agreement.

#### (2) Responsibility of the United States

Except as provided by the Permits issued in connection with this HCP, nothing contained in this Agreement is intended to limit the authority of the United States government to seek civil or criminal penalties or otherwise fulfill its enforcement responsibilities under the ESA.

#### b. INJUNCTIVE AND TEMPORARY RELIEF

The Parties acknowledge that the Plan Species are unique and that their loss as species would result in irreparable damage to the environment and that therefore, in the event of breach of this Agreement, injunctive and temporary relief may be appropriate to ensure compliance with the terms of the HCP.

#### 12.2 THE PERMIT

a. [Intentionally omitted.]

#### b. PERMIT SUSPENSION OR REVOCATION

Except as otherwise provided for under the terms of the Agreement, the relevant Permits respectively shall be suspended or revoked in conformance with the provisions of 50 CFR 13.27 through 13.29 (2002), or with the provisions of Cal. Code. Regs., tit.14, § 783.7 (2003), as the same exists as of the date hereof.

#### 12.3 LIMITATIONS AND EXTENT OF ENFORCEABILITY

#### a. NO SURPRISES POLICY

Subject to the availability of appropriated funds as provided in Paragraph 14.6 hereof, and except as otherwise required by law, no further mitigation for the effects of the operation of the Lopez Project upon the Plan Species will be required from the Permittee who has otherwise abided by the terms of the HCP, except in the event of unforeseen circumstances; provided that any such additional mitigation will not require additional land use restrictions or financial compensation from the Permittee without his/her written consent, as provided for under 50 CFR §§ 17.32(b)(5)(ii), -(iii)(B) (2002).

### b. PRIVATE PROPERTY RIGHTS AND LEGAL AUTHORITIES UNAFFECTED

Except as otherwise specifically provided herein, nothing in this Agreement shall be deemed to restrict the rights of the Permittee to the use or development of those lands, or interests in lands, constituting the Permit Area; provided, that nothing in this Agreement shall absolve the Permittee from such other limitations as may apply to such lands, or interests in lands, under other laws of the United States and the State of California.

#### 13.0 AMENDMENTS

Except as otherwise set forth herein, this Agreement may be amended consistent with the ESA and with the written consent of each of the Parties hereto.

#### 14.0 MISCELLANEOUS PROVISIONS

#### 14.1 NO PARTNERSHIP

Except as otherwise expressly set forth herein, neither this Agreement nor the HCP shall make or be deemed to make any Party to this Agreement the agent for or the partner of any other Party.

#### 14.2 SUCCESSORS AND ASSIGNS

This Agreement and each of its covenants and conditions shall be binding on and

shall inure to the benefit of the Parties hereto and their respective successors and assigns.

#### 14.3 NOTICE

Any notice permitted or required by this Agreement shall be delivered personally to the persons set forth below or shall be deemed given five (5) days after deposit in the United States mail, certified and postage prepaid, return receipt requested and addressed as follows or at such other address as any Party may from time to time specify to the other Parties in writing:

Assistant Regional Director United States Fish and Wildlife Service [Street Address] [City, State, Zip Code]

Assistant Regional Director National Oceanic and Atmospheric Administration - Fisheries [Street Address] [City, State, Zip Code]

Director
California Department of Fish and Game
[Street Address]
[City, State, Zip Code]

San Luis Obispo County Flood Control & Water Conservation District Attn: County Engineer
County Government Center, Room \_\_\_\_
1035 Palm Street
San Luis Obispo, CA 93408

#### 14.4 ENTIRE AGREEMENT

This Agreement, together with the HCP and the Permit(s), constitutes the entire Agreement between the Parties. It supersedes any and all other Agreements, either oral or in writing among the Parties with respect to the subject matter hereof and contains all of the covenants and Agreements among them with respect to said matters, and each Party acknowledges that no representation, inducement, promise or Agreement, oral or otherwise, has been made by any other Party or anyone acting on behalf of any other Party that is not embodied herein.

#### 14.5 ELECTED OFFICIALS NOT TO BENEFIT

No member of or delegate to Congress shall be entitled to any share or part of this Agreement, or to any benefit that may arise from it.

#### 14.6 AVAILABILITY OF FUNDS

Implementation of this Agreement and the HCP by the Services is subject to the requirements of the Anti-Deficiency Act and the availability of appropriated funds.

Nothing in this Agreement will be construed by the parties to require the obligation, appropriation, or expenditure of any money from the U.S. treasury. The Parties acknowledge that the Services will not be required under this Agreement to expend any Federal agency's appropriated funds unless and until an authorized official of that agency affirmatively acts to commit to such expenditures as evidenced in writing.

#### 14.7 DUPLICATE ORIGINALS

This Agreement may be executed in any number of duplicate originals. A complete original of this Agreement shall be maintained in the official records of each of the Parties hereto.

#### 14.8 THIRD PARTY BENEFICIARIES

Without limiting the applicability of the rights granted to the public pursuant to the provisions of 16 U.S.C. § 1540(g), this Agreement shall not create any right or interest in the public, or any member thereof, as a third party beneficiary hereof, nor shall it authorize anyone not a Party to this Agreement to maintain a suit for personal injuries or property damages pursuant to the provisions of this Agreement. The duties, obligations, and responsibilities of the Parties to this Agreement with respect to third parties shall remain as imposed under existing Federal or State law.

#### 14.9 RELATIONSHIP TO THE ESA AND OTHER AUTHORITIES

The terms of this Agreement shall be governed by and construed in accordance with the ESA and other applicable laws. In particular, except as provided in the Permits issued in connection with the HCP, nothing in this Agreement is intended to limit the authority of the Service to seek penalties or otherwise fulfill its responsibilities under the ESA. Moreover, nothing in this Agreement is intended to limit or diminish the legal obligations and responsibilities of the Service as an agency of the Federal government.

#### 14.10 REFERENCES TO REGULATIONS

Any reference in this Agreement, the HCP, or the Permit to any regulation or rule of the Service shall be deemed to be a reference to such regulation or rule in existence at the time an action is taken.

#### 14.11 APPLICABLE LAWS

All activities undertaken pursuant to this Agreement, the HCP, or the Permit must be in compliance with all applicable State and Federal laws and regulations.

IN WITNESS WHEREOF, THE PARTIES HERETO have executed this Implementing Agreement to be in effect as of the date last signed below.

BY	Regional Director United States Fish and Wildlife Service [City, State]	Date
BY	Regional Director [if applicable] National Oceanic and Atmospheric Admini [City, State]	Dateistration Fisheries
BY	Director [if applicable] California Department of Fish and Game [City, State]	Date
BY	Chair, Board of Directors San Luis Obispo County Flood Control & Water Conservation District	Date



## COUNTY OF SAN LUIS OBISPO DRAFT INITIAL STUDY SUMMARY - ENVIRONMENTAL CHECKLIST

Project Title & No. Arroyo Grande Creek Habitat Conservation Plan (HCP); ED03-365

"Potentially Significant Impact" for refer to the attached pages for d	POTENTIALLY AFFECTED: The property or at least one of the environmental fractions on mitigation measures or icant levels or require further study.	actors checked below. Please			
<ul> <li>□ Aesthetics</li> <li>□ Agricultural Resources</li> <li>☑ Air Quality</li> <li>☑ Biological Resources</li> <li>☑ Cultural Resources</li> </ul>	<ul><li>☑ Geology and Soils</li><li>☑ Hazards/Hazardous Materials</li><li>☑ Noise</li><li>☑ Population/Housing</li><li>☑ Public Services/Utilities</li></ul>	<ul><li>☒ Recreation</li><li>☒ Transportation/Circulation.</li><li>☒ Wastewater</li><li>☒ Water</li><li>☐ Land Use</li></ul>			
Mandatory Findings of Significance					
☐ The proposed proposed proposed proposed proposed proposed proposed proposed to be a significant of agreed to by the proposed proposed.  ☐ The proposed pr	posed project could have a significant effect in this case because revisions oject proponent. A MITIGATED NEW project MAY have a significant effect of the county of the c	t effect on the environment, and a not effect on the environment, there in the project have been made by EGATIVE DECLARATION will be ect on the environment, and an eignificant impact" or "potentially at at least one effect 1) has been icable legal standards, and 2) has earlier analysis as described on is required, but it must analyze ficant effect on the environment, yzed adequately in an earlier EIR lards, and (b) have been avoided LARATION, including revisions or			
Prepared by (Print)	Signature	Date			
Reviewed by (Print)	Signature (f	or) Date			

#### **Project Environmental Analysis**

The County's environmental review process incorporates all of the requirements for completing the Initial Study as required by the California Environmental Quality Act (CEQA) and the CEQA Guidelines. The Initial Study includes staff's on-site inspection of the project site and surroundings and a detailed review of the information in the file for the project. In addition, available background information is reviewed for each project. Relevant information regarding soil types and characteristics, geologic information, significant vegetation and/or wildlife resources, water availability, wastewater disposal services, existing land uses and surrounding land use categories and other information relevant to the environmental review process are evaluated for each project. Exhibit A includes the references used, as well as the agencies or groups that were contacted as a part of the Initial Study. The Environmental Division uses the checklist to summarize the results of the research accomplished during the initial environmental review of the project.

Persons, agencies or organizations interested in obtaining more information regarding the environmental review process for a project should contact the County of San Luis Obispo Environmental Division, Rm. 310, County Government Center, San Luis Obispo, CA, 93408-2040 or call (805) 781-5600.

#### A. PROJECT

The Project is a proposal by the San Luis Obispo County Food Control and Water Conservation District (Zone 3) to implement a Habitat Conservation Plan (HCP) to protect and enhance habitat conditions within Arroyo Grande Creek for southern anadromous steelhead and California red-legged frogs pursuant to the requirements of the Federal Endangered Species Act. The HCP addresses the operation of Lopez Dam with respect to water flows in Arroyo Grande Creek from the dam downstream to the Pacific Ocean, a distance of approximately 13.5 miles. The HCP also includes the implementation of habitat restoration activities between the dam and Fair Oaks Boulevard, a distance of approximately 10 miles. The HCP duration would be from 2005 through 2025. The HCP would comply with the Endangered Species Act, provide incidental take authorization for steelhead and red-legged frogs resulting from District operations and maintenance activities affecting Arroyo Grande Creek, and provide enhanced habitat conditions and protection for both red-legged frogs and southern steelhead.

#### Introduction

San Luis Obispo County Flood Control and Water Conservation District Zone 3 (District) operates and maintains Lopez Lake, in the Arroyo Grande Creek watershed, for municipal and agricultural water supplies. The Arroyo Grande Creek watershed downstream of Lopez Dam also provides habitat for a variety of fish and wildlife species including southern anadromous steelhead (*Oncorhynchus mykiss*) inhabiting the South-Central California Coast Evolutionary Significant Unit (ESA) and California redlegged frogs (*Rana aurora draytonii*). Both steelhead and red-legged frogs are threatened species under the Federal Endangered Species Act. Operation of the reservoir and associated releases into Arroyo Grande Creek, in addition to other operations and maintenance activities performed by the District associated with the project, affect the quality and availability of habitat for steelhead and redlegged frogs, and may result in direct or indirect incidental take of these protected species.

Section 10(a)(1)(B) of the Endangered Species Act permits a non-federal entity (such as the San Luis Obispo County Flood Control and Water Conservation District) to obtain incidental take authorization for protected species as a result of covered activities through development of a Habitat Conservation Plan (HCP). The District has developed a draft HCP, describing commitments and assurances associated with implementation of measures to avoid, minimize, and mitigate impacts of District activities on steelhead and red-legged frogs. The HCP would also serve as the basis for compliance with the California Endangered Species Act (California Fish and Game Code 2080.1) in the event that

either covered species is subsequently listed by the state.

#### Overview/Background

The Arroyo Grande Creek watershed is on the Central California Coast in an arid region with highly variable rainfall, precipitation and stormwater runoff. Anadromous steelhead inhabit Arroyo Grande Creek for spawning and egg incubation and as a juvenile rearing habitat. The watershed also supports permanent agricultural crops (e.g., citrus orchards and wine grapes) and seasonal row crops. The permanent populations of nearby communities, including Arroyo Grande, Pismo Beach, Avila Beach, Grover Beach and Oceano, have increased substantially over the past decades, and the area has become a tourist destination. The Lopez Project supplies drinking water to these communities. The District completed construction of Lopez Dam in May 1968, to provide a reliable water supply for agricultural and municipal needs. Lopez Lake stores stormwater runoff during the winter and early spring, and provides managed releases throughout the year to meet downstream demand, as well as diversions from the reservoir through a three-mile pipeline to a water treatment plant which provides treated water to the municipalities listed above. Lopez Lake operations affect the seasonal timing and magnitude of stream flows in Arroyo Grande Creek and thereby affect habitat quality and availability for steelhead and red-legged frogs. However, modifications to reservoir operations to improve instream flow or habitat conditions for steelhead could adversely affect habitat quality and availability for red-legged frogs that also inhabit the watershed.

Concerns about adverse effects of Lopez Lake operations on steelhead resulted in a water right complaint against the District by the California Sport fishing Protection Alliance (CalSPA) in 1994. The water right complaint claims District operation and maintenance of the Lopez Project adversely impacts aquatic habitat in Arroyo Grande Creek. For example, reduced releases from Lopez Lake in winter 1996 dewatered part of Arroyo Grande Creek. And, in the winter of 1998-1999, two adult steelhead were found stranded in a dry portion of the creek. To address these fishery issues, the District commissioned investigations of steelhead and red-legged frogs and their habitat in the lower reaches of Arroyo Grande Creek (Alley 1996, 1997). The District initially agreed to maintain an interim minimum release from Lopez Lake of 7.7 cfs (5 mgd). Subsequently, after completion of a series of stream studies and discussions with the California Department of Fish and Game (CDFG) and the national marine Fisheries Service (NOAA Fisheries), the release rate was adjusted to 6.2 cfs (4 mgd) to protect the steelhead habitat and to support the scientific data collection for the HCP.

During 1999-2000, several studies were performed on the District's behalf to provide information for the HCP. Habitat surveys were conducted as part of an experimental stream flow study to evaluate changes in habitat conditions as a function of stream flow during the juvenile steelhead summer rearing period. Water and air temperatures were monitored along Arroyo Grande Creek downstream of Lopez Lake. Water quality surveys documented diel (within a day: daytime vs. night) variation in water quality parameters such as dissolved oxygen concentrations, and concentrations of various chemical constituents. Hydrologic data from the Arroyo Grande gauging station was used to determine stream flow before and after construction of Lopez Dam. Seasonal and interannual (between years) changes in Lopez Lake storage, reservoir inflow, and reservoir evaporation losses were determined. A computer simulation model was developed, using a monthly time-step, to evaluate changes in Lopez Lake storage under alternative reservoir release schedules to provide steelhead habitat, while meeting downstream agricultural and municipal water supply commitments. Habitat surveys characterized vegetation along the stream corridor and habitat conditions for red-legged frogs.

During 2001-2002, additional field studies were undertaken to evaluate reservoir storage capacity and the potential to adversely affect red-legged frogs or other protected species as a result of fluctuations

in the elevation of Lopez Lake as a consequence of actions implemented in the HCP. Results of the wildlife and habitat surveys conducted around the periphery of Lopez Lake were used to assess and evaluate the potential effects of changes in reservoir storage operations on species and their habitat.

Bathymetric surveys were conducted as part of these investigations to determine changes in reservoir storage capacity that may have resulted from siltation and sediment deposition. Results of the reservoir survey documented a reduction in storage capacity that was subsequently used in the HCP hydrologic modeling to refine estimates of the effects of instream flow releases on reservoir storage and water supply availability. Results of these investigations were used to further analyze and evaluate alternative operational strategies and environmental consequences as part of the development of the HCP.

Information from these investigations, and from previous studies, is the best scientific and commercial data available for use in developing the HCP. Based on information from these surveys and analyses, the District evaluated alternative strategies for habitat protection and enhancement as part of the HCP. Accordingly, the District developed a conservation strategy that includes the following commitments:

- Modifications to operations and maintenance of Lopez Dam involving an instream flow schedule for steelhead;
- Removal of the Arroyo Grande stream flow gage that has been identified as a significant passage impediment to steelhead migration; and
- Funding for habitat enhancement, such as removal of fish passage impediments; improvements to instream habitat structures for steelhead spawning and juvenile rearing; development of habitat for red-legged frogs; and protection and improvement of wetland and riparian areas along the stream corridor.

In connection with the HCP, the District has requested authorization for incidental take of steelhead and red-legged frogs under the Federal Endangered Species Act, and (in the event these species are listed) under the California Endangered Species Act (California Fish and Game Code 2080.1), resulting from activities covered under the HCP. The HCP addresses issues raised by the CalSPA complaint and environmental review requirements of the Lopez Project water rights permit amendment process.

The District is committed to an adaptive management process for identifying and evaluating potential management actions as part of the HCP. Management actions will be considered in context with other activities influencing steelhead and red-legged frog populations and their habitat in the Arroyo Grande Creek watershed. As a result of (1) uncertainties associated with future management actions, (2) identification of actions that provide adaptive or synergistic benefit with other habitat enhancement programs, and (3) the availability of State and federal funding allocations to augment the financial commitments of the District identified in the HCP, the proposed adaptive management process is appropriate for implementing the habitat enhancement elements of the HCP. The HCP provides the necessary framework, and commitment to funding required to identify, implement, and monitor performance of the habitat enhancement actions. State and federal resource agencies will continue to play an active role in working with the District to help ensure that the HCP meets these objectives.

#### Prioritization of HCP Actions

Priorities for management actions under the HCP are as follows. First, modify the instream flow schedule for Arroyo Grande Creek using managed releases from Lopez Lake to:

- Enhance instream habitat for various life stages of steelhead;
- Reduce or avoid adverse impacts from stranding or dewatering steelhead habitat; and
- Reduce or avoid adverse impacts of instream flow releases on red-legged frog habitat.

Second, implement habitat improvement or other actions to reduce or avoid impacts and enhance environmental conditions to benefit steelhead and/or red-legged frogs, as associated with land and facilities owned and operated by the District within the Arroyo Grande Creek designated HCP boundaries. Third, implement habitat improvements or other actions to reduce or avoid impacts and enhance environmental conditions to benefit steelhead and/or red-legged frogs, as associated with land or facilities within the designated HCP boundaries, which are not owned or managed by the District, with concurrence and approval of willing private landowners and other responsible parties. The HCP includes a proposed education and outreach element to provide information to local landowners and other interested parties on opportunities for enhancing and protecting habitat for sensitive species within the Arroyo Grande Creek watershed. A variety of habitat enhancement measures can be considered under the HCP, but first priority will be given to projects directly benefiting the covered species, and addressing impacts of operations or maintenance activities on Arroyo Grande Creek and the adjacent watershed under the direct authority of the District. Since specific habitat enhancement projects have not been identified for implementation as part of the HCP at this time, the environmental assessment is programmatic. Individual habitat enhancement projects proposed for implementation under the HCP will be subject to separate critical review by the HCP technical committee and state and federal permitting and approvals.

Decisions about future actions funded under the HCP will be evaluated under the Adaptive Management Program (Section 6.2 of the draft HCP). Consideration will be given to maximizing benefits for covered species within the designated HCP boundaries. Although the HCP commits the District to fund the identified conservation actions, consideration will also be given to opportunities for funding augmentation through State, federal, or other fishery restoration programs.

#### Species Covered by Permit

A wide variety of native fish, wildlife, and plant species inhabit the Arroyo Grande Creek watershed, but species covered by the incidental take permit associated with the HCP are limited to anadromous southern steelhead (Oncorhynchus mykiss), and California red-legged frog (Rana aurora draytonii). Steelhead and California red-legged frog are listed as threatened species under the Federal Endangered Species Act.

Neither steelhead nor California red-legged frogs are currently listed for protection under the California Endangered Species Act. However, these species are identified as species of special concern and may be listed in the future. For the HCP, both steelhead and California red-legged frogs have been identified as covered species, and the District has requested incidental take authorization under the California Endangered Species Act. Incidental take authorization requested under the HCP, and the associated implementation agreement, would provide authorization by appropriate state and federal agencies for incidental take for currently listed steelhead and red-legged frog. The HCP would also provide the conservation framework for authorizing incidental take of future listed species under each agency's respective authority under California or Federal Endangered Species Acts.

#### **Activities Covered Under the HCP**

The District has requested authorization for incidental take of steelhead and red-legged frog within the HCP boundaries associated with:

- Reservoir storage: collecting water in Lopez Lake that would otherwise flow through Arroyo Grande Creek to the Ocean;
- Uncontrolled spills and managed instream flow releases: the uncontrolled flow of water over the spillway when the lake is full along with a program of releasing water from the reservoir into the creek at planned and prescribed levels;
- Municipal water treatment and supply, including backwash water disposal and water sampling
  activities: The diversion of water from the reservoir through the Lopez water treatment plant for
  delivery to local communities along with the associated activities of water quality sampling in
  the stream and reservoir and the release of backwash water from the water treatment plant
  into the creek (Note that the release of backwash water is conducted pursuant to a water
  quality permit issued by the Regional Water Quality Control Board.);
- Water releases for irrigated agriculture: The release of water from the reservoir into the creek for the express purpose of recharging the aquifer that is tapped by agricultural irrigation wells;
- Rainfall and stream gauging: Programs operated by the district to measure rainfall and creek flow rates, including the installation, maintenance, and operation of stream gages and weather stations;
- Dam, stream channel, and facility maintenance by the District in Arroyo Grande Creek: The
  routine maintenance activities needed to keep the facilities in good repair, such as,
  stabilization of creek banks at pipeline crossings, repair of the water treatment plant outfall
  pipeline, repair of the erosion control facilities on the face of the dam, etc.;
- Lopez Dam and Lake operations: The day to day activities associated with operating a manmade water reservoir, including conducting visual inspections of all parts of the facilities, opening and closing water valves, raising and lowering the lake level, measuring water release rates, etc.;
- Arroyo Grande stream gage removal and replacement and other habitat enhancement actions implemented as part of the HCP: Removal of the existing antiquated Arroyo Grande Stream gage structure and the implementation of a program to identify and carry out habitat enhancement actions; and
- Instream flow releases exceeding flows established by the HCP; The ability to release more water into the creek than mandated by the HCP in order to properly manage lake levels.

#### **Objectives of the HCP**

Objectives of the HCP are to (1) reduce mortality and enhance habitat for steelhead and red-legged frogs within Arroyo Grande Creek between Lopez Dam and Fair Oaks Boulevard; and (2) promote recovery of steelhead and red-legged frogs. The HCP proposes a conservation strategy, which will:

- Minimize and avoid adverse impacts that would jeopardize the species;
- Provide habitat enhancements to compensate for unavoidable losses; and

Implement actions to protect covered species and promote their recovery.

Specific objectives of the HCP are:

- Modify instream flows in Arroyo Grande Creek, using managed releases from Lopez Lake to
   (1) enhance instream habitat for steelhead; (2) reduce or avoid adverse impacts from
   dewatering steelhead habitat; and (3) reduce or avoid adverse impacts of instream flows on
   red-legged frog habitat;
- Implement habitat improvement and actions to reduce or avoid impacts and enhance habitat conditions to benefit steelhead and/or red-legged frogs;
- Avoid, minimize, and mitigate adverse impacts on covered species, from facility operations and maintenance activities under the direct authority of the District;
- Releases from Lopez Lake to Arroyo Grande Creek, varying with inter- and intra-annual hydrologic conditions, to protect and enhance habitat for various life stages of steelhead;
- Provide for improvements in steelhead migration;
- Provide opportunities for habitat enhancement for covered species;
- Provide assurances to the District consistent with the USFWS "No Surprises Rule": and
- Provide incidental take authorization for the District impacts to covered species included as part of the HCP.

#### **Proposed HCP Actions (Project Description)**

To accomplish the goals and objectives outlined above, the HCP evaluated alternative conservation strategies. A proposed (preferred) alternative was selected and is comprised of:

- Releases from Lopez Dam to improve habitat quality and availability for various life stages of steelhead, including:
  - Spawning and egg incubation flows between January 1 April 30: release 6 cubic feet per second (cfs) if December 31 reservoir storage is greater than 30,000 AF. If reservoir storage is less than 30,000 AF, but greater than 25,000 AF, release 3 cfs or the average inflow over the previous 14 days, whichever is less. If reservoir storage is less than 25,000 AF, the Technical Committee would be consulted to establish instream flow releases:
  - Steelhead passage and attraction flows between February 1 through April 30: consecutive five (5) day release of 20 cfs each month if reservoir storage is greater than 30,000 AF. If possible, passage flow releases would coincide with increased stream flow from runoff within the watershed. To the extent that naturally occurring stream flow at Lopez Dam (e.g., reservoir spill) meets the 20 cfs passage criteria, no additional releases would be required from Lopez Lake to meet requirements of an individual passage event. Releases from Lopez Lake may be required to supplement naturally occurring flows, both in magnitude and duration, to achieve the passage criteria:
  - Juvenile steelhead rearing flows between May 1 to June 30 and September 1 to December 31: release 3 cfs if April 30 reservoir storage is greater than 30,000 AF. If

reservoir storage is less than 30,000 AF, but greater than 25,000 AF, release 3 cfs or a flow equal to average inflow over the previous 14 days, whichever is less. If reservoir storage is less than 25,000 AF, the Technical Committee would be consulted to establish instream flow releases;

- Juvenile steelhead rearing flows between July 1 to August 31: release reservoir inflow or 3 cfs, whichever is greater.
- Manage reductions in reservoir releases below 100 cfs in accordance with an established ramping rate schedule;
- Manage increases in reservoir releases, to the extent practical, at a ramping rate not to exceed 10 cfs per hour to protect red-legged frogs;
- Remove the existing Arroyo Grande stream gage, which has been identified as a significant passage impediment, to facilitate steelhead migration;
- Fund the Arroyo Grande HCP Conservation Account with a total contribution over the 20-year duration of the HCP of \$1,000,000. Allocations to the Conservation Account would be \$50,000 per year. The HCP Technical Committee, representing the USFWS, NOAA Fisheries, CDFG, and the District, would recommend habitat improvement projects funded by the Conservation Account. Funding for habitat enhancement actions provided through the HCP Conservation Account may be augmented with grant funds from state, federal, private, or other sources. Non-flow habitat enhancement projects funded through the Conservation Account may include, but would not be limited to:
  - Steelhead spawning gravel augmentation and/or gravel cleaning;
  - Improvements in fish passage at the low-flow road crossing located within the flood control reach and culverts at the Cecchetti Road crossing;
  - o In-channel habitat improvement projects to improve summer rearing habitat and cover for juvenile steelhead, and steelhead spawning areas;
  - Solicit and secure environmental easements and right-of-way agreements from willing private landowners along the Arroyo Grande Creek to improve channel bank stability and reduce erosion, and for riparian vegetation planting;
  - Design and construct in-channel backwater areas and/or off-channel ponds to provide shelter, rearing, and breeding habitat for red-legged frogs.
- Develop and implement Best Management Practices (BMPs) for habitat enhancement project construction, stream maintenance and vegetation control; and
- Develop and implement a public education/awareness program.

Monitoring performance of project elements implemented under the HCP, and overall performance of the HCP in enhancing habitat for steelhead and red-legged frogs, is an integral part of the program. As part of the HCP, the District will commit \$50,000 per year, or equivalent in-kind services, over the 20-year duration of the HCP, for monitoring and performance evaluation in Arroyo Grande Creek. The financial commitment to the monitoring account will support (1) water quality/temperature and hydrologic monitoring in Arroyo Grande Creek; (2) monitoring of species abundance, geographic distribution, habitat use, habitat condition, and sources of mortality to steelhead and red-legged frogs; (3) monitoring of incidental take for covered species; (4) monitoring and performance evaluations for habitat enhancement actions implemented under the HCP; and (5) compilation of monitoring results from other watersheds in the region useful for evaluating the status and trends of covered species. Monitoring performed as part of the HCP will also support an adaptive management decision-making

process and provide scientific information for use by the interagency HCP Technical Committee in identifying priority actions for implementation as part of the HCP, in addition to modifying and refining actions based on the monitoring results and evaluation of performance of the HCP program.

Analysis of the proposed (preferred) alternative showed that the actions identified within the framework of the draft HCP would improve the quality and availability of habitat within Arroyo Grande Creek for steelhead and red-legged frogs. The activities would also reduce incidental take to steelhead and red-legged frogs from operation and maintenance of the Lopez project, and releases to Arroyo Grande Creek. The proposed alternative would, however, contribute to other adverse environmental consequences including reductions in reservoir storage and water surface elevation within Lake Lopez that would (1) impact water supply availability; (2) potentially impact recreation within the lake, including boating, water skiing, and angling; (3) impact historic archeological sites within the lake; (3) potentially impact spawning success and habitat availability for warm water fish species inhabiting the reservoir. Implementation of the HCP would not result in an increase in water supply availability for municipal or other use (i.e., would not contribute to growth inducement within the region), but would reduce reservoir storage and water supply availability in some years. Construction activity associated with fish passage facility improvements (e.g., removal of the existing stream gage) and installation of non-flow habitat enhancement projects would also result in temporary, localized, increases in turbidity and suspended sediment concentrations. The proposed (preferred) alternative would also increase water rates charged by the District to fund activities identified in the HCP.

Habitat enhancement and protective measures identified within the HCP are within the direct control and authority of the District. The effectiveness and biological benefits resulting from these actions, however, may be influenced or modified by non-District actions that affect habitat conditions for steelhead and red-legged frogs within and along the Arroyo Grande Creek corridor. Activities such as riparian water diversions, changes in land use, accelerated channel erosion, limitations and constraints on access by the District for performing non-flow habitat enhancement actions, and other natural and human-induced changes may all affect the biological success of the proposed HCP program, but are outside the control and authority of the District.

The draft HCP concluded that the preferred alternative is feasible and can be implemented by the District. It was further concluded that the preferred alternative would provide environmental benefits, enhanced protection, and improvements in habitat quality and availability within Arroyo Grande Creek for steelhead and red-legged frogs. Covered activities by the District, however, would result in potential incidental take of steelhead and/or red-legged frogs, identified in the HCP and addressed through incidental take authorization by USFWS and NOAA Fisheries in compliance with Sections 9 and 10 of the Endangered Species Act.

In accordance with the guidelines for Habitat Conservation Plans (USFWS and NMFS 1996, and subsequent amendments and revisions), this document has been developed as a joint Environmental Assessment/Initial Study (EA/IS). The joint EA/IS, based on the environmental checklist analysis presented below, provides the environmental documentation necessary for compliance with the California Environmental Quality Act (CEQA), and National Environmental Policy Act (NEPA). The document complies with provisions of the California and Federal Endangered Species Acts and environmental documentation requirements of NEPA and CEQA. In compliance with the requirements of NEPA and CEQA, this document provides a CEQA environmental checklist and lists the NEPA environmental consequences for the proposed project. The environmental checklist discusses land use and planning; population, employment, and housing; geology, soils, and seismicity; hydrology and water quality, including agricultural return flows an storm drain returns; biological resources; cultural and historical resources; traffic and transportation; visual quality and esthetics; air quality; noise and vibration; utilities and infrastructure; public services; energy; hazardous materials; recreation; socioeconomic effects; and mandatory findings of significance. The

preferred alternative in the HCP is consistent with flood plains and sites in the National Trails and National Inventory of Rivers (Presidential directive, August 2, 1979), the Advisory Council on Historic Preservation (36 CFR800), National Marine Fisheries Service Habitat Conservation Policies, the Environmental and Health Impact on Low-Income and Minority Populations, the American Indian Religious Freedom Act, and the California and Federal Endangered Species Acts. The proposed project would have no adverse effects under National Marine Sanctuaries or Coastal Zone Management Plans. The environmental analysis addresses Indian Trust Assets, Environmental Justice, and socioeconomic impact of the proposed project. The District is the State Lead Agency for CEQA compliance. The U.S. Fish and Wildlife Service and NOAA Fisheries are the Federal Co-Lead Agencies for NEPA compliance.

#### **Duration of the HCP**

The proposed duration of the HCP and the associated incidental take permit is 20 years from HCP approval. The anticipated HCP duration is from 2005 through 2025 depending on HCP approvals. The actual initiation of the HCP will be based on final approvals of the plan and authorization of the incidental take permit.

#### **EXISTING SETTING** B.

PLANNING AREA: Huasna/Lopez and San Luis Bay (Inland)

LAND USE CATEGORIES: Agriculture; Recreation, Residential Multi-family; Industrial, Public

Facilities

**COMBINING DESIGNATIONS:** Sensitive Resource Area (Lopez Lake), Geologic Study Area,

> Flood Hazard, Airport Review, Local Coastal Plan,

Environmentally Sensitive Habitat Area (Wetlands),

**EXISTING USES:** Cultivated fields and open farmland are on either side of Arroyo Grande Creek

> from Lopez Dam to Huasna Road. Lopez Road comes close to the creek at Biddle Park, the Filtration Plant and the point where Lopez Road becomes Huasna Road. From Huasna Road to Strother Park in the City of Arroyo Grande, Arroyo Grande Creek continues through cultivated fields and enters developed residential neighborhoods as it nears Strother Park. Downstream of Strother Park, Arroyo Grande Creek travels through residential neighborhoods and the downtown business section of Arroyo Grande. At the intersection of Highway 101 and Arroyo Grande Creek, the creek passes through cultivated fields and residential neighborhoods until it reaches a channelized section (bounded by levees) beginning about 2.6 miles from the ocean. Except for the final 2 miles through Pismo Dunes State Preserve, the channelized portion of the creek passes through agriculture land and varies in width from 50-80 feet,

with levees approximately 10-12 feet high.

TOPOGRAPHY: Terrain near Arroyo Grande Creek varies from hilly to level, ranging in elevation

from 522.6 feet (1986 datum) at Lopez Dam to sea level where the creek enters

the ocean at Pismo Dunes State Preserve.

VEGETATION: Riparian woodland corridors dominated by willows and freshwater marsh. PARCEL SIZE: N/A

#### SURROUNDING LAND USE CATEGORIES AND USES:

North side of creek, within the City of Arroyo	East (East of the City of Arroyo Grande, both
Grande: Fully urbanized commercial and	north and south of the creek): Agriculture/Rural
residential development	Lands – Scattered Residences, Undeveloped
South side of creek within the City of Arroyo Grande: Fully urbanized commercial and residential development	

#### C. ENVIRONMENTAL ANALYSIS

During the Initial Study process, several issues were identified as having potentially significant environmental effects (see following Initial Study). Those potentially significant items associated with the proposed uses can be minimized to less than significant levels.

#### Purpose and Need

Operations of Lopez Lake and resulting changes in instream flows downstream in Arroyo Grande Creek may result in direct losses of juvenile or adult steelhead from stranding or dewatering redds (incubating steelhead eggs) by flow reductions, and may also affect availability and quality of instream habitat. In addition, facilities owned or managed by the District, such as the Arroyo Grande stream gage, are impediments to steelhead migration.

Lopez Dam was completed in May 1968. Historical flow records from the Arroyo Grande gage for 1940 through 1996 show that, before completion of Lopez Dam (1940-1967), stream flow would sometimes cease. After completion of Lopez Dam (1969-1996), stream flow was generally maintained above 1 cubic foot per second (cfs).

Stream flow at Arroyo Grande is reduced by reservoir operation and diversion in winter and spring, but augmented by releases from reservoir storage in summer. The flow alteration is most prominent in dry years. During dry years, stream flow at Arroyo Grande would diminish to near zero between June and August if Lopez Dam had not been constructed. With the Lopez Project in place, flow augmentation by releases from reservoir storage allows summer flow to be maintained at a higher and more stable rate than if the dam was not present. On average, total flow augmentation is about 500 acre-feet in a below average year and about 800 acre-feet in a dry year.

Reservoir operations affect spawning gravel recruitment to the lower reaches of Arroyo Grande Creek, and flow regulation affect channel conditions and geomorphic processes influencing habitat diversity and characteristics including sediment deposition and erosion, extent of pools and riffles, and other instream habitat features. Changes in instream flows and other operations and maintenance practices may also affect availability and quality of habitat for California red-legged frogs. Red-legged frogs have been observed within Arroyo Grande Creek downstream of Lopez Lake by Alley (1996) within the vicinity of the gravel pit pool, the spillway pool, and downstream of the Ceccheti Road crossing. Essex Environmental conducted surveys in the vicinity of Rodriguez Bridge during January 1998 where a red-legged frog was observed. SAIC conducted surveys in 1999, as part of the Lopez Dam seismic remediation program, in the area downstream of the reservoir, including the spillway pool, outlet works pool and channel, and the abandoned trout farm ponds, however, no red-legged

frogs were observed during these surveys. SAIC reported observing two red-legged frogs in October 2000 within the Arroyo Grande Creek channel immediately downstream of the Dam outlet structure while conducting snorkel surveys for juvenile steelhead trout.

Fishery monitoring has shown that adult and juvenile steelhead inhabit the creek. Juvenile steelhead have been observed and/or collected within Arroyo Grande Creek during fishery surveys conducted by Alley (1997), CDFG (2000), and Hanson Environmental, Inc. (unpublished data). Adult steelhead are also known to have occurred within Arroyo Grande Creek where they were vulnerable to stranding as a result of fluctuations in instream flow levels.

To comply with the Endangered Species Act, and provide incidental take authorization for protected species for impacts resulting from District operations and maintenance activities affecting Arroyo Grande Creek, there is a need for additional protection of steelhead and California red-legged frogs and incidental take authorization for covered activities. The purpose of the HCP is to authorize the District for incidental take from current and anticipated operations of the Lopez project, while providing protection for steelhead and California red-legged frogs.

#### **Environmental Setting, Impacts, and Mitigation**

This section presents information on the environmental setting, impacts, and mitigation for the proposed Arroyo Grande Creek Habitat Conservation Plan (HCP). The section has been formatted to be consistent with the CEQA environmental checklist, developed by the Governor's Office of Planning and Research. The section has also been formatted to include information on the affected environment and environmental consequences of the proposed project to be consistent with provisions of NEPA. The topics and issues discussed in this section include:

- 1. Aesthetics
- 2. Agricultural Resources and Land Use
- 3. Air Quality
- 4. Biological Resources
- 5. Cultural Resources
- 6. Geology and Soils
- 7. Hazards and Hazardous Materials
- 8. Noise
- 9. Population/Housing
- 10. Public Service/Utilities
- 11. Recreation
- 12. Transportation/Circulation
- 13. Wastewater/Water Quality
- 14. Water

#### 15. Land Use

#### 16. Mandatory Findings of Significance

This section has been organized to present the findings of the environmental checklist, followed by a discussion of the affected environment (setting), criteria for determining impact significance, a discussion of the environmental consequences, and the responses for each element of the environmental checklist as it relates to the proposed project. Mitigation measures are identified where appropriate. The section includes a discussion of the no-project alternative.

# COUNTY OF SAN LUIS OBISPO INITIAL STUDY CHECKLIST

1.	AESTHETICS - Will the project:	Potentially Significant	Impact can & will be mitigated	Insignificant Impact	Not Applicable
a)	Create an aesthetically incompatible site open to public view?			X	
b)	Introduce a use within a scenic view open to public view?			X	
c)	Change the visual character of an area?			X	
d)	Create glare or night lighting which may affect surrounding areas?				X
e)	Impact unique geological or physical features?			X	

## Setting

The visual landscape in the vicinity of the Arroyo Grande Creek is composed primarily of row crops, permanent crops, riparian vegetation along the stream corridor, residential and urban structures, and a leveed flood control reach bordered on the downstream portion by sand dunes and beach. With the exception of the levees, the land immediately adjacent to the stream corridor is generally flat. The stream channel is incised over much of the area and not visible from the majority of primary roads or residences. The HCP habitat enhancement projects would generally not be visible to the public from local roads or residences. The Arroyo Grande stream gage, which is proposed to be removed as part of the HCP project, is visible only by accessing the incised steam channel immediately adjacent to the gage. The modified stream flow would result in small increases in flows at some times compared to baseline conditions but would not contribute to a visual impact but rather they would benefit the aesthetic qualities of the creek.

#### **Impact**

**Criteria for Determining Impact Significance.** According to the State CEQA Guidelines, visual resource impacts are considered significant if a project has a "substantial demonstrable negative aesthetic effect". Based on professional standards and practices, a project will normally be considered to have a significant impact if it would:

- Conflict with adopted visual resource policies;
- Substantially reduce the vividness, intactness, or unity of high-quality views; or
- Introduce a substantial source of light and glare into the view shed.

# **Discussion of Environmental Consequences**

- The HCP project would not conflict with known protection requirements or design criteria of federal, state and local agencies for scenic resources along the creek corridor.
- The visual effect of the habitat enhancement projects and removal of the stream gage would be consistent with the natural riparian vegetation and character of the stream channel. These habitat features would generally not be visible to the general public on local access roads or residences. The changes in stream flow would contribute positively to aesthetic conditions within the creek. Impacts are considered less than significant.
- The habitat enhancement projects would be similar to the existing habitat features within and along the creek.
- The potential increase in riparian vegetation growing along the creek channel would create additional shadows. The increase in riparian vegetation and cover would benefit fish and wildlife inhabiting the creek corridor and would be consistent with local habitat conditions. This impact is considered less than significant.

# Mitigation/Conclusion

No mitigation measures are required.

# **No-Project Alternative**

Because visual impacts were judged less than significant with the proposed project, visual impacts of the No-Project Alternative would be the same as the proposed project. The proposed project would be expected to benefit aesthetics along the creek compared to the No-Project Alternative.

2.	AGRICULTURAL RESOURCES AND LAND USE- Will the project:	Potentially Significant	Impact can & will be mitigated	Insignificant Impact	Not Applicable
a)	Convert prime agricultural land to non-agricultural use?				X
b)	Impair agricultural use of other property or result in conversion to other uses?				X
c)	Conflict with existing zoning or Williamson Act program?				X
d)	Conflict with adopted land use plans or policies?				X

# Setting

With the exception of the City of Arroyo Grande, the southern fringe of the community of Oceano, and

the Lopez, Biddle Park, and Oceano Dunes recreational areas, land use in the project area is predominantly agricultural or undeveloped. Row crops, orchards, and vineyards dominate the agricultural landscape. Scattered rural homes, many associated with agricultural development, are located adjacent to the creek corridor.

#### **Impact**

**Criteria for Determining Impact Significance.** Agricultural impacts were considered potentially significant if the proposed project would result in the loss of substantial areas of agricultural land, result in the conversion of substantial areas of agricultural land to non-agricultural uses, or would substantially impede the use of agricultural land for production agricultural uses

# **Discussion of Environmental Consequences**

- Implementation of the HCP actions would not reduce the amount of water available for downstream agricultural users because the proposed release schedule for fisheries is not exclusive of the current release schedule needed to maintain downstream agricultural aquifers. That is, both release schedules vary by seasons; in order to comply with both schedules water would be released at the highest rate of the two requirements at any particular time.
- The project would not require cancellation of Williamson Act Agricultural contracts because it would not require the conversion of agricultural land to other uses.
- Implementation of the increased flows required to "flush" sediments out of the streambed (partly simulating natural high flows) could result in instances of bank erosion and loss of adjacent agricultural land. Although the majority of the creek in agricultural areas is bounded by a well-developed riparian corridor that should serve to stabilize the creek banks, some loss of adjacent uplands could occur through the life span of the proposed project.

## Mitigation/Conclusion

The HCP includes an extensive annual monitoring program along with a habitat enhancement program. The habitat enhancement program, to be administered by a technical advisory committee, includes, among other activities, the protection and improvement of riparian areas along the stream corridor. These two elements of the project will ensure that eroding bank areas are identified quickly, and that bank stabilization measures are both funded and applied. Therefore, any bank erosion that threatens agricultural uses will be repaired, limiting the effects on agriculture to a less than significant level.

#### **No-Project Alternative**

Current operations of the Lopez Project do not result in substantial impacts to agriculture. Therefore, impacts of the No-Project Alternative would be less than significant.

3.	AIR QUALITY - Will the project:	Potentially Significant	Impact can & will be mitigated	Insignificant Impact	Not Applicable
a)	Violate any state or federal ambient air quality standard, or exceed air quality emission thresholds as established by County Air Pollution Control District?			X	
b)	Expose any sensitive receptor to substantial air pollutant concentrations?			X	
c)	Create or subject individuals to objectionable odors?		X		
d)	Be inconsistent with the District's Clean Air Plan?			X	

# Setting

Air Quality Pollutants and Existing Air Quality Conditions: The pollutants of greatest concern in the project area are ozone, including oxides of nitrogen ( $NO_x$ ), inhalable particulate matter (PM10), and potentially, naturally occurring asbestos. Ozone is not emitted directly into the air, but instead is formed by photochemical reactions in the atmosphere. Ozone precursors, reactive organic gases (ROG) and oxides of nitrogen ( $NO_x$ ) react in the atmosphere in the presence of sunlight to form ozone. Because photochemical reaction rates depend on the intensity of ultraviolet light and air temperature, ozone is primarily a summer air pollution problem. PM10 emissions are generated by a variety of sources, including agricultural activities, construction, and traffic. Naturally-occurring asbestos has been identified by the state Air Resources Board as a toxic air contaminant. Serpentine and ultramafic rocks are very common in the state and may contain naturally occurring asbestos. Although the project is not within this type of geologic formation, sediments forming the bed and banks of Arroyo Grande Creek may have formed from the erosion of serpentine rocks located in the upper watershed. Carbon monoxide concentrations are generally elevated near heavily traveled intersections. Because the habitat enhancement activities would primarily occur in rural agricultural areas and areas having light traffic loads, carbon monoxide is not a concern.

*Air Quality Conformity:* The EPA has promulgated a rule requiring that all federal actions in federally designated non-attainment areas comply with applicable state implementation plans (SIPs) (40 Code of Federal Regulations [CFR] Parts 6, 51, and 93). However, because San Luis Obispo County is not a federal attainment area, this rule would not apply to the project.

# **Impact**

**Criteria for Determining Impact Significance.** The following criteria, used to determine the level of significance of air quality impacts, were developed based on State CEQA Guidelines. The project would result in a significant impact if it would:

Violate any ambient air quality standard;

- Contribute substantially to an existing or projected air quality violation;
- Expose sensitive receptors to substantial pollutant concentrations;
- Result in substantial air emissions or deterioration of air quality
- Create objectionable odors; or

# **Discussion of Environmental Consequences**

- Implementation of the project would result in short-term emissions due to habitat enhancement construction activities such as removal of the Arroyo Grande stream gage. These emissions would result from small scale, localized grading and earthmoving, as well as from equipment exhaust. The construction emissions of greatest concern are PM10, ROG, and NO<sub>x</sub>. This impact is considered less-than-significant because the standard design specifications for County construction projects require using best management practices for air quality, including dust suppression, use of well maintained equipment, and limiting disturbed areas as part of the project construction activities.
- Construction activity under the HCP would not be expected to result in violation of any ordinance or policies regarding local air quality.
- As described above, the project would not result in emissions exceeding any of the established parameters for ROG, NO<sub>x</sub>, or carbon monoxide.
- The project would not generate any toxic air contaminant emissions.
- The project would not require any removal or demolition of building components other than removal of the Arroyo Grande stream gage, or the excavation of serpentine rock. Asbestos, if present in stream sediments, would be present in small amounts and controlled through standard dust-suppression techniques. If serpentine rock were encountered during enhancement activities the State Air Resources Board Air Toxics Control Measure (ATCM) for Construction, Grading, Quarrying, and Surface Mining Operations would be applied. The ACTM requires a geologic investigation to determine the presence of naturally-occurring asbestos. If naturally occurring asbestos is found at the site, the project must comply with all requirements outlined in the Asbestos ATCM before earth moving begins. These requirements may include, but are not limited to, 1) preparation of an "Asbestos Dust Mitigation Plan", which must be approved by APCD before grading begins; 2) an "Asbestos Health and Safety Program", as determined necessary by APCD.
- The habitat enhancement projects would be located along the Arroyo Grande Creek corridor primarily in rural areas characterized by riparian vegetation, permanent orchards, and row crops. Some habitat enhancement may also occur within the creek passing through the City of Arroyo Grande. As part of developing proposed habitat enhancement projects state and federal permits and approvals would be required that will address issues such as air and water quality, potential disturbance of existing substrate, and risk of contamination. The HCP specifies that projects that would result in unacceptable adverse impacts would not be approved as part of the HCP activities. That is, it is intended that the federal permits for implementation of the HCP would not include authorization to conduct enhancement activities that would otherwise result in environmental impacts that would be considered significant by either CEQA (California Environmental Quality Act) or NEPA 9national Environmental Policy Act). Such projects, if deemed necessary, would require separate permitting and additional

CEQA and NEPA review Therefore, it is not expected that the project would result in the removal or movement of any contaminated soil.

- The proposed habitat enhancement project construction activity and removal of the stream gage would result in temporary short-term concentrations of vehicles and construction equipment at specific project sites. The number of vehicles involved in habitat projects is small and would only occur in the area during construction activity. These activities would not result in significant congestion or the concentration of vehicles in an area on a long-term basis. This small number of trips would not result in violations of the carbon monoxide standard.
- The HCP habitat enhancement projects are not expected to produce any odor or other air quality problems that would create a public nuisance. The mitigation measure identified below would reduce the potential air quality impacts that may result from wind blown dust resulting from habitat construction or hazardous material spills to less that significant levels.

# Mitigation/Conclusion

**Mitigation Measure AQ-1**. The District and their contractors will construct habitat enhancement projects using best management practices, including dust suppression and emergency response plans in the event of a chemical spill to avoid and minimize adverse impacts on air quality. (Emergency Response Plans are required when the activity involves the use of hazardous materials)

**Responsible Party:** The District will be responsible for overseeing that best management practices are employed during construction of HCP habitat enhancement projects and removal of the Arroyo Grande stream gage.

**Timing:** The best management practices plan will be prepared in advance of on-site construction activity, will be specified in contractor bid documents and contracts, and will be in effect throughout the period of construction of each HCP project.

**Monitoring Program:** Visual inspections will periodically be made by District staff to insure implementation of the best management practices.

**Standards for Success:** Wind-blown dust, odors, and emissions originating at the HCP habitat enhancement project site will be minimal and not result in a nuisance or potential health risk in the area.

#### **No-Project Alternative**

Implementation of the No-Project Alternative would avoid air quality impacts associated with short-term construction activity of the proposed HCP habitat enhancement projects and removal of the Arroyo Grande stream gage, but would not achieve the project objectives.

4.	BIOLOGICAL RESOURCES - Will the project:	Potentially Significant	Impact can & will be mitigated	Insignificant Impact	Not Applicable
a)	Result in a loss of unique or special status species or their habitats?			X	
b)	Reduce the extent, diversity or quality of native or other important vegetation?		X		
c)	Impact wetland or riparian habitat?		X		
d)	Introduce barriers to movement of resident or migratory fish or wildlife species, or factors which could hinder the normal activities of wildlife?		X		

# Setting

The affected environment within and adjacent to Arroyo Grande Creek provides habitat for various plant, wildlife, and fish species. Biological resources within the HCP area are discussed in Sections 3.6 through 3.9 of the draft HCP. The following sections briefly describe biological resources in the area.

## Special-Status Plants

Searches of CNDDB (1999) and CNPS rare plant database (Skinner and Pavlik 1994; electronic update 1999) identified numerous rare plant species with potential to occur in the vicinity of Arroyo Grande Creek. This is due to the many specialized habitats in the region, most of which are associated with unique soils or geologic formations. In addition, many of the rare plants have very limited ranges, often restricted to San Luis Obispo County or even the ten-mile radius around Arroyo Grande Creek. Again, this is due to the restricted extent of the unique soils and geologic formations supporting the rare plants.

The open dunes and dune scrub habitats (active coastal dunes - ACD), central fore dunes (CFD), and central dune scrub (CDS)) along the immediate coast provide potential habitat for several rare plants including surf thistle, branching beach aster, dune larkspur, beach spectaclepod, Blochman's leafy daisy, Nipomo Mesa lupine, crisp monardella, San Luis Obispo monardella, and black-flowered figwort. These species have potential to occur in the dune complexes and dune scrub habitat in the westernmost portion of the study area. During the reconnaissance field survey, crisp monardella was observed on a dune ridge in the study area approximately 500 feet south of Arroyo Grande Creek and approximately 0.75 miles inland from the coast.

In some back dune areas, there are dune lakes (also called dune slack ponds). These unique and rare wetland habitats provide potential habitat for several rare plants including marsh sandwort, La Grasiosa thistle, and Gambel's watercress. Most recorded occurrences for these species in the region are around the dune lakes a few miles south of Arroyo Grande Creek such as Jack Lake, Lettuce Lake, Oso Flaco Lake, Black Lake, and others. The dune ponds and lakes immediately north

and south of Arroyo Grande Creek appear to be artificially created or enhanced by levees, but provide low to moderate potential habitat for these rare plants. Within the study corridor, a recorded population of La Grasiosa thistle is along the eastern shore of the Oceano Lagoon.

Inland from the coast, are ancient dune formations, old sand hills, and consolidated sandstone and shale outcrops providing potential habitat for several rare plants including Santa Margarita manzanita, sand mesa manzanita, Well's manzanita, Pismo clarkia, Indian Knob mountain balm, mesa horkelia, Kellogg's horkelia, and San Luis Obispo County Iupine. These unique soil types and rock outcrops extend from near the coast to beyond Lopez Lake. Sand mesa manzanita, Well's manzanita, Pismo clarkia, and Kellogg's horkelia occur near the coast around Arroyo Grande. Indian Knob mountain balm, Mesa horkelia and San Luis Obispo County Iupine occur farther inland. Santa Margarita manzanita, associated with shale outcrops, has CNDDB occurrences near the coast and farther inland just east of Lopez Lake. Of these species, Well's manzanita and Pismo clarkia have recorded CNDDB occurrences in or adjacent to the study corridor and numerous additional occurrences north and south of the study corridor. Potential habitat in the study area for all the species listed above occurs on hillsides bordering the Arroyo Grande Creek Valley where sandstone outcrops and sandy soils exist. These species would not occur on the 100-year floodplain terraces bordering Arroyo Grande Creek since these are alluvial soils deposited from upstream rather than sandy soils deposited along the coast and uplifted through time.

Scattered serpentine outcrops and areas with serpentine-derived or heavy clay soils near Arroyo Grande Creek provide potential habitat for several rare plants including San Luis mariposa lily, Brewer's spine flower, Chorro Creek bog thistle, San Luis Obispo dudleya, Blochman's dudleya, Jones' layia, and adobe sanicle. Only San Luis mariposa lily and Brewer's spine flower have CNDDB occurrence records in the vicinity, both concentrated north of the project area. Potential habitat for these species in the study area occurs on hillsides bordering Arroyo Grande Creek Valley where serpentine outcrops exist. These species would not occur on the 100-year floodplain terraces bordering Arroyo Grande Creek since these are non-serpentine alluvial soils.

The non-native annual grasslands provide potential habitat for one rare plant species, Obispo Indian paintbrush. This species is restricted to San Luis Obispo County between Arroyo Grande and San Luis Obispo across an elevation range of 30 to 1,200 feet. There are no CNDDB occurrence records for this species but the annual grassland habitats on hillsides in the project vicinity, especially those north of Arroyo Grande Creek, provide potential habitat for this species.

#### Wildlife

Lopez Lake and Arroyo Grande Creek support a diverse assemblage of wildlife species (SAIC 2000). Wildlife species in the area, particularly in the less developed upper watershed, include mule deer, coyote, gray fox, striped skunk, raccoon, and bobcat, cottontail rabbit, dusky-footed wood rat, deer mouse, and California pocket mouse. Other species in upland areas near Lopez Lake include California quail, California towhee, California thrasher, and wren tit, western toad, coastal western whiptail, California horned lizard, and California legless lizard. Oak woodlands in the area provide habitat for salamanders, Pacific tree frogs, acorn woodpecker, western scrub jay, house wren, redtailed hawk, red-shouldered hawk, Cooper's hawk, and American kestrel. Pocket gophers and ground squirrels are common in surrounding grasslands.

Lopez Lake provides habitat for wintering water birds such as the common loon, eared grebe, Western grebe, double-crested cormorant, mallard, gadwall, pied-billed grebe, American coot, greenwinged teal, bufflehead, ruddy duck, great blue heron, green heron, black-crowned night heron, snowy egret, and great egret (SAIC 2000). Several of these species breed on the lake as well,

including pied-billed grebes, American coot, mallards, and ruddy ducks. The osprey and bald eagle are also regular winter visitors to the lake but their numbers are low.

Riparian woodlands and other habitats along Arroyo Grande Creek downstream of Lopez Dam provide habitat for many of the same species observed in the upland habitat including mule deer, coyote, bobcat, cottontail rabbit, raccoon, gray squirrel, deer mouse, muskrat and California pocket mouse. Arroyo Grande Creek, particularly the reach from Biddle Park upstream to Lopez Dam, supports a population of beaver. The Arroyo Grande Creek corridor also provides habitat for a variety of songbirds and raptors. Further downstream near the lagoon, wading birds (e.g., herons and egrets), shorebirds (black-necked stilts and American avocets), and gulls have been observed. Reptiles and amphibians in the Arroyo Grande Creek corridor include the Southwestern pond turtle, gopher snake, western terrestrial garter snake, Pacific tree frog, western toad, California red-legged frog and bullfrogs.

A search of the California Natural Diversity Database within a five and 10-mile radius of Arroyo Grande Creek showed the presence of a variety of sensitive plant and wildlife species within the area. Both the California red-legged frog, listed for protection under the Federal Endangered Species Act as a threatened species, and steelhead trout, listed for protection as a threatened species under the Federal Endangered Species Act, were identified in the database search and have been documented within Arroyo Grande Creek. Surveys of Arroyo Grande Creek in 1996 documented California red-legged frogs near Lopez Dam and at Cecchetti Road (Alley 1996).

#### Fish

A variety of resident fish species inhabit Lopez Lake and Arroyo Grande Creek, in addition to migratory steelhead, which spawn and rear within the creek downstream of Lopez Dam. Lopez Lake provides habitat for channel and white catfish, brown bullhead, smallmouth and largemouth bass, black crappie, bluegill, red ear and green sunfish. CDFG stocks Lopez Lake each winter with catchable trout from the CDFG Fillmore Hatchery, and the reservoir supports an active recreational fishery.

Fishery studies conducted within Arroyo Grande Creek downstream of Lopez Dam include electro-fishing surveys by Alley (1997), and the California Department of Fish and Game (2000). These electro fishing surveys showed that steelhead, speckled dace, prickly sculpin, stickleback, California roach, brown bullhead, largemouth bass, and bluegill inhabit Arroyo Grande Creek. Additional fishery surveys, using direct observation by snorkeling, were conducted during the fall 2000 as part of the Lopez Dam Seismic Remediation Project (SAIC 2000). The snorkeling surveys (SAIC 2000) showed that both young-of-the-year and yearling steelhead were inhabiting the creek, although the estimated density varied substantially among reaches and habitat units surveyed. Steelhead densities observed during the snorkel surveys were substantially greater in several habitats surveyed between the gravel pit pool and dam, than further downstream within Arroyo Grande Creek.

Electro fishing surveys within the creek found young-of-the-year (less than 75 mm) and older (greater than 75 mm) steelhead. The presence of young-of-the-year steelhead demonstrates that successful spawning and reproduction has occurred within the creek in recent years. Adult steelhead have also been observed within Arroyo Grande Creek, and have been caught within the creek in recent years by recreational anglers. CDFG recovered two steelhead in Arroyo Grande Creek in early 1999 when portions of the stream were dewatered for the Lopez Dam earthquake stabilization project. The intensive electro fishing survey in September 1996 by Alley (1997) provided information on juvenile steelhead densities within various reaches of the creek. The density of steelhead smolts (greater than 75 mm), during the September 1996 surveys, ranged from 0 to 8.3 steelhead per 100 feet of creek.

Based upon observations of steelhead densities in other creek systems (e.g., Pajaro, Soquel, and San Lorenzo creeks and smaller coastal streams in Santa Cruz County), Smith (1982) as reported by Alley (1997) identified criteria for classifying steelhead smolt densities. Based on these criteria and the smolt-sized steelhead densities observed during September 1996, steelhead abundance for fish less than 75 mm within Arroyo Grande Creek ranges from very poor to good. Densities of yearling size juvenile steelhead (> 75 mm) ranged from very poor to fair.

These electro fishing surveys are consistent with habitat quality ratings and with the observation that quality and availability of suitable habitat for steelhead spawning and juvenile rearing limit abundance of steelhead within Arroyo Grande Creek. These observations are also consistent with the finding that adult steelhead migrate into Arroyo Grande Creek and successfully spawn, although hatching success and juvenile survival of steelhead have not been determined for the creek.

Tidewater goby, an endangered species under the Federal Endangered Species Act, occur in a number of lagoons along the Central California coast. Tidewater goby were not identified in the California Natural Diversity Database within Arroyo Grande Creek. Tidewater goby have been collected in Pismo Creek and in the past from San Luis Obispo Creek. Tidewater goby were not collected from Arroyo Grande Creek in September 1996 by Alley (1997).

#### **Impact**

**Criteria for Determining Impact Significance.** Impacts on vegetation, wildlife, and fishery resources are considered significant if they would result in the following:

# Vegetation and Wildlife

- Direct mortality or the permanent loss of existing or potential habitat for species which are federally or State listed, or proposed for listing, as threatened or endangered;
- Loss or disturbance of substantial portions of local populations of candidate species or Species of Special Concern;
- Adverse effects on a substantial portion of a vegetation type (including sensitive natural communities) in a local region;
- Temporary loss of habitat that may result in increased mortality or lower reproductive success of special-status wildlife species; or
- Avoidance by wildlife of biologically important habitats for substantial periods with risk of increased mortality or lowered reproductive success.

#### Fish

- Directly or indirectly reduce the growth, survival, or reproductive success of individuals of species listed, or proposed for listing, as threatened or endangered under the State or federal Endangered Species Acts:
- Directly or indirectly reduce the growth, survival, or reproductive success of substantial portions of candidate species populations, Species of Special Concern, or regionally important commercial or game species; or

• Substantially reduce the quality and quantity of important habitat for fish species or their prey.

# **Discussion of Environmental Consequences**

Potential impacts associated with construction of habitat enhancement projects, removal of the Arroyo Grande stream gage, and modifications to instream flows and reservoir operations on plants, wildlife, and fish have been evaluated. The evaluation was based on consideration of (1) construction activities associated with localized habitat enhancement and stream gage removal, (2) habitat conditions currently existing within and adjacent to Arroyo Grande Creek, (3) known or presumed occurrence of plant, wildlife, and fish species in the area, and (4) long-term biological benefits expected to result from the physical and operational modifications that would affect habitat quality and availability for steelhead, red- legged frogs, and other wildlife inhabiting the creek corridor. In preparing the Environmental Assessment/Initial Study, background information on special-status species was obtained from a search of the CDFG's Natural Diversity Data Base in combination with the USFWS and California Native Plant Society's Inventory. A list of State- and federally-protected species and special-status species known or expected to occur in the area adjacent to Arroyo Grande Creek was compiled and reviewed in addition to conducting the field surveys. Habitat requirements and the closest known locations of special-status plant and animal species were also reviewed based on available information from the scientific literature, database searches, and field surveys.

Information used in developing this Environmental Assessment/Initial Study includes basic habitat characteristics within the creek corridor. Additional information, complementing the data base searches, was obtained during site visits and field surveys of the instream habitat for steelhead and vegetation and wildlife surveys along the creek corridor and areas surrounding Lopez Lake. These surveys included consideration of plant and wildlife species, and their potential occurrence based on habitat conditions in the area. Fishery studies have also been conducted as part of the HCP preparation and previously by Alley (1997) and CDFG (2000), which provide a basis for evaluating adverse impacts and environmental benefits of the proposed HCP actions on fishery resources.

#### Vegetation and Wildlife

The proposed project would comply with environmental laws and State and federal permit requirements. As part of this Environmental Assessment/Initial Study potential impacts on plant, wildlife, and fishery populations were evaluated as a result of both short-term habitat enhancement construction activities and long-term operation of the reservoir and downstream releases. The assessment concluded that the proposed project would not result in significant adverse impacts to threatened, endangered, or candidate species of plants and wildlife. The assessment concluded that short-term, localized increases in turbidity and suspended sediment concentrations within Arroyo Grande Creek would occur during site preparation and installation of habitat enhancement projects and removal of the existing Arroyo Grande stream gage. The assessment concluded that the overall biological benefits resulting from habitat improvement, specifically for steelhead and red-legged frog, but benefiting a variety of wildlife and aquatic species, would mitigate for any short-term impacts attributable to localized habitat construction activity. The USFWS will be asked to concur that the proposed actions are not likely to adversely affect the federally listed species identified in the project area. NOAA Fisheries will also be asked to concur that short-term construction-related impacts to listed steelhead would be more than offset by the longterm benefits to fish. Permit conditions would be issued by both state and federal resource agencies, outlining the terms and conditions for construction activity. The District or their contractor would be required to comply with all permit conditions and

applicable laws and regulations. As a result of the small area affected by construction, the avoidance and minimization efforts to reduce habitat impacts, revegetation, and compliance with existing permits, laws, and regulations, the proposed HCP project would not have any significant long-term effects on vegetation or wildlife.

- The proposed project would not directly harm sensitive species or cause a significant loss of available habitat. Mitigation measures, described below, have been incorporated into the proposed project to reduce and avoid significant adverse impacts to vegetation and wildlife habitat, and to mitigate unavoidable losses to less-than-significant levels.
- Interference with the movement of resident or migratory species, resulting from the proposed project, is considered to be less-than-significant. The proposed habitat enhancement projects would not permanently disrupt or impact migration of fish or wildlife. Habitat enhancement projects implemented under the HCP would be designed to benefit wildlife and fish inhabiting the Arroyo Grande Creek corridor. Removal of the Arroyo Grande stream gage is specifically intended to improve migration and movement of adult and juvenile steelhead. Impacts to the movement and migration by wildlife are expected to be less than significant.
- The project would not cause any fish or wildlife population to drop below self-sustaining levels. Mitigation measures have been included in the project to avoid and minimize impacts to vegetation and wildlife. Much of the habitat area affected by the project is already disturbed, and not considered to be unique. The purpose of the project is to benefit steelhead and red-legged frogs through habitat enhancement, habitat management, creation, and maintenance including removal of a significant impediment to steelhead migration within the creek and providing instream flow to support various life stages of steelhead and red-legged frogs. The HCP actions also include the construction and management of additional wetland habitat to benefit red-legged frogs. As a result, it is concluded that the project would have no impact on the ability of any species to support self-sustaining populations.
- Actions implemented as part of the proposed HCP are intended to benefit fish and wildlife. The potential loss of riparian lands, wetlands or marshes as a result of these actions is considered to be less than significant based on the mitigation actions included as part of project planning to identify and avoid impacts to sensitive species and their habitat. Depending on the location and design of habitat enhancement actions localized disturbance to existing vegetation would occur. Development of proposed habitat enhancement projects would include review by resource agencies participating in the HCP Technical Committee and identification of project design and construction methods to minimize or avoid impacts to sensitive habitat. Habitat enhancement for red-legged frogs would include the expansion and improved management of wetland habitat Impacts to riparian vegetation that provides fishery habitat adjacent to the creek. benefits along Arroyo Grande Creek will be avoided and minimized through project siting and design in combination with mitigation of unavoidable losses through revegetation if needed. As a result of these measures, impacts of the proposed project on existing habitat are expected to be reduced to less than significant.
- The proposed project would not result in the loss of any "specimen tree" or tree with historic value. To the extent possible, the location and alignment of specific habitat enhancement projects for either steelhead or red-legged frogs would be selected to avoid and minimize impacts on mature trees.

#### Fish

- Resident fish species, in addition to migratory steelhead, inhabit Arroyo Grande Creek. These species would be susceptible to short-term, localized exposure to increased turbidity and suspended sediment concentrations resulting from site preparation and construction of habitat enhancement projects and the removal of the Arroyo Grande stream gage. These adverse effects would be temporary and localized to the immediate area where habitat enhancement occurs. Project siting, design, and construction methods would be used to avoid and minimize adverse impacts to sensitive species and their habitat. These potential impacts were considered less-than-significant. The USFWS will be asked to concur that the proposed action is not likely to adversely affect the federally listed species identified in the project area. NOAA Fisheries will be asked to concur that short-term construction related impacts to steelhead would be more than offset by the long-term benefits to the fish. There will be no long-term adverse affects on federally listed, proposed, or candidate fish species, or species of special concern. Long-term effects of the actions undertaken as part of the HCP are intended to protect and promote the recovery of Central Coast steelhead. Due to the long-term protection of steelhead and resident fish species inhabiting Arroyo Grande Creek expected to result from actions implemented as part of the proposed HCP, no mitigation is necessary for the short-term localized impacts associated with habitat enhancement projects or removal of the Arroyo Grande stream gage other than compliance with the terms and conditions of project-specific permits issued for the actions.
- The proposed project would not result in a long-term decline in steelhead growth rates, survival, or reproductive success. The purpose of the HCP is, in part, to protect and enhance habitat conditions within the creek to benefit steelhead migration, spawning and egg incubation, and juvenile rearing. The HCP is intended to have a long-term environmental benefit by improving reproductive success and juvenile survival. The long-term benefit of improved survival rates for steelhead would compensate and mitigate for any short-term impacts resulting from construction of the habitat enhancement projects or stream gage removal. The project would not result in long-term declines in steelhead or other aquatic species, and therefore is considered to have no adverse impact on these populations.
- The project would result in an incremental increase in the fluctuation in water surface elevations within Lopez Lake that would potentially affect warm water fish reproduction (e.g., bass) within the reservoir. The magnitude of fluctuation is dependant upon future hydrologic conditions that cannot be predicted. In the event that reservoir storage fluctuation is identified as a significant factor affecting warm water fish spawning, mitigation can be provided in the form of habitat enhancement projects within the reservoir. Reservoir surface levels fluctuate considerably under No-Project operations (Section 5.1 of the draft HCP) and therefore the HCP actions would contribute to an unknown incremental increase in future reservoir storage and elevations. The HCP includes funding allocations for habitat enhancement that could be used, at the discretion of the HCP Technical Committee, to install brush piles or other actions to benefit warm water fish species impacted by reservoir drawdown resulting from stream flow releases to the creek in support of the HCP. Potential impacts to warm water fish within Lopez Lake are considered to be a less-than-significant.

## Mitigation/Conclusion

**Mitigation Measure BR-1**. As part of the planning and permitting for habitat projects to be implemented under the HCP, site selection would include an assessment of potential impacts to sensitive vegetation, wildlife, and fishery resources and their habitat in the proposed area. A qualified biologist would survey the immediate area for a proposed habitat project to determine potential impacts and appropriate mitigation. Results of the surveys would be included as part of the project design and permit applications to State and federal resource and regulatory agencies. In the event that these planning level surveys identify significant adverse impacts that cannot be avoided or mitigated to acceptable levels, the proposed project would not be approved by the HCP Technical Committee for any further consideration.

**Responsible Party:** The District would insure that potential project sites are surveyed for sensitive vegetation, wildlife, and fish by a qualified biologist as part of project planning.

**Mitigation:** In the event that sensitive vegetation, wildlife, or fish are identified to occur at a proposed habitat enhancement site, the District, working in cooperation with resource agencies participating on the HCP Technical Committee, will evaluate avoidance and minimization actions. These actions could include developing buffer areas around the project site to protect sensitive species, the seasonal timing of construction, alternative methods of construction, curtailing further consideration of the proposed project and site, or other appropriate actions.

**Timing:** The site-specific surveys, database search, and other analyses needed to assess the potential for adverse impacts to sensitive species will be completed and documented for inclusion in permit applications, biological assessments, and review by the HCP Technical Committee prior to recommendation for project approval and funding as part of the HCP.

**Standards for Success:** Proposed HCP habitat enhancement projects will be authorized for funding only under the condition that all significant impacts to sensitive vegetation, wildlife, and fish can be avoided or fully mitigated.

#### **No-Project Alternative**

Implementation of the No-Project Alternative would avoid the impacts and disturbance to the existing vegetation, wildlife, and fishery habitat present at proposed habitat enhancement sites and as a result of the removal of the Arroyo Grande stream gage. Implementation of the No-Project Alternative would not, however, achieve the goal of protecting and enhancing habitat conditions to benefit steelhead and red-legged frogs within the project area. The environmental benefits resulting from HCP actions, including improved passage and stream flows for steelhead inhabiting Arroyo Grande Creek would not be realized with the No-Project Alternative.

5. CULTURAL RESOURCES - Will the project:	Potentially Significant	Impact can & will be mitigated	Insignificant Impact	Not Applicable
a) Disturb pre-historic resources?		X		
b) Disturb historic resources?		X		
c) Disturb paleontological resources?		X		

# Settina

The Arroyo Grande Creek corridor and adjacent lands are known to have been inhabited by prehistoric and ethnographic populations. The San Luis Obispo area and the Arroyo Grande Creek watershed are the northernmost parts of the south central coast region of California historically occupied by the Chumash. The prehistory of the region can be divided into four periods based on changes in economy and technology, social organization, and population size (King 1990; Rogers 1929; Wallace 1955; Warren 1968). The earliest documented remains are associated with Paleoindians (12,000-9,000 years ago). Paleoindian sites in coastal California contain flaked stone tools but lack the milling stones common in later periods. Dates of 9,000 years before present (B.P.) have been obtained from several sites in San Luis Obispo County. CA-SL0-2 at Diablo Canyon also contains a paleocoastal component (Greenwood 1978; Morratto 1984).

Later period sites are more common, reflecting better preservation and increasing population size. Milling stone sites (9,000-5,000 years ago) indicate more reliance on gathered resources, such as seeds and shellfish than on fishing and hunting. Mortars and pestles, projectile points, and diverse land and sea-animal remains became prevalent in sites of 5,000-2,000 years ago. About 2,500 years ago, sites gradually began to reflect the sophisticated and fully maritime culture of the coastal Chumash (Erlandson 1993). The Chumash of this period lived in well-organized towns of up to 1,000 people. Their culture featured hierarchical social organization, occupational specialization, a money-based economy, extensive trade, use of plank boats, and many kinds of material goods (Applied EarthWorks 1998).

Unrecorded prehistoric and/or ethnographic resources may be located within the project area. Construction activity associated with implementing non-flow elements of the HCP (e.g., riparian planting, vegetation control, construction of instream habitat, removal of the stream gage, etc.) would potentially expose archaeological sites. In the event that an archaeological site is discovered, specific mitigation actions and protocols have been developed as outlined below to avoid and mitigate potential damage and disruption to the site. These avoidance and mitigation actions are included as part of the HCP program.

Actions associated with the HCP have the potential to affect sensitive cultural or archeological resources. Actions that could disrupt historical resources include removal or modification of fish passage impediments, construction of instream habitat improvement projects, placement of gravels, channel bank modification or stabilization, or changes in flow conditions and lake levels that would inundate or dewater areas having sensitive archeological resources. To address impacts associated with implementation of the HCP on cultural resources, a cultural resource survey was performed along the Arroyo Grande Creek corridor. Results of the survey are briefly documented below.

#### Record and Literature Search

In July 1999 a record search at the California Historical Resources Information System (CHRIS), Central Coastal Information Center at the University of California, Santa Barbara (UCSB) was conducted to identify known cultural resource sites and previous archaeological surveys undertaken within one mile of Arroyo Grande Creek downstream from Lopez Dam and the Lopez Lake area. Eighty-four previous cultural resource surveys had been conducted within the area of the record search.

Thirty-two known archaeological sites are one-half mile or less from Arroyo Grande Creek. Six of the archaeological sites are found north of the dam in the immediate vicinity of Lopez Lake. Twelve sites are in developed residential neighborhoods approximately 1,000 feet from the channelized portion of the creek and would not be impacted by the project. Of the remaining 14 archaeological sites, only three were relocated during the survey conducted for this project (see below). No resources currently listed on the National Register of Historic Places occur in the project area.

## **Native American Heritage Commission Consultation**

The Native American Heritage Commission (NAHC) in Sacramento was contacted by letter with a description of the proposed HCP and a request for a list of local, interested Native American Representatives, and information on traditional or sacred lands in the project area. Gail McNulty from the Native American Heritage Commission responded to the request, noting that a search of the sacred lands file failed to indicate the presence of Native American cultural resources in the immediate project area. The County is currently coordinating with local, interested Native American groups to obtain their input and any concerns regarding cultural sites potentially affected by the proposed project.

#### **Survey Methods and Results**

In accordance with CEQA Sections 15064.5 and 15126.4, the length of Arroyo Grande Creek from Lopez Dam to the Pacific Ocean was assessed to evaluate project impacts on cultural resources. A field survey of portions of this area was conducted on March 28-30, 2000. In those areas subject to pedestrian survey, a maximum survey interval of 100 feet or less was used. The field survey involved intensive surveys in sensitive areas known to contain sites, and cursory surveys in developed/residential areas, cultivated fields, farmland, and densely overgrown/poison oak covered terrain. Steep hillsides and overgrown creek bottoms were not surveyed. Areas of steep terrain or dense vegetation/poison oak along Arroyo Grande Creek were visually inspected, as conditions permitted. Information regarding sites buried under or found around the perimeter of Lopez Lake was obtained by reviewing Robert Gibson's *Inventory of Archaeological Values, Lopez Lake Recreation Area* (1983). One site, CA-SLO-373/1050, was re-surveyed and mapped by County staff in 2003. An updated site record form was also completed.

Ground visibility was fair to poor due to marsh, thick vegetation, and weed or riparian plant growth. Trowel or foot clearing was used to displace vegetation at regular intervals to improve ground visibility. All visible ground surfaces, gopher burrows, and other exposed soil were examined for the presence of historic or prehistoric site indicators. Indicators of prehistoric activity include charcoal, obsidian or chert flakes, grinding bowls, shell fragments, bone, and pockets of dark, friable soils. Historic resources include glass, metal, ceramics, brick, wood and similar debris.

# Archaeological Resources above Lopez Dam

Six archaeological sites have been recorded in the Lopez Lake area during five surveys and/or subsurface testing activities conducted between 1949 and 1983 (Osborne 1949, Wallace 1962, Desautels 1967, Fenega and Baker 1967, and Gibson 1983). Of these six sites, three were destroyed during dam construction, one is located under the lake, one is located partially below the lake, and one is located above the lake level.

**CA-SLO-234** was destroyed during dam construction. The site was recorded by Wallace in 1958 as a large campsite on a crescent-shaped knoll overlooking Lopez Canyon and Arroyo Grande Creeks. The site was rich with artifacts including mortar and metate fragments, chert cores and tools, and hammerstones. The site was minimally excavated in 1967 by auguring six holes using three and eight-inch augurs.

**CA-SLO-235** was also destroyed during dam construction and was recorded by Wallace in 1958. It was a large sandstone outcrop about 6 meters above Lopez Canyon Creek, 200 meters northwest of Santa Manuela School, and 500 meters west of the Lopez Canyon Creek/Arroyo Grande Creek junction. The outcrop contained nine bedrock mortars and was possibly associated with site SLO-234.

**CA-SLO-236** was the third site destroyed by the construction of the Lopez Dam. It was described as a small campsite containing a mano fragment, two hammerstones, and chipping detritus by Wallace in 1958.

**CA-SLO-82/372/1051 (Madonna #2)** has been recorded numerous times under different site numbers. There has been substantial confusion about where the site is located and none of the site record maps match the official map at UCSB. SAIC (1998) has prepared a thorough discussion about this site and that information will not be repeated here. Most importantly, this large site is located under the lake and will not be impacted by the proposed release schedule.

**CA-SLO-373/1050** (**Madonna #1**) was first recorded by Desautels in 1967 as Madonna #1. Again, multiple site records were filled out for this site using different identifiers and documenting different artifacts found. Artifacts listed by Golder of Cabrillo College in 1981 include projectile points, a steatite pipe fragment, a basalt scraper, hammerstones, chert scrapers, metate and pestle fragments, chipping debris, tubular shell beads, an *Olivella* shell bead, polished pebbles, fire affected rock, and a chert drill. At that time, the site was also described as being under water.

Robert Gibson revisited the site in the late 1970's when it was reported that wave action (the site was partially above water at this time) had caused erosion uncovering some fragments of human bone. At that time, under direction of the Central Coast Indian Council of Paso Robles, the bones were removed for subsequent reburial. Gibson found that the site was consistent with the description made by Desautels. .

The primary impact to the site as a result of the proposed releases is exposing the site for longer periods of time to collectors. For example, from 1976-1978, an additional five to six elevation feet of site would have been exposed under the proposed release schedule. Of particular note, the burial locations would have been exposed for one additional year during that three year period (three years instead of two years). From 1969-2000, the burial area would have been exposed for five additional years (16% of the total time) than actually occurred.

Because this site may be impacted by the rise and fall of lake levels over time, this site was re-visited by the County staff archaeologist and a survey crew in October 2003. Surface indications of the site were skewed due to presence of lake-deposited gravel and freshwater clam shells at all the lowerlying elevations, and especially in the saddles between hilltops. The mapped site based on 2003 data measures approximately 130 meters north-south by 100 meters east-west. Artifacts noted corresponded with Gibson's site description; however, one sandstone bowl mortar fragment was observed (no groundstone had been previously reported).

**Camp French Site 1** was described during Gibson's inventory of Lopez resources. He completed a site record form in 1983 but the site did not appear in SAIC's site record search in 1998 of the Lopez Lake area. This site would not be affected by the proposed flow release program.

## Archaeological Resources downstream of Lopez Dam

One known historic/prehistoric site and two known prehistoric sites were relocated during the survey (Table 3-14). The Schulenburg site, *CA-San Luis Obispo-1675*, a ranch complex containing historic trash deposits, also includes parts of a prehistoric midden complex with a light lithic scatter. The site is on a secondary river terrace approximately 200 feet east of the creek. The Arroyo Grande Creek drainage channel is approximately 20-30 feet deep near the site vicinity. Impacts to this site from changes in stream flow are not anticipated.

Although destroyed by construction of a local high school, the recorded location of *CA-San Luis Obispo-107* was found approximately 600 feet from the creek. Dispersed shell fragments were observed near the tennis court. The site was recorded in 1950 by Pilling and described as "a large village site." Impacts to this site from changes in stream flow are not anticipated.

**CA- San Luis Obispo-393** was relocated on a rise, approximately 100 feet west of Arroyo Grande Creek. Situated next to a residential neighborhood, the area is now a public park with a large surficial expression of shell fragments. Recorded in 1958, this prehistoric site is described as a large village on rise overlooking Arroyo Grande Creek. At this point the creek's drainage channel is approximately 40 feet deep and 50 feet wide. Impacts to this site from changes in stream flow are not anticipated.

None of the remaining eleven known archaeological sites in the Arroyo Grande drainage could be relocated during this assessment. Descriptive data on each site is provided below.

**CA-San Luis Obispo-236** was reported destroyed during dam construction (Applied EarthWorks 1998). The site was originally recorded by Wallace in 1958 as a small campsite approximately, 100 x 150 feet in size, at the mouth of Lopez Canyon and Arroyo Grande Creek about 330 feet southwest of the old Santa Manuela School. The school has been moved and is now located near the marina (Applied EarthWorks 1998).

**CA-San Luis Obispo-410** is 1.6 miles from Lopez Dam in the Biddle Park section of Arroyo Grande Creek. Recorded in 1958 as a large workshop and campsite, this site was not relocated during these surveys. In this area, the creek is overgrown with dense vegetation and thick poison oak and could not be thoroughly inspected along the southeastern edge of the site. The site area includes a privately owned knoll that was not inspected. This property presently has a modern house on top of it with a wide entrance driveway. The western end of the site is bisected by Lopez Road and surrounded by cultivated fields. It is doubtful that cultural resources at this location, should they exist, would be impacted by stream flow fluctuation in Arroyo Grande Creek.

Garcia and Associates recorded *CA-San Luis Obispo-1796* in 1996 prior to construction of a road at the intersection of Lopez Road and Talley Farms Road adjacent to Arroyo Grande Creek. The majority of the site is paved and extends to the intersection of Lopez Road and Orcutt Road. The drainage channel of the creek is approximately 30-40 feet deep at this point.

Access to the creek bank at Strother Park allowed approximately 200 feet of creek area to be surveyed in an area subject to seasonal flooding. There is a sign approximately 300 feet from the

creek designating this area as a Chumash Historical Site, although the UCSB clearinghouse provided no information on this resource during the record search. No cultural materials were observed.

**CA-San Luis Obispo-408** was recorded in 1958 as a light scatter of shell and chert, approximately 300 feet west of the creek. The site was not relocated during these surveys.

**CA-San Luis Obispo-846** was recorded by Sawyer in 1978 as a prehistoric food-processing site approximately 500 feet from Arroyo Grande Creek. It was not relocated during these surveys and was probably destroyed during construction of the sewage treatment plant.

**CA-San Luis Obispo-454** was recorded in 1958 as a prehistoric campsite littered with shell and chert fragments. It was not relocated during these surveys.

CA-San Luis Obispo-189, CA-San Luis Obispo-190, CA-San Luis Obispo-191, CA-San Luis Obispo-192, and CA-San Luis Obispo-193 were recorded by Hoover in 1967 as middens located on sand dunes approximately 350-1,500 feet south of the creek and were not relocated. This area is now part of Pismo Dunes Natural Preserve.

No other recorded sites were relocated and no new archaeological sites were observed during the field survey.

Construction activity associated with implementing non-flow elements of the HCP (e.g., riparian planting, vegetation control, construction of instream habitat, etc.) would potentially expose archaeological sites. In the event that an archaeological site is discovered, specific mitigation actions and protocols have been developed as outlined in Appendix C to avoid and mitigate potential damage and disruption to the site. Water level fluctuations in Lopez Lake may potentially impact site SLO-CA-373 by causing increased erosion and/or exposing more of the site for longer periods of time for collection of artifacts by "pothunters." However, the effect of the lake operation (lake itself as well as recreation impacts) since 1969 has likely been causing an adverse effect on the site. The proposed project may be adding to the effect already occurring to the site. Mitigation has been proposed to offset the proposed project's impact to a level of insignificance. These avoidance and mitigation actions are included as part of the HCP program.

# **Impact**

**Criteria for Determining Impact Significance.** Cultural and historical resources, archeological sites, structures or objects listed in, or eligible for listing in, the National Register of Historic Places (NRHP) are subject to the following effects:

- Physical destruction or alteration of all or part of the property;
- Isolation of the property from, or alteration of, the property setting when that character contributes to the property's qualifications for the NRHP;
- Introduction of visual, audible, or atmospheric elements that are out of character with the property or setting;
- Neglect of a property resulting in its deterioration or destruction; and
- Transfer, lease, or sale of the property.

## **Discussion of Environmental Consequences**

- A cultural resources inventory of the proposed project area was conducted (Section 3.10 of the draft HCP). Cultural or historic resources were identified within the area potentially affected by the proposed project.
- The proposed project would not conflict with the cultural and historic protection measures established by federal, State, or local regulatory programs because issuance of State and federal funding and permits would be dependent upon compliance of the National Historic Preservation Act.
- Review of historic literature and maps for the Arroyo Grande Creek corridor downstream of Lopez Dam gave no indication that prehistoric, historic, or cultural resources which are eligible for listing on the NRHP, California Register of Historic Resources, or local entities would be impacted by the modified stream flow pattern or removal of the Arroyo Grande stream gage. Construction of habitat enhancement projects may, however, result in disturbance of historic and cultural sites along the creek. Mitigation measures have been identified below to be included in the HCP projects to address potential impacts, should they be identified during habitat enhancement project construction. Based on the inclusion of mitigation actions into the HCP projects it was concluded that the project would not adversely impact or prevent future access to cultural or historical resources.
- No features of historic or cultural significance have been identified at the Arroyo Grande stream gage site. As noted above, mitigation actions have been identified and incorporated as part of the HCP to address potential impacts resulting from construction activity or removal of the stream gage. Impacts of the project to either cultural or historic resources, therefore, are considered to be less than significant.
- Construction activity associated with habitat enhancement projects may expose
  paleontological resources. In the event that these resources are exposed by project
  construction the mitigation action outlined below would be implemented to avoid and minimize
  adverse impacts to these resources.
- No human remains have been identified in the proposed project area downstream of Lopez Dam. If buried cultural resources, either prehistoric (i.e. chert or obsidian flakes; projectile points; mortars and pestles; and dark friable soil containing shell and bone dietary debris, heat-affected rock, or human burials) or historic (i.e. stone or adobe foundations or walls, structures and remains with square nails, and refuse deposits often in old wells or privies), are inadvertently discovered during ground-breaking activities, work will stop in that area until a qualified archaeologist can assess the significance of the find and, if necessary, develop appropriate treatment measures in consultation with the State Historic Preservation Office.
- Increased fluctuation and drawdown of Lopez Lake in response to instream flow releases under the proposed HCP would be expected to increase the frequency and duration that archeological sites located upstream of the dam may be exposed increased erosion and/or exposing more of the site for a longer period of time for collection of artifacts by "pothunters". The proposed project would result in an incremental increase in potential impacts above existing baseline conditions. Mitigation has been proposed to offset the proposed project's impact to a level of insignificance.

# Mitigation/Conclusion

**Mitigation Measure CR-1.** In the unlikely occurrence that cultural resources, paleontological resources, or human remains are encountered after an HCP habitat enhancement project has begun construction, the procedures in 36 CFR 800.11 will be followed. The District or contractor will cease work at that location and immediately notify a qualified archeologist. The archeologist will assess the nature and value of the site and will recommend to the State Historic Preservation Officer (SHPO) a course of action. Appropriate mitigation, as determined through negotiations with SHPO, will be completed for any significant sites.

**Responsible Party:** The District will serve as lead agency responsible for compliance with Section 106 of the NHPA. The District will insure that the identified mitigation measures are implemented.

**Timing:** Cultural resource, paleontological resource, or human remains mitigation measures will be implemented at the time of project construction in the identified locations.

**Monitoring Program:** Resource monitoring will be limited to the vicinity of the find that would appear during construction of a habitat enhancement project. Monitoring would be by a qualified archaeologist after appropriate treatment measures have been identified for the find.

**Standards for Success:** Cultural resources, paleontological resource, or human remains that may be discovered during the project are analyzed and either protected or recovered.

**Mitigation Measure CR-2.** The construction and long-term use of the lake itself constitutes a significant adverse impact on site CA-SLO-373 due to on-going wave erosion and the potential for unauthorized artifact collection. Because the impacts to the site are already adverse, any additional exposure of the site to erosion or artifact collectors would also be significant. The following mitigation measures were developed as a range of options to offset the additional impacts implementation of the release schedule would create.

- 1. <u>Data Recovery.</u> It is likely that the site will eventually erode over the next several decades and much of the site's data will be lost. This erosion would occur even without the influences of the proposed project but would likely be minimally hastened with the increase in lake level fluctuations. Data recovery could satisfy the requirements of CEQA to mitigate the project's impacts to archaeology. Data recovery would likely include systematic survey and fine scale mapping of the site, excavation of a specified percentage of the total site (possibly 10%), artifact evaluation, and reporting. This data recovery in combination with mitigation measure #4, below, would mitigate impacts to the site to a level of insignificance.
- 2. Monitoring by Parks Department Personnel. An environmental training program could be prepared for selected park rangers. This training would focus on preparing park rangers to monitor the archaeological site and prepare them for encountering members of the public who disturb or collect from the site. The park rangers are consistently and frequently in contact with the public at Lopez Lake and can easily access the site to ensure it is not being impacted by collectors. However, through unintentional word-of-mouth to the uninformed public, artifact collectors and the general public could become aware of the site and expose it to further damage. This measure would not protect the site from further erosion.
- 3. <u>Permanent Erosion Control at Burial Elevations.</u> Rock riprap or some other type of permanent erosion control could be placed along the 510-520 elevation. This is the elevation range where human burials had been discovered in the late 1970's. This mitigation measure

would have limited utility as it is unknown whether this elevation is the only place burials exist on site. It is likely that other portions of the site contain significant data.

- 4. Annual Site Monitoring by Archaeologist and Chumash Representatives. The site could be monitored and evaluated on an annual basis by an archaeologist who would coordinate with interested Chumash representatives. Any human remains or ceremonial items that become uncovered as a result of erosion would be reburied with the approval of the Native Americans. The monitoring archaeologist would document erosion occurring at the site and recommend additional mitigation if it becomes necessary.
- 5. Complete Permanent Erosion Control. Complete erosion control at this site would likely entail placing riprap or another hardscape feature such as concrete blocks. Vegetative erosion control has been determined to be infeasible due to the high degree of water level fluctuation at the site (planted areas would be inundated on a regular basis). While protecting the site with riprap would likely stop erosion at the site, it would also be visually obtrusive and technically difficult. Virtually the entire peninsula would have to be protected which would result in nearly ¾ of an acre covered in rock riprap.

To ensure that no significant impacts to site CA-SLO-373 occur, the District will, at a minimum, implement mitigation measures 1 and 4 listed above. Implementation of mitigation measure 1 will necessarily require on-going monitoring and consultation with appropriate Native American representatives prior to each phase of any proposed data recovery effort. Additional listed mitigation measures may be implemented after consultation with appropriate Native American representatives and the State Historic Preservation Officer (SHPO).

**Responsible Party:** The District will serve as lead agency responsible for compliance with the proposed mitigation of increased lake level fluctuations. The District will insure that the identified mitigation measures are implemented.

**Timing:** Cultural resource, paleontological resource, or human remains mitigation measures will be implemented at the time of HCP approval and implementation in the identified locations.

**Monitoring Program:** Resource monitoring will be limited to the vicinity of the find that would appear during lake level drawdown. Monitoring would be by a qualified archaeologist.

**Standards for Success:** Cultural resources, paleontological resource, or human remains that may be exposed during lake level drawdown are protected or recovered.

# **No-Project Alternative**

Implementation of the No-Project Alternative would avoid potential disturbance of cultural artifacts caused by habitat enhancement construction activities and removal of the Arroyo Grande stream gage, and by increased water surface drawdown with Lopez Lake, but would not achieve the project goals and objectives.

6. GEOLOGY AND SOILS - Will the project:	Potentially Significant	Impact can & will be mitigated	Insignificant Impact	Not Applicable
a) Result in exposure to or production of unstable earth conditions, such as landslides, earthquakes, liquefaction, ground failure, land subsidence or other similar hazards?		X		
b) Be within a CA Dept. of Mines & Geology Earthquake Fault Zone (formerly Alquist Priolo)?				Х
c) Result in soil erosion, topographic changes, loss of topsoil, or unstable soil conditions from project-related improvements, such as vegetation removal, grading, excavation, or fill?		X		
d) Change rates of soil absorption, or amount or direction of surface runoff?				X
e) Include structures located on expansive soils?				X
f) Change the drainage patterns where substantial on- or off-site sedimentation/ erosion or flooding may occur?				X
g) Involve activities within the 100- year flood zone?			X	
h) Be inconsistent with the goals and policies of the County's Safety Element relating to Geologic and Seismic Hazards?				Х
i) Preclude the future extraction of valuable mineral resources?				X

# Setting

**Seismicity.** The habitat enhancement projects, such as spawning gravel augmentation or construction of cover habitat and pools would not be structural features. Similarly, removal of the stream gage or modification to stream flow releases would not be subject to seismic hazard. Riparian planting along the stream corridor would be designed to reduce local erosion and conserve sediment along the channel. The potential for future impacts of a seismic event on habitat enhancement projects implemented as part of the HCP is low.

**Geology and Soils.** Soils long the Arroyo Grande Creek are characterized as recent alluvial fans and flood plains. These soils are characterized as consisting of shallow to deep, well drained to excessively-drained gravelly and non-gravelly stratified material. These soils support highly productive permanent and row crops on lands adjacent to the creek.

# **Impact**

**Criteria for Determining Impact Significance.** The following criteria were used to determine the level of significance of geology, soils, and seismicity impacts. The criteria are based on the State CEQA Guidelines and professional judgment. A project will normally have a significant geologic or soil impact if it will:

- Expose people, structures, or property to major geologic hazards such as earthquakes, landslides, mudslides, or ground failure;
- Result in unstable earth conditions or changes in geologic substructure;
- Result in substantial disruptions, displacements, compaction, or over-covering of the soil;
- Result in a substantial change in topography or ground-surface relief features;
- Result in a substantial increase in wind or water erosion of soils, either on or off the site; or
- Be located on soils displaying evidence of static hazards, such as landslides or excessively steep slopes that could result in slope failure.

#### **Discussion of Environmental Consequences**

- The proposed project would not conflict with legal requirements regarding geological hazards and soil conservation. The project will not require extensive excavation within the creek channel although some excavation would be required for removal of the Arroyo Grande stream gage. Limited localized excavation may also be required for the installation of stream habitat enhancement projects and/or construction of ponds for red-legged frog habitat. Excavated materials will be used on the site as backfill or for other uses. Material excavated during construction of the habitat enhancement projects will be used on-site. No excavated soil will be transported off-site. Debris and deposited sediment resulting from removal of the stream gage will be removed from the site for landfill disposal or other use.
- The proposed project area is within a seismically active area focused on the Oceanic/West Huasna Fault system. A major seismic remediation project to strengthen Lopez Dam was recently completed, and recent earthquake activity on the northern portion of the Oceanic/West Huasna fault system resulted in substantial damage throughout San Luis Obispo and northern Santa Barbara Counties. However, the habitat enhancement features implemented as part of the HCP would not expose people or structures to significant geological hazards because they would consist of non-structural earth and vegetative elements that would typically not be substantially affected by seismic activity. Non-structural earth fills would not be used to support buildings or roadways, would not be constructed on steep slopes above development (all would be located adjacent or within the creek channel), and would not be so extensive that slumping could block creek flows.

- Arroyo Grande Creek is characterized as an incised channel along most of the reach from Lopez
  Dam downstream to the flood control reach near Highway 101. The creek within the flood control
  reach is bounded by constructed levees adjacent to both channel margins. The incised channel
  reach has slopes in excess of 15%. Other than localized slumping there is no evidence of
  potential landslides along the creek channel in areas where habitat enhancement projects would
  be constructed or the location of the existing stream gage.
- The proposed in-channel habitat enhancement projects and ponds for red-legged frogs would be located on soil that is not likely to collapse or subside. The increase in stream flow releases from the reservoir under the HCP would be expected to contribute to increased local groundwater recharge and therefore would have a positive effect on local subsidence conditions.
- The habitat enhancement projects, including riparian revegetation, would not be expected to
  contribute to increased erosion in the area. Precautions to stabilize the Arroyo Grande stream
  gage site during and after removal of the stream gage, in addition to sediment management and
  control during removal, reduce the risk of adverse effects of gage removal. No damage to
  foundations or structures would occur as a result of the proposed project activities.
- Minimal erosion could occur during habitat enhancement project construction, but because of the small size of the excavated or affected areas, this impact is considered less than significant. All excavated soil will be stockpiled and reused on the site. A requirement for a soil erosion control plan has been incorporated into the project as part of best management practices to minimize erosion during construction and revegetation of the area for long-term soil stability. Soil erosion is not considered a major issue because the habitat enhancement projects would be constructed in the spring, summer, and fall months when the risk of rain-induced erosion is extremely low. However, a soil erosion and control plan, including re-seeding of the creek banks and erosion control measures will be implemented on a project-specific basis as needed to comply with standard best management practices by the District.
- The proposed habitat enhancement projects would not result in the loss of, or lost access to, mineral resources along Arroyo Grande Creek.
- The proposed project would not result in the loss of a unique geographical feature of statewide or national significance.

# Mitigation/Conclusion

**Mitigation Measure GS-1.** The District and its contractors will be required to construct habitat enhancement projects and remove the Arroyo Grande stream gage using established best management practices including a soil and sediment erosion control plan during the period of site preparation and construction. In addition, to the extent possible habitat enhancement project construction and removal of the Arroyo Grande stream gage will occur during the low-flow summer months.

**Responsible Party:** The District will be responsible for overseeing the soil and sediment erosion control plan implementation at habitat enhancement sites and the stream gage location

**Timing:** The soil and sediment erosion control plan will be developed and integrated into the design of each specific proposed HCP project in advance of project permitting and implementation.

**Monitoring Program:** The District will be responsible for monitoring compliance with the erosion control effects and the effectiveness of the actions. Site-specific monitoring will be required. Monitoring will primarily involve visual inspections.

**Standards for Success:** Permits issued for individual habitat projects are expected to include, where appropriate, water quality criteria for evaluating success of the erosion and sediment control efforts. Visual observations of sites and habitat conditions along the creek corridor will also be used to assess success in reducing or avoiding local erosion, occurrence of increased turbidity within the creek downstream of a project site, and fine sediment accumulations with spawning gravels or other habitat features within the creek.

# **No-Project Alternative**

Implementation of the No-Project Alternative would avoid potential localized and temporary soil erosion and excavation impacts from project construction activities, but would not achieve the goals and objectives of the project.

7. M <i>A</i>	HAZARDS & HAZARDOUS ATERIALS - Will the project:	Potentially Significant	Impact can & will be mitigated	Insignificant Impact	Not Applicable
a)	Result in a risk of explosion or release of hazardous substances (e.g. oil, pesticides, chemicals, radiation) or exposure of people to hazardous substances?		X		
b)	Interfere with an emergency response or evacuation plan?				X
c)	Expose people to safety risk associated with airport flight pattern?				X
d)	Increase fire hazard risk or expose people or structures to high fire hazard conditions?				X
e)	Create any other health hazard or potential hazard?				X

#### Setting

Hazardous materials, which could be found in the vicinity of the project site, would be those associated with agricultural activities, such as pesticide/herbicide sprays and petroleum products. The HCP habitat enhancement projects and modification to instream flows could involve the use of hazardous materials, although these would be limited to the possible local use of herbicides to control or remove noxious weeds from sites where riparian revegetation may occur or as part of wetland management, and the petroleum based lubricants and fuels associated with heavy construction equipment. The potential use of herbicides as part of HCP activities would depend on the specific habitat enhancement project and its location in relation to other wetland resources.

# **Impact**

**Criteria for Determining Impact Significance.** CEQA Guidelines state that a project will normally have a significant effect on the environment if it will:

• Create a potential public health hazard or involve the inappropriate use, production or disposal of materials which pose a hazard to people or animal or plant populations in the area affected.

# **Discussion of Environmental Consequences**

• There are no known hazardous materials contained in the creek silts and soils that will be excavated or graded during habitat project construction. Local use of herbicides may occur on an intermittent basis to control noxious weeds at riparian revegetation sites or for vegetation management adjacent to wetland areas. Failure to control leakage or spillage of gasoline, diesel, oil and grease associated with construction equipment could result in water and soil quality impacts. There would be no hazardous materials removed from the sites.

# Mitigation/Conclusion

**Mitigation Measure HM-1.** The application of herbicides will be managed by the District in accordance with best management practices and oversight of the resource agencies involved in the HCP Technical Committee and through state and federal permit requirements for individual habitat projects implemented under the HCP.

**Mitigation Measure HM-2.** Construction activity and the use of construction equipment during habitat project construction will performed in accordance with hazardous material spill prevention and emergency response plans implemented by the District as part of best management practices. As part of the proposed HCP project, the District or their contractor will be required to comply with best management practices including an acceptable hazardous materials control and spill prevention plan during habitat construction. Emergency Response Plans are required when the activity involves the use of hazardous materials).

**Responsible Party:** The District will be responsible for overseeing that best management practices are employed during construction of HCP habitat enhancement projects and removal of the Arroyo Grande stream gage.

**Timing:** The best management practices plan will be prepared in advance of on-site construction activity, will be specified in contractor bid documents and contracts, and will be in effect throughout the period of construction of each HCP project.

**Monitoring Program:** Visual inspections will periodically be made by District staff to insure implementation of the best management practices.

**Standards for Success:** The use of herbicides will be in accordance with all applicable Best Management Practices and regulations; use of heavy equipment will be in accordance with Best Management Practices designed to contain petroleum products; spill prevention plans, materials and training will be in place prior to project construction.

## **No-Project Alternative**

Implementation of the No-Project Alternative would not involve the use of herbicides, petroleum products, or any other hazardous materials, but would not achieve the goals and objectives of the project

8.	NOISE - Will the project:	Potentially Significant	Impact can & will be mitigated	Insignificant Impact	Not Applicabl e
a)	Expose people to noise levels which exceed the County Noise Element thresholds?			X	
b)	Generate increases in the ambient noise levels for adjoining areas?			X	
c)	Expose people to severe noise or vibration?				X

#### Setting

The HCP habitat enhancement projects may be located at a number of locations along the Arroyo Grande Creek corridor including rural locations with few noise receptors as well as in the vicinity of residences and businesses. The Arroyo Grande stream gage is located adjacent to a residential neighborhood in the City of Arroyo Grande. Construction activity would result in short-duration (typically days to several weeks) increase in vehicle traffic to a site and equipment operation that would increase local noise levels. Many of the potential HCP projects may be contracted by hand or with minimal increases in noise levels (e.g., revegetation, installation of additional cover, etc.). Some of the projects, including removal of the stream gage, will result in temporary increases in noise levels. The HCP projects can be managed to limit construction to only during daylight hours on weekdays to avoid and minimize potential noise effects.

#### **Impact**

**Criteria for Determining Impact Significance.** The following criteria, used to determine the level of significance of noise impacts, were developed based on of the State CEQA Guidelines. The proposed project would result in a significant impact if it would:

- Expose people to noise levels in excess of standards established in local noise ordinances or general plan noise elements, or
- Cause a substantial permanent or temporary increase in noise above levels existing without the project

#### **Discussion of Environmental Consequences**

The HCP habitat enhancement projects or modification of stream flows would not create a
permanent, long term noise impact that would be heard by residents of the area. None of the
enhancement projects would create new noise generating facilities.

- Short-term noise increases will occur with the onset of construction activities, such as noise associated with truck traffic, equipment operations, demolition and removal of the stream gage, and grading activities to create wetland habitat. According the San Luis Obispo County Land Use Ordinance, section 22.10.120A4, County noise standards are not applicable to construction, provided such activities do not take place before 7 a.m. or after 9 p.m. on any day except Saturday or Sunday, or before 8 a.m. or after 5 p.m. on Saturday or Sunday. Therefore, construction projects that adhere to these time limits would not violate local noise ordinances or policies.
- Temporary increases in noise above existing levels can be reduced to a less than significant
  level through the application of location specific Best Management Practices, and through
  consideration of construction noise in the design of projects. Where construction is to take
  place in proximity to noise sensitive uses (such as residences), construction designs and
  techniques that employ high noise generating equipment (such as pile drivers) will not used.

# Mitigation/Conclusion

**Mitigation Measure N-1**. The District and their contractors will design and construct habitat enhancement projects using best management practices, including avoiding noise intensive features and techniques (e.g., pile driving, blasting, etc.) maintaining mufflers on all powered equipment, shutting down equipment when not in immediate use, staging away from noise sensitive uses, and specifying access routes away from developed sites.

**Mitigation Measure N-2.** Construction activities will not take place before 7 a.m. or after 9 p.m. on any day except Saturday or Sunday, or before 8 a.m. or after 5 p.m. on Saturday or Sunday.

**Responsible Party:** The District will be responsible for overseeing that best management practices are employed during construction of HCP habitat enhancement projects and removal of the Arroyo Grande stream gage.

**Timing:** The best management practices plan will be prepared in advance of on-site construction activity, will be specified in contractor bid documents and contracts, and will be in effect throughout the period of construction of each HCP project.

**Monitoring Program:** Visual inspections will periodically be made by District staff to insure implementation of the best management practices.

**Standards for Success:** All construction is conducted in compliance with local ordinances and temporary increases in noise levels at sensitive receptors are minimized.

# **No-Project Alternative**

Implementation of the No-Project Alternative would avoid noise impacts associated with short-term construction activity of the proposed HCP habitat enhancement projects and removal of the Arroyo Grande stream gage, but would not achieve the project objectives.

9.	POPULATION/HOUSING - Will the project:	Potentially Significant	Impact can & will be mitigated	Insignificant Impact	Not Applicable
a)	Induce substantial growth in an area either directly or indirectly (e.g., through projects in an undeveloped area or extension of major infrastructure)?				X
b)	Displace existing housing or people, requiring construction of replacement housing elsewhere?				X
c)	Create the need for substantial new housing in the area?				X
d)	Use substantial amount of fuel or energy?				X

# Setting

The proposed HCP project involves changes to the stream flow releases from Lopez Lake, removal of the Arroyo Grande stream gage, and other habitat enhancement and protection projects designed specifically to benefit steelhead and red-legged frogs and indirectly other wildlife and aquatic species. Except during the construction of site-specific habitat improvement projects and removal of the stream gage, there would be no new jobs created or existing jobs lost. Habitat enhancement projects and stream gage removal would be performed either by District staff or contractors. Construction of these features would be temporary and short-term (days or weeks for each project)

#### **Impact**

**Criteria for Determining Impact Significance.** The following criteria, based on State CEQA Guidelines and professional judgment, were used to determine the level of significance of population, employment, and housing impacts. The project would result in a significant impact if it would:

- Conflict with adopted environmental plans and community goals;
- Induce substantial growth or concentration of population;
- Cause a net loss in the number of jobs in the community; or
- Displace a large number of people.
- Use substantial amounts of fuel or energy.

### **Discussion of Environmental Consequences**

 This project would not entail a significant change in population, employment, or housing because it is a small project that consists of constructing habitat enhancement projects along the creek corridor and removal of the Arroyo Grande stream gage. The District using existing facilities and staff would manage changes in stream flows. No substantial new, long-term employment would be created.

- Construction of the proposed habitat enhancement projects over the 20-year duration of the HCP would potentially require seasonal recruitment of a small number of workers. This would be temporary construction-related employment. District staff would perform routine operations, maintenance, and monitoring. Neither the construction phase, routine operations or monitoring under the HCP would cause direct or indirect growth or concentration in the population beyond current levels.
- Construction of the habitat enhancement projects and routine operations and monitoring performed under the HCP would not cause any job or income loss.
- The proposed habitat enhancement projects would be located within the creek corridor and adjacent lands. Permission for access to any private lands would be by approval of the landowner. Construction of the habitat enhancement projects and routine operations to provide modified stream flows to the creek would not cause or exacerbate a housing shortage.

# Mitigation/Conclusion

No mitigation measures are required.

# **No-Project Alternative**

Implementation of the No-Project Alternative would have the same effects on population, employment, and housing when compared to the proposed project. Construction of habitat enhancement projects would be short-duration and would not affect population, housing, or long-term employment above existing conditions.

10. PUBLIC SERVICES/UTILITIES - Will the project have an effect upon, or result in the need for new or altered public services in any of the following areas:	Potentially Significant	Impact can & will be mitigated	Insignificant Impact	Not Applicable
a) Fire protection?			X	
b) Police protection (e.g., Sheriff, CHP)?				X
c) Schools?				X
d) Roads?			X	
e) Solid Wastes?			X	
f) Other public facilities?				X

#### Setting

The HCP project activities would involve habitat enhancement and modification to stream flow from the existing reservoir and therefore would not significantly impact the need for additional public services or public facilities. Although the HCP activities would not adversely impact local schools, the project includes a public information and education element that would benefit school science programs.

#### Impact

**Criteria for Determining Impact Significance.** Impacts on public services are considered significant if the project would result in a substantial increase in the need for fire or police protection result in substantial school overcrowding, reduce the level of service on public roads, or generate substantial amounts of solid waste going to landfills.

# **Discussion of Environmental Consequences**

 Construction of habitat enhancement projects and modified operation of the reservoir to provide improved stream flows to the creek would not place more than minimal new demands on the above public services. Also, it would not induce substantial growth or concentration of population that would in turn place a significant demand on police, fire, school or park resources. Therefore, impacts on public services are not significant.

# Mitigation/Conclusion

No mitigation measures are necessary.

# **No-Project Alternative**

Implementation of the No-Project Alternative would have no effect on public services.

11.	. RECREATION - Will the project:	Potentially Significant	Impact can & will be mitigated	Insignificant Impact	Not Applicable
a)	Increase the use or demand for parks or other recreation opportunities?			X	
b)	Affect the access to trails, parks or other recreation opportunities?		X		

#### Setting

Recreation opportunities within the area affected by the project include Arroyo Grande Creek itself, the Oceano State Beach at the mouth of the Creek, and Lopez Lake. Recreation within the areas adjacent to Arroyo Grande Creek include limited recreational fishing within the creek (primarily in the gravel pit pools), bird watching, walking trails, picnic areas, and beach access near the mouth of the creek. Several parks are located on Arroyo Grande Creek that provide recreational opportunities. Recreation within Lopez Lake includes fishing, boating, and water skiing.

Arroyo Grande Creek flows into the Pacific Ocean near the northern end of Oceano State Beach. The bulk of the beach and the off-road vehicle use area is located south of the creek while all of the beach access ways are located north of the Creek. Beach vehicular traffic is required to cross through the creek at its mouth; there is no elevated road crossing. During summer months creek flows across the beach are wide and shallow allowing vehicles to cross the creek. During and after

winter rainfall events the creek flows wider and deeper across the beach. As the flows increase, the number and type of vehicles that can safely cross diminishes, to the point where, in average rainfall years, the creek becomes impassable for a number of days following each storm event.

# **Impact**

**Criteria for Determining Impact Significance.** Recreational impacts are considered significant if the proposed project would increase the demand for neighborhood or regional parks, or other recreational facilities, or substantial reduce existing recreational opportunities.

# **Discussion of Environmental Consequences**

- Implementation of the proposed HCP project would potentially conflict with recreational uses within Lopez Lake. Implementation of the stream flow schedule as outlined in the HCP would contribute to greater reservoir storage and elevation fluctuations when compared to current conditions. The reservoir is used for recreational boating and fishing that would potentially be affected by the greater fluctuations in lake level and reduced lake storage volumes under drought conditions. A comparative analysis of reservoir water surface elevations for the period from 1969 through 1997, with and without implementation of the proposed HCP (See Figure 5-1 of the draft HCP), demonstrates the effect of increase releases to Arroyo Grande Creek on water storage and surface elevation within Lopez Lake. During normal and wet year periods, operations under the proposed HCP would not have a substantial impact on reservoir surface elevation and recreational opportunities.
- Under extended drought conditions, such as those that occurred during the early 1990s, operations under the HCP would contribute to a substantial reduction in storage and water surface elevation. Actual changes in reservoir storage will depend on hydrologic conditions in the future. Assuming the occurrence of an extended drought during the 20-year period of the proposed HCP, operations under the HCP would result in an incremental reduction in reservoir storage, elevation, and recreational use.
- Under extended drought conditions, such as those that occurred during the early 1990s operations under the HCP would result in an incremental reduction in reservoir storage when compared to existing baseline conditions, with a corresponding decrease in reservoir elevation and surface area. The decrease in the size of the reservoir would reduce water-based recreational opportunities. Other recreational opportunities at the Lopez Recreation Area (camping, hiking, water slides, etc.) would not be directly affected. Analysis of recreational use data for Lopez Lake has shown a trend of reduced use during drought conditions and reduced lake elevation. A critical element of recreational opportunities at the Lake is the ability to operate the boat launching ramp. The boat launching ramps located within Lopez Lake extend to an elevation of 450 feet which is 15 feet lower than the lowest lake level predicted to occur under the HCP. Therefore, the existing boat ramps would not be dewatered under projected lake levels associated with the HCP operations. Data from recreational use surveys (visitor days) at the recreational area (San Luis Obispo County Parks Division unpublished data) for the period from 1969-70 through 2002-03 were compiled and compared to July 15 lake storage volume (percentage of capacity) to assess the relationship between lake storage and visitor use. Results of the analyses showed visitor use declined during the early 1990's under drought conditions when summer storage volumes were less than approximately 50% of capacity. Implementation of the instream flow schedule contained in the draft HCP would be expected to result in reduced lake levels when compared to baseline conditions and, under drought conditions, would result in more frequent and greater lake draw downs than under baseline conditions. Reduced lake storage under the HCP would be expected to contribute to

a reduction in recreational use during drought conditions. However, since all recreation facilities at the lake would be available even during drought, the impact is not considered significant.

The proposed project would not contribute to an increase in population density in the area. The project would not be expected to result in a significant increase demand for neighborhood or regional parks or other recreational facilities, although a small increase in demand on alternate recreation sites may occur during drought periods when Lopez Lake water levels are reduced.

The proposed project would not impact recreational opportunities at any of the existing locations along the creek between Lopez Dam and the ocean

- Within the creek downstream of the dam the habitat enhancement projects and modifications
  to instream flows would provide enhanced conditions for wildlife and improved conditions for
  activities such as bird watching or aesthetic conditions for picnicking and walking along the
  creek.
- The increased stream flow during the late winter and spring months (intermittent pulse flows for steelhead passage and migration) could increase water depths as Arroyo Grande Creek crosses the sand beach at the coast. The increase in water depth is expected to be less than six inches when compared to existing baseline conditions. These increased flows are not expected to make vehicle crossings of the creek along the beach substantially more difficult or limit access to the beach by vehicles during the period of the pulse releases because the amount of the releases is based on the amount of water already flowing in the stream. During the five day pulse period, water flow would be maintained at a flow rate that typically results in a depth of six inches of water crossing the beach; if flows are already greater than six inches, then the pulse release rate is reduced. The pulse flow releases would occur over a five-day period each month between February and April depending on reservoir storage. It should be noted that during winter conditions it is not unusual for beach traffic to wait until low tide periods to cross the creek as the creek tends to spread out wider and become shallower as it meets the surf. During these periods high flows can be considered an inconvenience to smaller vehicles. Timing pulse release periods to avoid winter holidays when larger numbers of vehicles attempt to cross the creek would reduce the inconvenience placed on some recreational users, as they would not have to wait until the lowest tide to cross the creek. Of course, during extreme high flows generated by winter storms, the creek crossing is impassable to all vehicles.

## Mitigation/Conclusion.

Mitigation Measure R-1. Impacts to recreational resources are not considered significant. However, because the HCP establishes an Adaptive Management Program, (that is, the results and effects of the HCP will be subject to on-going monitoring with feedback used to alter the program as necessary to avoid negative impacts and/or better meet the goals of the program) monitoring for unanticipated impacts to recreational resources should be included in the monitoring effort. Where unanticipated effects occur, the Technical Advisory Committee can work with the recreation agency to identify feasible changes in the program to address recreational impacts. It should be noted that the Lopez Recreation Area operates on a lease between the Flood Control District and the County of San Luis Obispo. The lease establishes the operation of the facility as a water supply reservoir as a first priority. Costs for any necessary recreation mitigation measures associated with the Lake would be a matter of negotiation between the agencies.

**Responsible Party**: The District would be responsible for monitoring for unanticipated recreation impacts and initiating negotiations with affected agencies.

**Timing:** Mitigation actions would be considered if unanticipated impacts to recreation are identified through the monitoring program.

**Monitoring Program**: the District routinely monitors Lopez Lake levels. In the event of a severe drought the District will monitor operation of recreational to assess potential constraints imposed by reduced lake levels. Since lake levels fluctuate naturally in response to hydrological conditions, the District will monitor or model the effects of HCP operations on lake levels relative to the No-Project operations. If substantial impacts are identified at either the lake or at Oceano Dunes State Vehicular Recreation Area, the District, working cooperatively with the affected agency staff, will assess opportunities for improving recreational use and access under HCP conditions.

**Standards for Success:** The mitigation actions will be considered to be successful if recreational use and access to the reservoir can be maintained over the range of expected lake level conditions that would occur in response to modified operations under the proposed HCP

# **No-Project Alternative**

Implementation of the No-Project Alternative would avoid the less-than-significant impacts to recreational vehicle access across the mouth of Arroyo Grande Creek. The No-Project Alternative would also avoid the incremental effect of the HCP project on Lopez Lake water. The No-Project Alternative would not, however, meet the objectives of providing increased protection for steelhead and red-legged frogs inhabiting Arroyo Grande Creek and adjacent watershed areas.

12. TRANSPORTATION/ CIRCULATION - Will the project:	Potentially Significant	Impact can & will be mitigated	Insignificant Impact	Not Applicable
<ul><li>a) Increase vehicle trips to local or area wide circulation system?</li></ul>			X	
b) Reduce existing "Levels of Service" on public roadway(s)?			X	
c) Create unsafe conditions on public roadways (e.g., limited access, design features, sight distance, slow vehicles)?		X		
d) Provide for adequate emergency access?			X	
e) Result in inadequate parking capacity?			X	
f) Result in inadequate internal traffic circulation?			X	

12. TRANSPORTATION/ CIRCULATION - Will the project:	Potentially Significant	Impact can & will be mitigated	Insignificant Impact	Not Applicable
g) Conflict with adopted policies, plans, or programs supporting alternative transportation (e.g., pedestrian access, bus turnouts, bicycle racks, etc.)?				X
h) Result in a change in air traffic patterns that may result in substantial safety risks?				X

# Setting

With the exception of the City of Arroyo Grande, the Arroyo Grande Creek corridor is located within a rural agricultural area with typically light traffic. The primary roads along the creek are Lopez Drive, Huasna Road, and Highway 1. These are primarily narrow two-lane paved roadways with narrow shoulders. These roads primarily serve agricultural uses, residential areas, and access to Lopez Lake.

# **Impact**

**Criteria for Determining Impact Significance.** The following criteria were used to determine the level of significance of traffic impacts; these criteria were developed based on State CEQA Guidelines and professional judgment. The proposed project would result in a significant impact if it would:

- Substantially increase traffic in relation to existing traffic load and capacity;
- Substantially disrupt traffic flow, or
- Create an unsafe roadway condition.

# **Discussion of Environmental Consequences**

- During construction of habitat enhancement projects, removal of the Arroyo Grande stream gage, or as part of monitoring, HCP related activities would contribute to an increase in local traffic along the creek corridor. Construction activity related to HCP projects is expected to be localized to specific locations and of short duration (typically days to several weeks). New traffic generated during the course of construction is primarily associated with trucks hauling gravel for spawning areas, plants for revegetation, equipment to construct wetland habitat, and similar activities, and construction workers driving to a work site. Removal of the stream gage would require trucks and equipment to demolish the existing structure, modify the channel after removal, and to haul debris away from the site. The number of daily vehicle trips associated with these activities would not cause a violation of any traffic standard.
- There are no transportation-related plans that apply or would limit the project.
- Roadway safety problems would be minimal. The roadways in the area have narrow shoulders, but they are adequate for automobiles and trucks. Existing traffic is generally light, except during summer weekends when traffic to and from Lopez Lake increases. Where habitat improvement projects occur near roadways standard traffic safety measures can be

applied (construction signage, flagging, limited work hours, etc.) HCP activities would not generate enough new vehicle trips to change Level of Service conditions.

- A temporary access road may be required at some sites to accommodate expected traffic, or to deliver materials and equipment to some of the habitat enhancement sites.
- The project would not have any effect on pedestrian or bicycle circulation.
- The number of individuals and vehicles at an enhancement site during construction is expected to be small and would not result in parking problems or blockage to existing access roads. Short-term changes in traffic patterns may be required at some sites depending on the specific nature of the site and the requirements for access to deliver material or equipment. The project would not create a parking demand in the area. After completion of each habitat enhancement project, vehicle traffic would return to pre-project levels with the exception of periodic site visits for monitoring and maintenance.
- The project area is not served by a transit system, and there is not sufficient demand to justify transit service to the area.

# Mitigation/Conclusion

- Mitigation Measure TR-1. All temporary access points onto public roads shall provide adequate sight distance or employ adequate signage and/or flagging personnel to mitigate traffic safety concerns.
- **Mitigation Measure TR-2.** Where construction activities occur adjacent to public roadways, the District shall develop and implement a traffic management plan that meets the applicable Caltrans standard for temporary construction on public roads.

**Responsible Party:** The District would be responsible for preparation and implementation of traffic management plans and implementation of traffic safety mitigation measures for projects implemented as part of the HCP.

**Timing:** Development of traffic management plans and placement of warning signs and devices would be required before initiating project constructions.

**Monitoring Program:** The District would be responsible for monitoring compliance with the traffic safety mitigation measures. Monitoring will primarily be performed through site-specific visual inspections and observations.

**Standards for Success:** The primary standard for success will be based on compliance with traffic management plans and state and federal standards for traffic control and traffic safety during construction projects.

#### **No-Project Alternative**

Implementation of the No-Project Alternative would avoid the potential short-term transportation effects of the HCP habitat enhancement project construction, removal of the Arroyo Grande stream gage, or HCP monitoring activities, but would not achieve the project goals and objectives.

13. WASTEWATER/WATER  QUALITY - Will the project:	Potentially Significant	Impact can & will be mitigated	Insignificant Impact	Not Applicable
a) Violate waste discharge requirements or Central Coast Basin Plan criteria for wastewater systems or natural waters?		X		
<ul> <li>b) Change the quality of surface or ground water (e.g., nitrogen- loading, day lighting, increased suspended sediment concentrations)?</li> </ul>			X	
c) Adversely affect community wastewater service provider?		X		
d) Violate any water quality standards?		X		
e) Discharge into surface waters or otherwise alter surface water quality (e.g., turbidity, temperature, dissolved oxygen, etc.)?		X		
<ul><li>f) Change the quality of groundwater (e.g., saltwater intrusion)?</li></ul>			X	

## Setting

Surface water quality monitoring was performed as part of HCP development with the primary emphasis being given to water temperature, dissolved oxygen, and electrical conductivity. Grab samples were periodically taken and analyzed for a range of chemical constituents including metals, pesticides, herbicides, and other water quality parameters. Results of these measurements showed that water quality within the creek is good and would provide suitable habitat conditions for steelhead, red-legged frogs, and other wildlife. Agricultural return flow was not identified as a significant factor affecting water quality for steelhead based on limited grab sample measurements. Operations under the proposed HCP would not be expected to adversely affect water quality within the creek. Construction activity associated with habitat enhancement projects and removal of the Arroyo Grande stream gage would result in temporary localized increases in turbidity and suspended sediments that would affect water quality and potential habitat suitability within the creek. The proposed HCP would not affect wastewater treatment above existing baseline conditions.

#### **Impact**

**Criteria for Determining Impact Significance.** The following criteria, based on State CEQA Guidelines and the Central Coast Regional Water Quality Control Board (CCRWQCB) Water Quality Control Plan (Basin Plan) were used to determine the level of significance of hydrology and water quality impacts. The project would result in a significant impact if it would:

Contaminate a public water supply;

- Cause substantial erosion or siltation;
- Substantially degrade or deplete groundwater resources; or
- Increase ambient turbidity by more than 20% in Arroyo Grande Creek, or otherwise substantially degrade surface water quality

#### **Discussion of Environmental Consequences**

- The District is required to comply with all applicable water quality regulations. The District operates Lopez Lake under a State Water Resources Control Board water right permit and must also comply with water quality standards for surface waters issued by the Regional Board in addition to meeting municipal drinking water criteria. In addition, removal of the Arroyo Grande stream gage and in channel habitat enhancement projects that would be constructed as part of the HCP require project-specific permits from several State and federal agencies that will insure compliance with water quality regulations. The following necessary permits and approvals that address water quality and/or hydrology would be obtained as part of the proposed projects:
- Section 404/Section 10 Permit from the Army Corps of Engineers and the supporting biological opinions issued under the ESA by federal fish and wildlife resource agencies;
- Section 401 Water Quality Certification (or waiver of certification) of compliance with state water quality standards from the CCRWQCB;
- Section 1601 Streambed Alteration Agreement from the CDFG; and
- State Water Resources Control Board water right permit amendment for Lopez project operations.
- The District is required to obtain all permits and approvals from state and federal resource and regulatory agencies prior to initiating construction of habitat enhancement projects or removal of the Arroyo Grande stream gage.

The following sections describe potential effects related to releases of hazardous materials, turbidity, and erosion.

Hazardous Materials Releases: Construction projects, including habitat enhancement and removal of the Arroyo Grande stream gage, may involve the use of construction equipment and an associated variety of potentially hazardous materials, such as oils, greases, fuels, and other similar materials. As with any construction project, the construction phase of the proposed projects include a risk of accidental or inadvertent discharge of hazardous materials that, if released to a surface water body in sufficient volumes, may be toxic to aquatic life. Preparation and implementation of a hazardous spill prevention and clean-up plan, as part of best management practices by the District, is being required to respond to any hazardous materials spills that could occur during construction activities.

**Turbidity and Erosion:** Project site preparation and excavation activities associated with habitat enhancement projects and removal of the Arroyo Grande stream gage would expose soils and increase erosion potential. Turbidity would increase as a direct result of construction related disturbance. The potential risk of adverse effects would be reduced or avoided by

planning habitat construction during periods of low, controlled flow within the late spring, summer, and early fall months. The projects would also include erosion control actions and revegetation as needed to minimize the risk of significant effects. The potential for significant effects would be temporary and localized to a specific project area further limiting the risk of significant adverse effects. Each project implemented under the HCP would be subject to terms and conditions imposed by the necessary State and federal permits for the projects. The District and their contractors would be subject to meeting the terms and conditions of the permits and best management practices for each of the projects implemented as part of the HCP.

- The proposed HCP would not result in direct or indirect wastewater discharges to Arroyo Grande Creek that would adversely impact human health, wildlife, or local vegetation. As a result of mitigation measures incorporated into project design and construction the project would not substantially degrade surface water quality within the creek.
- The habitat enhancement projects and removal of the Arroyo Grande stream gage would result in minor localized changes to channel hydraulics within the creek but would not contribute to an increased risk of flooding. As discussed above, localized temporary changes in turbidity and erosion may occur as a consequence of habitat enhancement project construction activity. Erosion and turbidity would be minimized by actions taken as part of best management practices by the District and their contractors and through compliance with the terms and conditions of State and federal permits issued for specific projects to be implemented as part of the HCP.
- Arroyo Grande Creek, particularly in the area downstream of Arroyo Grande is subject to flooding. The lower reach of the creek is managed as a flood conveyance channel with constructed levees to contain high flows adjacent to both banks of the creek. The habitat enhancement projects or modifications to the stream flow release schedule would not result in an increase risk of flooding. No changes are proposed as part of the HCP that would modify or alter planned flood control operations within the creek channel. The increase in stream flow releases that would occur under the HCP operating strategy would reduce storage volumes within the reservoir compared to the No-Project operations (Section 5.1 of the draft HCP) and may therefore indirectly result in an incremental reduction in flood risk in some years.

#### Mitigation/Conclusion

**Mitigation Measure WW-1.** Mitigation measures incorporated as part of the District best management practices to address hydrology and water quality concerns would include:

- Compliance with the terms and conditions of State and federal permits and authorizations for habitat enhancement projects to be implemented as part of the proposed HCP;
- The HCP includes monitoring to evaluate the performance of habitat enhancement projects that would also include observations and monitoring water quality and construction activities during specific project implementation;
- Preparation of an acceptable soil and sediment erosion control plan; and
- Preparation of a hazardous materials spill prevention and emergency response plan.

**Responsible Party:** The District would be responsible for preparation and implementation of erosion control and hazardous material spill prevention and emergency response plans and compliance with state and federal permit conditions for projects implemented as part of the HCP.

**Timing:** Completion of the erosion and hazardous material response plans and obtaining all required state and federal permits and authorizations would be required before initiating project constructions.

**Monitoring Program:** The District would be responsible for monitoring compliance with the response plans and terms and conditions of state and federal permits. Monitoring will primarily be performed through site-specific visual inspections and observations. Individual permits may outline additional specific monitoring required for specific projects.

**Standards for Success:** The primary standard for success will be based on compliance with the actions and requirements outlined in the individual response plans and the terms and conditions of state and federal permits issued for each of the projects implemented under the HCP.

## **No-Project Alternative**

Implementation of the No-Project Alternative would avoid the short-term temporary increases in turbidity and suspended sediment loads within Arroyo Grande Creek and the risks associated with release of hazardous materials during construction activities and other hydrology and water quality effects associated with the project, but would not achieve the project goals and objectives.

14. WATER - Will the project:	Potentially Significant	Impact can & will be mitigated	Insignificant Impact	Not Applicable
a) Change the quality of groundwater (e.g., saltwater intrusion, nitrogen-loading, etc.)?			X	
b) Change the quantity or movement of available surface or ground water?			X	
c) Adversely affect community water service provider?			X	

#### Setting

Hydrologic characteristics of Arroyo Grande Creek are characterized by high variability in stream flows and runoff to the reservoir within and among years. Operation of Lopez Lake and managed releases to Arroyo Grande Creek have altered hydrologic patterns within the creek generally resulting in a reduction in stream flow during the winter and early spring periods of precipitation and stormwater runoff and an increase in stream flows during the dry summer months. Stream flow within the creek is managed to meet both municipal demand and provide for groundwater recharge to support local agriculture. Modifications to stream flow outlined in the draft HCP would add protection and

enhancement of habitat for steelhead and red-legged frog as management objectives. The lower reach of the creek is managed for flood control.

#### Impact

**Criteria for Determining Impact Significance.** The following criteria, based on State CEQA Guidelines, the Central Coast Regional Water Quality Control Board (CCRWQCB) Water Quality Control Plan (Basin Plan), and professional judgment, were used to determine the level of significance of hydrology and water quality impacts. The project would result in a significant impact if it would:

- Substantially degrade the water supply;
- Contaminate a public water supply;
- Substantially degrade or deplete groundwater resources; or
- Substantially interfere with groundwater recharge.

## **Discussion of Environmental Consequences**

- The HCP would not result in an increase in water supply demand or water supply availability in the area for agricultural or municipal use. The HCP would result in an increase in water demand from Lopez Lake to meet instream flow requirements included in the HCP. Modeling results of water supply and reservoir operations have shown that the existing water supply contract commitments can be met under the HCP although the actual future water supplies and reservoir operations will vary depending on hydrological conditions within the watershed that cannot be predicted.
- The District is required to comply with all applicable hydrology and water quality regulations. The District operates Lopez Lake under a State Water Resources Control Board water right permit and must also comply with water quality standards for surface waters issued by the Regional Board in addition to meeting municipal drinking water criteria.
- The proposed modifications to the stream flow releases from Lopez Lake would not degrade
  the quality or availability of groundwater within the area. The modifications to the stream flows
  may contribute to enhanced groundwater recharge. The stream flow modifications would not
  contribute to increased risk of subsidence or water-related hazards downstream of the dam
- Arroyo Grande Creek, particularly in the area downstream of Arroyo Grande is subject to flooding. The lower reach of the creek in managed as a flood conveyance channel with constructed levees to contain high flows adjacent to both banks of the creek. The habitat enhancement projects or modifications to the stream flow release schedule would not result in an increase risk of flooding. No changes are proposed as part of the HCP that would modify or alter planned flood control operations within the creek channel. The increase in stream flow releases that would occur under the HCP operating strategy would reduce storage volumes within the reservoir compared to the No-Project operations (Section 5.1 of the draft HCP) and may therefore indirectly result in an incremental reduction in flood risk in some years.

#### Mitigation/Conclusion

No mitigation measures are necessary.

## **No-Project Alternative**

Implementation of the No-Project Alternative would avoid the reductions in Lopez Lake storage and contribute to greater reservoir carryover when compared to projected operations under the HCP. The No-Project Alternative would increase water supplies available for municipal and/or agricultural use but would not meet the goals and objectives of the project.

15.	LAND USE -	Will the project:	Inconsistent	Potentially Inconsistent	Consistent	Not Applicable
a)	general plan [co element and ord coastal plan, spe	/regulation (e.g., ounty land use linance], local ecific plan, Clean dopted to avoid or				X
b)	Be potentially in any habitat or coconservation pla	ommunity				X
c)	Be potentially in adopted agency plans or policies over the project	environmental swith jurisdiction				X
d)	Be potentially in surrounding lan					X

#### Setting

With the exception of the City of Arroyo Grande, land use in the project area is predominantly agriculture or undeveloped and is within the jurisdiction of land use plans adopted by San Luis Obispo County. Row crops, orchards, and vineyards dominate the agricultural landscape. Arroyo Grande Creek passes through the City of Arroyo Grande. Rural residential homes are located adjacent to the creek corridor. The lowest reaches of the creek pass through a leveed flood control channel and sand dune area before entering the Pacific Ocean. The ocean beach in the area is managed as a recreational area.

## **Impact**

**Criteria for Determining Impact Significance.** Land use impacts were considered significant if the proposed project would conflict or be inconsistent with San Luis Obispo County General plan or other local policies.

## **Discussion of Environmental Consequences**

• Implementation of the HCP actions would not conflict with adopted San Luis Obispo County land-use plans or policies or local ordinances.

- Implementation of the proposed HCP project would not conflict with open space, low-income housing, or other land use goals that are applicable to the project area.
- Implementation of the proposed HCP project would potentially conflict with recreational uses within Lopez Lake. Implementation of the stream flow schedule as outlined in the HCP would contribute to greater reservoir storage and elevation fluctuations when compared to current conditions. The reservoir is used for recreational boating and fishing that would potentially be affected by the greater fluctuations in lake level (See 11 above).
- The project would not require cancellation of Williamson Act Agricultural contracts or adversely affect local agricultural production in the area.
- The proposed HCP project would not create a nuisance to existing or planned land uses. The actions implemented as part of the HCP are designed to enhance environmental conditions along the stream corridor.

## Mitigation/Conclusion

Please refer to previous referenced sections for mitigation measures.

## **No-Project Alternative.**

Implementation of the No-Project Alternative would avoid potential impacts to Lopez Lake levels and associated impacts to recreational use during periods of low reservoir inflow and storage. The No-Project Alternative would not, however, achieve the project goals and objectives of habitat enhancement and protection for either steelhead or red-legged frogs as identified within the HCP.

16. MANDATORY FINDINGS OF SIGNIFICANCE - Will the project:	Potentially Significant	Impact can & will be mitigated	Insignificant Impact	Not Applicable
a) Have the potential to degrade the quality of the environment, substantially reduce the habitat of a fish or wildlife species, cause a fish or wildlife population to drop below self-sustaining levels, threaten to eliminate a plant or animal community, reduce the number or restrict the range of a rare or endangered plant or animal or eliminate important examples of the major periods of California history or prehistory?			X	

16. MANDATORY FINDINGS OF SIGNIFICANCE - Will the project:	Potentially Significant	Impact can & will be mitigated	Insignificant Impact	Not Applicable
b) Have impacts that are individually limited, but cumulatively considerable? ("Cumulatively considerable" means that the incremental effects of a project are considerable when viewed in connection with the effects of past projects, the effects of other current projects, and the effects of probable future projects)			X	
c) Have environmental effects which will cause substantial adverse effects on human beings, either directly or indirectly?			X	

#### **Discussion of Environmental Consequences**

- The purpose of the proposed project is to benefit steelhead and red-legged frog populations inhabiting Arroyo Grande Creek through construction of habitat projects designed to increase habitat quality and availability for the protected species, improve steelhead migration and passage through removal of the existing Arroyo Grande stream gage, and improve instream flow conditions to meet the requirements of the various life stages of steelhead and red-legged frogs inhabiting the creek. The project would have some short-term temporary impacts associated with site preparation and construction of habitat enhancement projects and removal of the existing stream gage that will result in short-term localized increases in turbidity and suspended sediment concentrations within the creek. The long-term benefits to steelhead and red-legged frog populations through enhanced habitat conditions would fully mitigate and compensate for any short-term construction-related impacts. Construction of habitat projects and modified reservoir operation and instream flow releases to the creek would not result in direct impacts or loss of habitat that cannot be mitigated to less than significant levels, and would not result in populations of fish or wildlife being reduced below self-sustaining levels. The project would not reduce the number or restrict the range of threatened or endangered species, or species of special concern. No significant impacts were identified for cultural or historic resources.
- The proposed project would have long-term benefits to steelhead and red-legged frog populations inhabiting Arroyo Grande Creek. The project is intended to improve habitat conditions for listed species but would also benefit a variety of other fish and wildlife species inhabiting the creek and adjacent areas. The project would result in short-term construction-related localized impacts on water quality. The proposed project would improve conditions within Arroyo Grande Creek for fishery and wildlife populations above the No-Project Alternative baseline.
- The proposed project would result in short-term (days to several weeks) localized increases in turbidity within the creek during installation of habitat enhancement projects and removal of the Arroyo Grande stream gage. As part of the proposed project, the District and their

contractors will be required to meet best management practices for construction and maintained including erosion control, dust suppression, hazardous material spill prevention and emergency response, and vegetation control methods, which will be in effect throughout the period of the HCP. Specific habitat projects proposed for implementation as part of the HCP will undergo critical review by the District and resource agencies participating on the HCP Technical Committee and will be subject to state and federal permitting and approvals prior to implementation. The HCP habitat projects will be designed to minimize and avoid adverse impacts on fish, vegetation and wildlife habitats.

• The project will not cause substantial adverse effects on human beings. The primary reach of the creek where habitat enhancement projects may be sited is a rural area, having low human population densities. Removal of the Arroyo Grande stream gage and other potential habitat projects would occur within the urban areas of the City of Arroyo Grande and would require actions such as limiting construction activity to daylight hours during weekdays, to avoid and minimize potential adverse impacts. Based on project design and mitigation actions impacts of the proposed project on air quality, noise, exposure to hazardous materials, and other human health and safety risks are considered to be less than significant.

#### **Conclusions**

The proposed project will have a beneficial impact on steelhead and red-legged frog populations inhabiting Arroyo Grande Creek through improvements in the quality and availability of habitat and improved instream flow conditions meeting the various life stages of the protected species inhabiting the system. Potential impacts of the proposed project are considered less-than-significant. Many of the potential impacts are typical of construction-related habitat enhancement projects and changes in reservoir operations to improve instream habitat conditions for fish and wildlife. The project includes specific actions designed to avoid adverse environmental impacts, such as the inclusion of a dustsuppression plan, hazardous material control and spill prevention plan, monitoring, and erosion control plan. Proposed projects considered for implementation as part of the HCP would be critically reviewed by the District and resource agencies participating in the HCP Technical Committee and would be subject to state and federal permitting and approvals to ensure that individual projects are consistent with the goals and objectives of the HCP and that no significant adverse impacts result. These and other environmental mitigation requirements included in the Districts best management practices will be integrated into project designs, permits, and bid specifications for contractors. State and federal resource and regulatory agencies, the District and their contractors will be responsible for insuring that mitigation actions during project construction are implemented. Overall, the proposed project will result in a substantial net environmental benefit to steelhead and red-legged frogs in addition to other fish and wildlife populations inhabiting Arroyo Grande Creek and adjacent areas, with no or less-than-significant impacts to other resources.

For further information on CEQA or the county's environmental review process, please visit the County's web site at "www.sloplanning.org" under "Environmental Review", or the California Environmental Resources Evaluation System at "http://ceres.ca.gov/topic/env\_law/ceqa/guidelines/" for information about the California Environmental Quality Act.

# **Exhibit A - Initial Study References and Agency Contacts**

The County Planning or Environmental Division has contacted various agencies for their comments on the proposed project. With respect to the subject application, the following have been contacted (marked with an "X") and when a response was made, it is either attached or in the application file:

Contacted	Agency	Response
X	County Public Works Department	None
<u></u>	County Environmental Health Division	In File *
<u>X</u>	County Agricultural Commissioner's Office	Attached
	County Airport Manager	Not Applicable
	Airport Land Use Commission	Not Applicable
	Air Pollution Control District	Not Applicable
	County Sheriff's Department	Not Applicable
	Regional Water Quality Control Board	Not Applicable
	CA Coastal Commission	Not Applicable
	CA Department of Fish and Game	Not Applicable
	CA Department of Forestry	Not Applicable
	CA Department of Transportation	Not Applicable
	Community Service District	
	Other	
* "No comr	ment" or "No concerns"-type responses are usua	ally not attached
	ng checked ("✔") reference materials have bee project and are hereby incorporated by reference	

	ollowing checked ( ) reference materials have t		
	osed project and are hereby incorporated by refere		
infori	mation is available at the County Planning and Bui	ilding De	partment.
/	Project File for the Subject Application		Area Plan and Update EIR
	nty documents		Circulation Study
<del></del>	Airport Land Use Plans	Othe	er documents
~	Annual Resource Summary Report	<u></u>	Archaeological Resources Map
<u> </u>	Building and Construction Ordinance	<u></u>	Area of Critical Concerns Map
	Coastal Policies	<u></u>	Areas of Special Biological
<u>/</u>	Framework for Planning (Coastal & Inland)	<u>-</u>	Importance Map
~	General Plan (Inland & Coastal), including all	/	California Natural Species Diversity
	maps & elements; more pertinent elements	<u>•</u>	Database
	considered include:	~	Clean Air Plan
	✓ Agriculture & Open Space Element		Fire Hazard Severity Map
	Energy Element		Flood Hazard Maps
	Environment Plan (Conservation,		Natural Resources Conservation
	Historic and Esthetic Elements)	_	Service Soil Survey for San Luis
	,		Obispo County
	<ul><li>✓ Housing Element</li><li>✓ Noise Element</li></ul>	1	Regional Transportation Plan
	Parks & Recreation Element	<u></u>	Uniform Fire Code
		4	
		<u>v</u>	Water Quality Control Plan (Central
	Land Use Ordinance		Coast Basin – Region 3)
	Real Property Division Ordinance		
	Solid Waste Management Plan		

# **Exhibit B - Mitigation Summary Table**

#### Air Quality

**Mitigation Measure AQ-1**. The District and their contractors would construct habitat enhancement projects using best management practices, including dust suppression and emergency response plans in the event of a chemical spill to avoid and minimize adverse impacts on air quality. The best management practices will be implemented and in effect throughout the period of the HCP.

## Biological Resources

Mitigation Measure BR-1. As part of the planning and permitting for habitat projects to be implemented under the HCP, site selection would include an assessment of potential impacts to sensitive vegetation, wildlife, and fishery resources and their habitat in the proposed area. A qualified biologist would survey the immediate area for a proposed habitat project to determine potential impacts and appropriate mitigation. Results of the surveys would be included as part of the project design and permit applications to State and federal resource and regulatory agencies. In the event that these planning level surveys identify adverse impacts that cannot be avoided or mitigated to acceptable levels, the proposed project would not be approved by the HCP Technical Committee for any further consideration.

## Cultural Resources

**Mitigation Measure CR-1.** In the unlikely occurrence that cultural resources, paleontological resources, or human remains are encountered after an HCP habitat enhancement project has begun construction, the procedures in 36 CFR 800.11 will be followed. The District or contractor will cease work at that location and immediately notify a qualified archeologist. The archeologist will assess the nature and value of the site and will recommend to the State Historic Preservation Officer (SHPO) a course of action. Appropriate mitigation, as determined through negotiations with SHPO, will be completed for any significant sites.

**Mitigation Measure CR-2.** The construction and long-term use of the lake itself constitutes a significant adverse impact on site CA-SLO-373. Because the impacts to the site are already adverse, any additional exposure of the site to erosion or artifact collectors would also be significant. The following mitigation measures have been prepared as options to offset the additional impacts implementation of the release schedule would create.

- i. <u>Data Recovery.</u> It is likely that the site will eventually erode over the next several decades and much of the site's data will be lost. This erosion would occur even without the influences of the proposed project but would likely be minimally hastened with the increase in lake level fluctuations. Data recovery could satisfy the requirements of CEQA to mitigate the project's impacts to archaeology. Data recovery would likely include systematic survey and fine scale mapping of the site, excavation of a specified percentage of the total site (possibly 10%), artifact evaluation, and reporting. This data recovery in combination with potential mitigation measure #4, below, would mitigate impacts to the site to a level of insignificance.
- ii. <u>Monitoring by Parks Department Personnel.</u> An environmental training program would be prepared for selected park rangers. This training would

focus on preparing park rangers to monitor the archaeological site and prepare them for encountering members of the public who disturb or collect from the site. The park rangers are consistently and frequently in contact with the public at Lopez Lake and can easily access the site to ensure it is not being impacted by collectors. However, through unintentional word-of-mouth to the uninformed public, artifact collectors and the general public could become aware of the site and expose it to further damage. This measure would not protect the site from further erosion.

- **Permanent Erosion Control at Burial Elevations.** Rock riprap or some other type of permanent erosion control would be placed along the 510-520 elevation. This is the elevation range where human burials had been discovered in the late 1970's. This mitigation measure would have limited utility as it is unknown whether this elevation is the only place burials exist on site. It is likely that other portions of the site contain significant data.
- iv. Annual Site Monitoring by Archaeologist and Chumash Representatives. The site could be monitored and evaluated on an annual basis by an archaeologist who would coordinate with interested Chumash representatives. Any human remains or ceremonial items that become uncovered as a result of erosion would be reburied with the approval of the Native Americans. The monitoring archaeologist would document erosion occurring at the site and recommend additional mitigation if it becomes necessary.
- v. Complete Permanent Erosion Control. Complete erosion control at this site would likely entail placing riprap or another hardscape feature such as concrete blocks. Vegetative erosion control has been determined to be infeasible due to the high degree of water level fluctuation at the site (planted areas would be inundated on a regular basis). While protecting the site with riprap would likely stop erosion at the site, it would also be visually obtrusive and technically difficult. Virtually the entire peninsula would have to be protected which would include nearly 3,000 square meters of rock.
- Geology and Soils Mitigation Measure GS-1. The District and its contractors will be required to construct habitat enhancement projects and remove the Arroyo Grande stream gage using established best management practices including a soil and sediment erosion control plan during the period of site preparation and construction. In addition, to the extent possible habitat enhancement project construction and removal of the Arroyo Grande stream gage will occur during the low-flow summer months.
- Recreation Mitigation Measure R-1. Mitigation for Lopez Lake level fluctuations may be required depending on future hydrologic conditions within the watershed. Increased lake level fluctuations resulting from stream flow releases to support steelhead have the potential to adversely affect operation of the boat docks and result in reduced recreational use. Under these conditions modifications to the docks may be required to mitigate for adverse impacts of the proposed project. Because of the uncertainty regarding future hydrologic conditions, the potential for adverse impacts and identification of specific mitigation measures cannot be determined. As part of the HCP a Conservation Account would be established by the District to fund habitat enhancement actions. Mitigation for impacts to recreational facilities within the reservoir, if they were to occur, would be designed and implemented by the District using funds from the HCP Conservation Account.R-1

#### Wastewater

**Mitigation Measure WW-1.** Mitigation measures incorporated as part of the District best management practices to address hydrology and water quality concerns would include:

- Compliance with the terms and conditions of State and federal permits and authorizations for habitat enhancement projects to be implemented as part of the proposed HCP;
- The HCP includes monitoring to evaluate the performance of habitat enhancement projects that would also include observations and monitoring water quality and construction activities during specific project implementation;
- Preparation of an acceptable soil and sediment erosion control plan; and
- Preparation of a hazardous materials spill prevention and emergency response plan.