FEMA Mapping Updates in Salinas River Watershed

San Miguel Advisory Council October 26, 2022



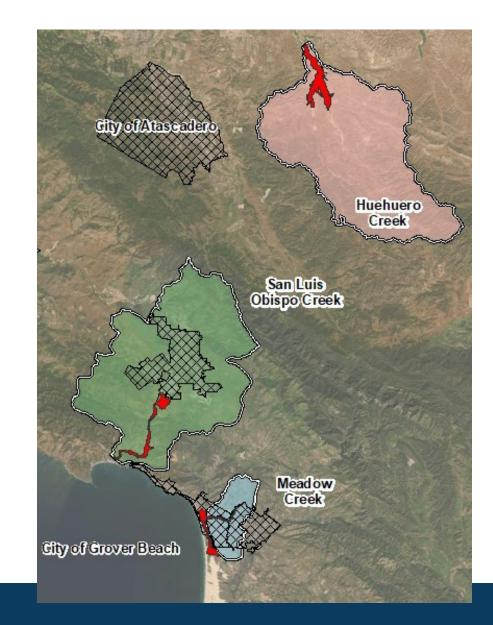
Outline of Presentation

- Background of Project
 - Timeline
- Effects in San Miguel
- County Involvement
- Effects on Property Owners
 - Vacant and Developed Properties
 - Insurance Requirements
- Next Steps & Resources



Background on Project

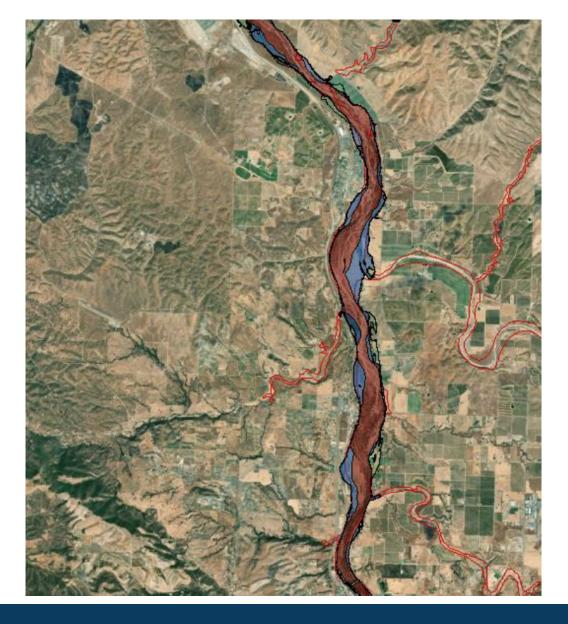
- FEMA-initiated project
- Systematic removal of "Zone A"
- Began in 2018
- Process included:
 - New models
 - Aerial & ground surveys
 - Engineering drawings
 - And more





Background on Project

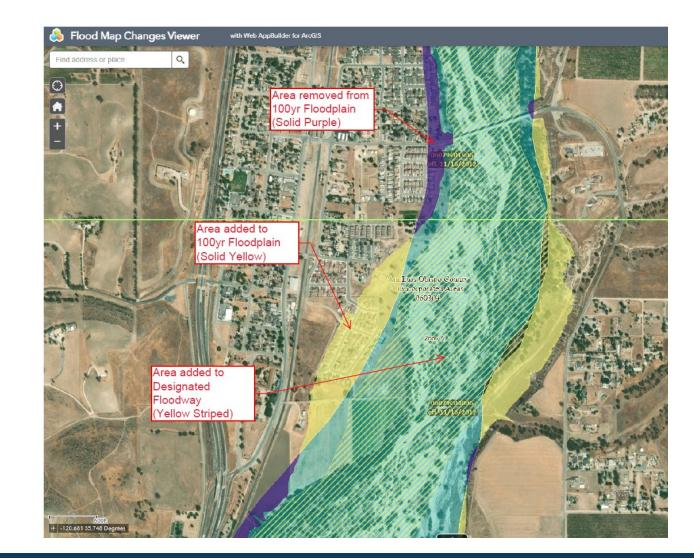
- Salinas River Study area:
 - Starts at northern Paso Robles Limit
 - Extends to County line
 - And into Monterey County
 - Includes Camp Roberts area





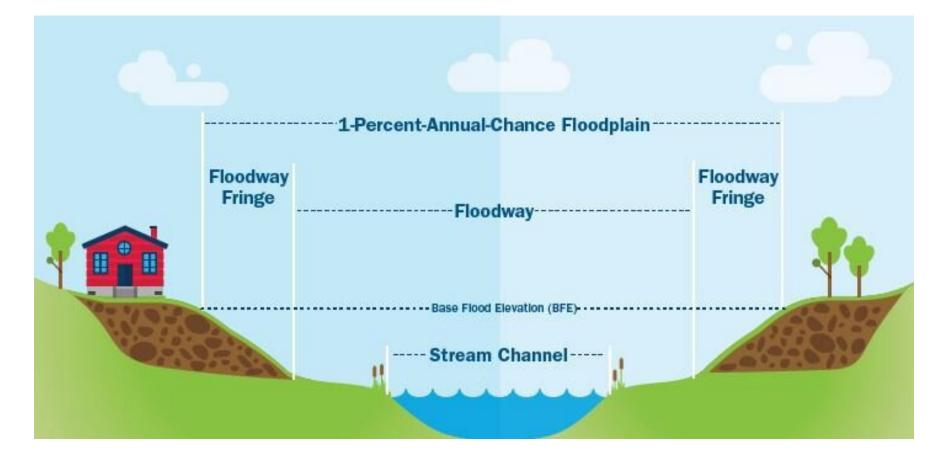
Effects in San Miguel Area

- Properties removed from 100-yr flood zone: 226
- Properties added to 100-yr flood zone: 81
- Properties added to new "Regulatory Floodway": 233

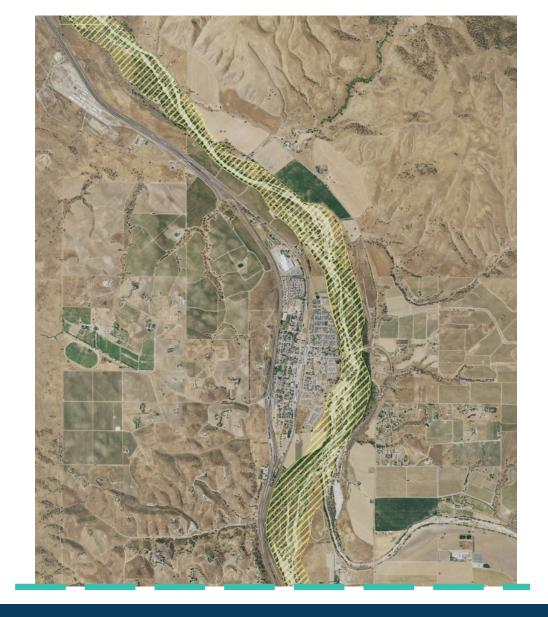


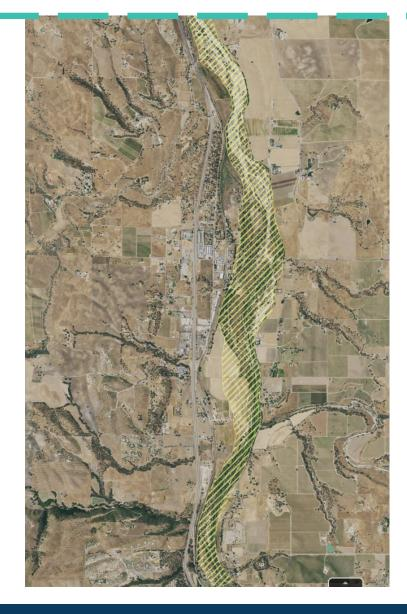


Regulatory Floodway











County Involvement

- Provided local data & reports
 - Localized rainfall and stream data
 - Bridge & culvert locations
- Process and Model review
- Unaffiliated with other local, federal and State efforts

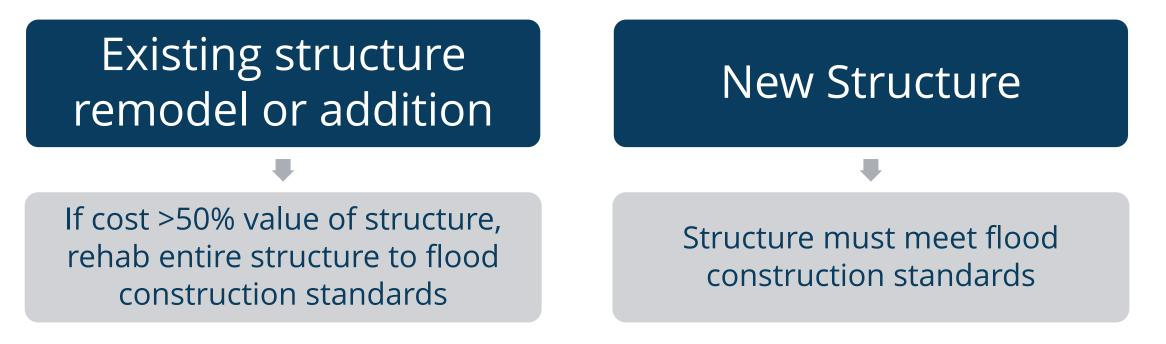


What Does This Mean for Property Owners?

- 1. County Development Requirements
- 2. Federal Insurance Requirement



Development Requirements (Outside Floodway)*



*Greater restrictions apply for development within the floodway, contact the Public Works Department for more information



County Flood Construction Standards (In Brief)

	Residential Structure	Non-Residential Structure
Structure Elevation	Bottom floor constructed 1 ft above BFE	Bottom floor constructed: 1 ft above BFE <u>Or</u> 2 ft above adjacent natural grade <i>with</i> <i>structural floodproofing</i>
Structure Floodproofing	Not allowed	Floodproofed (flood gates, walls, etc.) to 1 ft above BFE
Utilities	Constructed or floodproofed to 1 ft above BFE	
Septic Systems	Tanks must be specially floodproofed or located above BFE (aboveground tank)	



Insurance Requirements

- All federally-backed mortgages for properties in mapped flood zone must carry flood insurance
- Insurance required by federal law with new, increased, extended, refinanced, etc. loans. Lenders may have different requirements
- Elevation Certificate (prepared by surveyor)
 - Not required for insurance, but may result in lower insurance rates
 - Required for LOMA (removes structure from flood zone)



Next Steps

- Appeal period
 Ends Dec. 14, 2022
- Final maps released
 Via official letter
- Effective 6-months later

Projected Project Timeline Towards Map Adoption





Stay Connected and Informed

- Map Products: <u>https://www.fema.gov/flood-maps/products-</u> <u>tools/products#preliminary</u>
- Interactive GIS Map: <u>https://fema.maps.arcgis.com/apps/webappviewer/index.html?i</u> <u>d=e7a7dc3ebd7f4ad39bb8e485bb64ce44</u>
- General Info (insurance, flood hazards, etc.): <u>https://www.floodsmart.gov/</u>
- FAQ <u>https://agents.floodsmart.gov/sites/default/files/fema-answers-to-questions-about-the-NFIP.pdf</u>



Thank you!

Brendan Clark, PE County of SLO, Public Works 805-788-2316, <u>bclark@co.slo.ca.us</u>

Troy Barnhart County of SLO, Public Works 805-781-4245, <u>tbarnhart@co.slo.ca.us</u>

